

> UNITED STATES DEPARTMENT OF THE INTERIOR NATIONAL PARK SERVICE


## NATIONAL REGISTER OF HISTORIC PLACES PROPERTY PHOTOGRAPH FORM

FOR NPS USE ONLY RECEIVED MAR 2 5 1975 DATE ENTERED MAY 9 0 1976

### SEE INSTRUCTIONS IN HOW TO COMPLETE NATIONAL REGISTER FORMS TYPE ALL ENTRIES -- IENCLOSE WITH PHOTOGRAPH

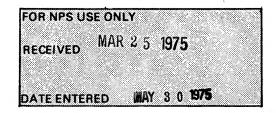
NAME			
HISTORIC Freeman's Covered Bridge		·	
AND/OR COMMON Oregon Creek Covered Brid	ge		1
LOCATION			
CITY, TOWN North San Juan		COUNTY Yuba	STATE California
<b>PHOTO REFERENCE</b>			
PHOTO CREDIT U. S. Forest Service NEGATIVE FILED AT	1.	date of photo May 16, 1974	
Tahoe National Forest Hea	dquarters, Nevada City	, CA. 95959	
IDENTIFICATION			
bescribe view, direction, etc. if distric Looking east through brid Howe truss.			РНОТО NO. / / 6
		IN'	T:2983⇔75

# **PROPERTY OF THE NATIONAL REGISTER**



> UNITED STATES DEPARTMENT OF THE INTERIOR NATIONAL PARK SERVICE

# NATIONAL REGISTER OF HISTORIC PLACES PROPERTY PHOTOGRAPH FORM



#### SEE INSTRUCTIONS IN HOW TO COMPLETE NATIONAL REGISTER FORMS TYPE ALL ENTRIES -- IENCLOSE WITH PHOTOGRAPH

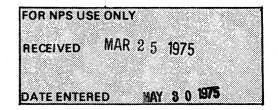
1	NAME			
	HISTORIC		9	
	Freeman's Covered Bridge			
	AND/OR COMMON			
	Oregon Creek Covered Bridge			
2	LOCATION			
	CITY, TOWN	_X_VICINITY OF	COUNTY	STATE
	North San Juan		Yuba	California
3	PHOTO REFERENCE			
	PHOTO CREDIT		DATE OF PHOTO	
	U. S. Forest Service		November, 1974	
	NEGATIVE FILED AT		05050	
	Tahoe National Forest Headqu	arters, Nevada City,	CA. 95959	
4	IDENTIFICATION			
	DESCRIBE VIEW, DIRECTION, ETC. IF DISTRICT, GIV	VE BUILDING NAME & STREET		PHOTO NO. 2 9 6
	Looking northeast toward Ore	gon Creek Covered		(
	Bridge across Oregon Creek.			
		· ·	INT:	2983-75

# **PROPERTY OF THE NATIONAL REGISTER**



#### UNITED STATES DEPARTMENT OF THE INTERIOR NATIONAL PARK SERVICE

## NATIONAL REGISTER OF HISTORIC PLACES PROPERTY PHOTOGRAPH FORM



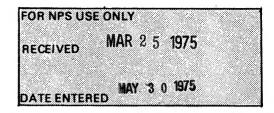
#### SEE INSTRUCTIONS IN HOW TO COMPLETE NATIONAL REGISTER FORMS TYPE ALL ENTRIES -- IENCLOSE WITH PHOTOGRAPH

HISTORIC Freeman's Covered Bridge			
AND/OR COMMON Oregon Creek Covered Bri		· · · · · · · · · · · · · · · · · · ·	
LOCATION			
CITY, TOWN	X_VICINITY OF	COUNTY	STATE
North San Juan		Yuba	California
PHOTO REFERENCE			
PHOTO CREDIT		DATE OF PHOTO	
U. S. Forest Service		May 16, 1974	
NEGATIVE FILED AT			
Tahoe National Forest He	adquarters, Nevada C:	Lty, CA. 95959	· · · · · · · · · · · · · · · · · · ·
IDENTIFICATION			
DESCRIBE VIEW, DIRECTION, ETC. IF DISTRICT, GIVE BUILDING NAME & STREET Looking up Oregon Creek (north) toward bridge			рното NO. 30 6
	maphene i a company de la la		



#### UNITED STATES DEPARTMENT OF THE INTERIOR NATIONAL PARK SERVICE

# NATIONAL REGISTER OF HISTORIC PLACES PROPERTY PHOTOGRAPH FORM



### SEE INSTRUCTIONS IN HOW TO COMPLETE NATIONAL REGISTER FORMS TYPE ALL ENTRIES -- ENCLOSE WITH PHOTOGRAPH

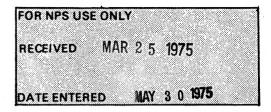
1 NAME			
HISTORIC Freeman's Covered Bridge			
AND/OR COMMON Oregon Creek Covered Bri	dge		
2 LOCATION			
city.town . North San Juan		COUNTY Yuba	STATE California
<b>3 PHOTO REFERENCE</b>			
PHOTO CREDIT U. S. Forest Service NEGATIVE FILED AT		DATE OF PHOTO November,	1974
Tahoe National Forest He	adquarters, Nevada Ci	ty, CA. 95959	
<b>4</b> IDENTIFICATION			
DESCRIBE VIEW, DIRECTION, ETC. IF DISTR West portal of Oregon Cr showing curved portal.			РНОТО NO. 40(6



#### UNITED STATES DEPARTMENT OF THE INTERIOR NATIONAL PARK SERVICE

# NATIONAL REGISTER OF HISTORIC PLACES PROPERTY PHOTOGRAPH FORM

HIIGHDAN MAN



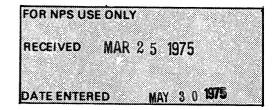
## SEE INSTRUCTIONS IN HOW TO COLAPLETE NATIONAL REGISTER FORMS TYPE ALL ENTRIES -- ENCLOSE WITH PHOTOGRAPH

				And an
1	NAME			
	HISTORIC Freeman's Covered Bridge			
	AND/OR COMMON	<u>, , , , , , , , , , , , , , , , , , , </u>		······································
	Oregon Creek Covered Bridge			
2	LOCATION			
	CITY, TOWN	_X_VICINITY OF	COUNTY	STATE
	North San Juan		Yuba	California
3	PHOTO REFERENCE			
	PHOTO CREDIT U. S. Forest Service		DATE OF PHOTO November, 1974	
	NEGATIVE FILED AT			
	Tahoe National Forest Headqu	uarters, Nevada (	City, CA. 95959	
4	IDENTIFICATION			
	bescribe view, Direction, etc. IF DISTRICT, G Looking eastward showing br	PHOTO NO. Sof		



#### UNITED STATES DEPARTMENT OF THE INTERIOR NATIONAL PARK SERVICE

## NATIONAL REGISTER OF HISTORIC PLACES **PROPERTY PHOTOGRAPH FORM**



## SEE INSTRUCTIONS IN HOW TO COMPLETE NATIONAL REGISTER FORMS TYPE ALL ENTRIES -- ENCLOSE WITH PHOTOGRAPH

1	NAME					
	HISTORIC				·	
	Freeman's Covered Bridge					
	Oregon Creek Covered Bridge					
2	LOCATION					-
	CITY, TOWN North San Juan		COUNTY Yuba		STATE C <b>alifornia</b>	
3	PHOTO REFERENCE					-
	PHOTO CREDIT		DATE OF PI	юто		
	U. S. Forest Service		May 16,	1974		
	Tahoe National Forest Headqu	arters, Nevada City,	CA. 95959			
4	IDENTIFICATION					-
	DESCRIBE VIEW, DIRECTION, ETC. IF DISTRICT, GI	VE BUILDING NAME & STREET			PHOTO NO. 6db	

Looking northwest toward the east portal of the bridge.

0010