

864 /

Saxtons River Village Historic District
Saxtons River, Vermont
Credit: Saxtons River Historical
Society
Date: c.1895
Negative Filed at Vermont Division for
Historic Preservation
Description: Overview of village with
Upper Main Street on left, Pleasant
Street on right; view looking
Photograph 1




Saxtons River Village Historic District
Saxtons River, Vermont
Credit: Hugh H. Henry
Date: June, 1986
Negative Filed at Vermont Division for
Historic Preservation
Description: Main Street-scape with
Baptist Church (#97) on left,
Farnsworth House (#52) on right;
view looking West
Photograph 2

86-11-11



Saxtons River Village Historic District
Saxtons River, Vermont
Credit: David Tansey
Date: May, 1988
Negative Filed at Vermont Division for
Historic Preservation
Description: Streetscape of Main
Street with Baptist Church (#97) on
left, Farnsworth House (#52) right;
view looking West
Photograph 3

55-12-45




88-7-45

Saxtons River Village Historic District
Saxtons River, Vermont
Credit: David Tansey
Date: May, 1988
Negative Filed at Vermont Division for
Historic Preservation
Description: Streetscape of Main
Street with Baptist Church (#97) on
left, Osgood House (#53) on right;
view looking West
Photograph 4



SE A. 45

Saxtons River Village Historic District
Saxtons River, Vermont
Credit: David Tansey
Date: May, 1988
Negative Filed at Vermont Division for
Historic Preservation
Description: Streetscape of Main
Street with Warren House (#36) on
left, Fuller Hardware Store (#99) on
right; view looking East
Photograph 5




Saxtons River Village Historic District
Saxtons River, Vermont
Credit: David Tansey
Date: May, 1988
Negative Filed at Vermont Division for
Historic Preservation
Description: Streetscape of Academy
Avenue with Davis-Hitchcock House
(#46) on left, Spaulding House (#41)
on far right; view looking South
Photograph 6

88-11-45



Saxtons River Village Historic District
Saxtons River, Vermont
Credit: David Tansey
Date: May, 1988
Negative Filed at Vermont Division for
Historic Preservation
Description: Streetscape of Pleasant
Street with Horan House (#54) on
left, Piddock House (#81) on right;
view looking North
Photograph 7

88 1495




56498

Saxtons River Village Historic District Saxtons River, Vermont Credit: Hugh H. Henry Date: June, 1986 Negative Filed at Vermont Division for Historic Preservation Description: Congregational Church (#1); South, East elevation; view Iooking Northwest Photograph 8

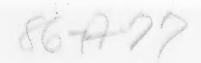


Saxtons River Village Historic District
Saxtons River, Vermont
Credit: Hugh H. Henry
Date: June, 1986
Negative Filed at Vermont Division for
Historic Preservation
Description: Saxtons River Village
Building (#2); North, West
elevation; view looking Southeast
Photograph 9

86-A17



Saxtons River Village Historic District
Saxtons River, Vermont
Credit: Hugh H. Henry
Date: June, 1986
Negative Filed at Vermont Division for
Historic Preservation
Description: Henry Davis House (#3);
East, North elevation; view looking
Southwest
Photograph 10





86-978

Saxtons River Village Historic District

Saxtons River, Vermont Credit: Hugh H. Henry

Date: June, 1986

Negative Filed at Vermont Division for

Historic Preservation

Description: Nathaniel Niles House (#4); North elevation; view looking

Southeast

Photograph 11



86 mf 77

Saxtons River Village Historic District
Saxtons River, Vermont
Credit: Hugh H. Henry
Date: June, 1986
Negative Filed at Vermont Division for
Historic Preservation
Description: Lawrence Moore House/Barn
(#5/#5A); East, North elevation;
view looking West
Photograph 12



86-7-76

Saxtons River Village Historic District
Saxtons River, Vermont
Credit: Hugh H. Henry
Date: June, 1986
Negative Filed at Vermont Division for
Historic Preservation
Description: Olin Clayton House (#6);
East, North elevation; view looking
West
Photograph 13



Saxtons River Village Historic District
Saxtons River, Vermont
Credit: Hugh H. Henry
Date: June, 1986
Negative Filed at Vermont Division for
Historic Preservation
Description: Laaden Moyer House (#7);
East, North elevation; view looking
West
Photograph 14

86 776



86-72

Saxtons River Village Historic District

Saxtons River, Vermont Credit: Hugh H. Henry

Date: May, 1986

Negative Filed at Vermont Division for

Historic Preservation

Description: "Maple Grove" (#8); South East elevation; view looking North

Photograph 15



86-4-75

Saxtons River Village Historic District
Saxtons River, Vermont
Credit: Hugh H. Henry
Date: May, 1986
Negative Filed at Vermont Division for
Historic Preservation
Description: "Maple Grove" (#8); West
elevation; view looking Southeast
Photograph 16



8645

Saxtons River Village Historic District
Saxtons River, Vermont
Credit: Hugh H. Henry
Date: May, 1986
Negative Filed at Vermont Division for
Historic Preservation
Description: "Maple Grove" outbuildings: Shed (#8C), Garage (#8D),
Carriage Barn (#8A), Shed (#8B);
South elevation; view looking
Northeast
Photograph 17



86-74

Saxtons River Village Historic District
Saxtons River, Vermont
Credit: Hugh H. Henry
Date: May, 1986
Negative Filed at Vermont Division for
Historic Preservation
Description: Starks Edson House (#9);
West, South elevation; view looking
Northeast
Photograph 18



Saxtons River Village Historic District
Saxtons River, Vermont
Credit: Hugh H. Henry
Date: May, 1986
Negative Filed at Vermont Division for
Historic Preservation
Description: Carriage Barn (#9A);
South, East, elevation; view looking
Northwest
Photograph 19




86-7-71

Saxtons River Village Historic District
Saxtons River, Vermont
Credit: Hugh H. Henry
Date: May, 1986
Negative Filed at Vermont Division for
Historic Preservation
Description: Glynn-Morrison House
(#10); West, South elevation; view
looking Northeast
Photograph 20



Saxtons River Village Historic District
Saxtons River, Vermont
Credit: Hugh H. Henry
Date: May, 1986
Negative Filed at Vermont Division for
Historic Freservation
Description: Wilbur Rugg House (#11);
South, East elevation; view looking
Northwest
Photograph 21



Saxtons River Village Historic District
Saxtons River, Vermont
Credit: Hugh H. Henry
Date: May, 1986
Negative Filed at Vermont Division for
Historic Preservation
Description: Milton Wiley House (#12);
South, East elevation; view looking
looking Northwest
Photograph 22

86 775



Saxtons River Village Historic District
Saxtons River, Vermont
Credit: Hugh H. Henry
Date: May, 1986
Negative Filed at Vermont Division for
Historic Preservation
Description: Dr. Daniel Campbell House
(#13); West, South elevation; view
looking Northeast
Photograph 23



Saxtons River Village Historic District
Saxtons River, Vermont
Credit: Hugh H. Henry
Date: May, 1986
Negative Filed at Vermont Division for
Historic Preservation
Description: Florence Simonds House
(#14); West, South elevation; view
looking Northeast
Photograph 24



Saxtons River Village Historic District
Saxtons River, Vermont
Credit: Hugh H. Henry
Date: May, 1986
Negative Filed at Vermont Division for
Historic Preservation
Description: Charles Williams House
(#15); South, East elevation; view
looking Northwest
Photograph 25



Saxtons River Village Historic District
Saxtons River, Vermont
Credit: Hugh H. Henry
Date: May, 1986
Negative Filed at Vermont Division for
Historic Preservation
Description: Edward Osgood House

86-972

(#16); South, East elevation; view looking Northwest
Photograph 26



86-A79

Saxtons River Village Historic District
Saxtons River, Vermont
Credit: Hugh H. Henry
Date: July, 1986
Negative Filed at Vermont Division for
Historic Preservation
Description: Garage (#16A); East,
North elevation; view looking
Southwest
Photograph 27



86-7-26

Saxtons River Village Historic District
Saxtons River, Vermont
Credit: Hugh H. Henry
Date: June, 1986
Negative Filed at Vermont Division for
Historic Preservation
Description: Campbell-Simonds House
(#17); East, North elevation; view
looking Southwest

Photograph 28



Saxtons River Village Historic District
Saxtons River, Vermont
Credit: Hugh H. Henry
Date: May, 1986
Negative Filed at Vermont Division for
Historic Preservation
Description: Lew Thompson House (#18);
South, East elevation; view looking
Northwest
Photograph 29



86-4-79

Saxtons River Village Historic District
Saxtons River, Vermont
Credit: Hugh H. Henry
Date: July, 1986
Negative Filed at Vermont Division for
Historic Preservation
Description: Garage (#18A); West,
South elevation; view looking
Northeast
Photograph 30



Saxtons River Village Historic District

Saxtons River, Vermont Credit: Hugh H. Henry

Date: May, 1986

Negative Filed at Vermont Division for Historic Preservation

Description: Charles Simonds House (#19); South, East elevation; view looking Northwest

Photograph 31



Saxtons River Village Historic District
Saxtons River, Vermont
Credit: Hugh H. Henry
Date: May, 1986
Negative Filed at Vermont Division for
Historic Preservation
Description: Sidney Whipple House
(#20); West, South elevation; view
looking Northeast
Photograph 32



86-A 16

Saxtons River Village Historic District
Saxtons River, Vermont
Credit: Hugh H. Henry
Date: June, 1986
Negative Filed at Vermont Division for
Historic Preservation
Description: Warner Block/Odd Fellows
Building (#25); West, South
elevation; view looking Northeast
Photograph 33



Saxtons River Village Historic District
Saxtons River, Vermont
Credit: Hugh H. Henry
Date: June, 1986
Negative Filed at Vermont Division for
Historic Preservation
Description: Sabin-Bryant Block (#26);
South, East elevation; view looking
Northwest
Photograph 34

86-4.25



Saxtons River Village Historic District
Saxtons River, Vermont
Credit: Hugh H. Henry
Date: June, 1986
Negative Filed at Vermont Division for
Historic Preservation
Description: Harry Morrison House
(#27); South, East elevation; view
looking Northwest
Photograph 35



86-9:77

Saxtons River Village Historic District
Saxtons River, Vermont
Credit: Hugh H. Henry
Date: June, 1986
Negative Filed at Vermont Division for
Historic Preservation
Description: Roux-Kelly House (#28);
North, West elevation; view looking
Southeast
Photograph 36



Saxtons River Village Historic District Saxtons River, Vermont Credit: Hugh H. Henry Date: May, 1986
Negative Filed at Vermont Division for Historic Preservation
Description: Clara Ranney House (#29);
South, East elevation; view looking Northwest
Photograph 37



Saxtons River Village Historic District
Saxtons River, Vermont
Credit: Hugh H. Henry
Date: May, 1986
Negative Filed at Vermont Division for
Historic Preservation
Description: Lucy Stone House (#30);
South, East elevation; view looking
Northwest
Photograph 38

86-7-72



Saxtons River Village Historic District
Saxtons River, Vermont
Credit: Hugh H. Henry
Date: May, 1986
Negative Filed at Vermont Division for
Historic Preservation
Description: Saxtons River Public
School (#31); West, South elevation;
view looking Northeast
Photograph 39



Saxtons River Village Historic District
Saxtons River, Vermont
Credit: Hugh H. Henry
Date: May, 1986
Negative Filed at Vermont Division for
Historic Preservation
Description: A. T. Pierce Barn (#32)
and Buxton Playhouse (#33A); West,
South elevation; view looking
Northeast
Photograph 40



Saxtons River Village Historic District
Saxtons River, Vermont
Credit: Hugh H. Henry
Date: May, 1986
Negative Filed at Vermont Division for
Historic Preservation
Description: Philip Frey House (#33);
West, South elevation; view looking
Notheast
Photograph 41



Saxtons River Village Historic District
Saxtons River, Vermont
Credit: Hugh H. Henry
Date: July, 1986
Negative Filed at Vermont Division for
Historic Preservation
Description: Nelson Stearns House
#34); West, South elevation; view
looking Northeast
Photograph 42

B-A-28



86-17-79

Saxtons River Village Historic District
Saxtons River, Vermont
Credit: Hugh H. Henry
Date: May, 1986
Negative Filed at Vermont Division for
Historic Preservation
Description: Annie Warren House (#36)
and (#36A) West, South elevation;
view looking Northeast
Photograph 43



Saxtons River Village Historic District
Saxtons River, Vermont
Credit: Hugh H. Henry
Date: May, 1986
Negative Filed at Vermont Division for
Historic Preservation
Description: Saxtons River Inn (#37);
South, East elevation; view looking
Northwest
Photograph 44



86-4-72

Saxtons River Village Historic District
Saxtons River, Vermont
Credit: Hugh H. Henry
Date: May, 1986
Negative Filed at Vermont Division for
Historic Preservation
Description: A. T. Pierce House (#38);
South, East elevation; view looking
Northwest
Photograph 45



Saxtons River Village Historic District
Saxtons River, Vermont
Credit: Hugh H. Henry
Date: May, 1986
Negative Filed at Vermont Division for
Historic Preservation
Description: Harry Adams House (#39);
South, East elevation; view looking
Northwest
Photograph 46

S Complete P Parameter



Saxtons River Village Historic District
Saxtons River, Vermont
Credit: Hugh H. Henry
Date: May, 1986
Negative Filed at Vermont Division for
Historic Preservation
Description: Ralph Severens House,
Barn (#40, #40A); South, East
elevation; view looking Northwest
Photograph 47



86-7-72

Saxtons River Village Historic District
Saxtons River, Vermont
Credit: Hugh H. Henry
Date: May, 1986
Negative Filed at Vermont Division for
Historic Preservation
Description: Edward Spaulding House
(#41); South, East elevation; view
looking Northwest
Photograph 48



Saxtons River Village Historic District
Saxtons River, Vermont
Credit: Hugh H. Henry
Date: May, 1986
Negative Filed at Vermont Division for
Historic Preservation
Description: James Pollard House,
Gargage (#42, 42A); South, East
elevation; view looking Northwest
Photograph 49



Saxtons River Village Historic District
Saxtons River, Vermont
Credit: Hugh H. Henry
Date: May, 1986
Negative Filed at Vermont Division for
Historic Preservation
Description: Robert O'Connor House
(#43); South, East elevation; view
looking Northwest
Photograph 50

86-772



Saxtons River Village Historic District
Saxtons River, Vermont
Credit: Hugh H. Henry
Date: May, 1986
Negative Filed at Vermont Division for
Historic Preservation
Description: Alexander Campbell House
(#44); West, South elevation; view
looking Northeast

Photograph 51



86-A14

Saxtons River Village Historic District
Saxtons River, Vermont
Credit: Hugh H. Henry
Date: May, 1986
Negative Filed at Vermont Division for
Historic Freservation
Description: Garage (#44A); North,
West elevation; view looking
Southeast
Photograph 52



Saxtons River Village Historic District
Saxtons River, Vermont
Credit: Hugh H. Henry
Date: May, 1986
Negative Filed at Vermont Division for
Historic Preservation
Description: May Buchanan House (#45);
West, South elevation; view looking
Northeast
Photograph 53



Saxtons River Village Historic District
Saxtons River, Vermont
Credit: Hugh H. Henry
Date: May, 1986
Negative Filed at Vermont Division for
Historic Preservation
Description: Davis-Hitchcock House
(#46); West, South elevation; view
looking Northeast
Photograph 54

86-A-79



Saxtons River Village Historic District
Saxtons River, Vermont
Credit: Hugh H. Henry
Date: May, 1986
Negative Filed at Vermont Division for
Historic Preservation
Description: Tillinghast-Hughes House
(#47); West, South elevation; view
looking Northeast
Photograph 55



Saxtons River Village Historic District
Saxtons River, Vermont
Credit: Hugh H. Henry
Date: June, 1986
Negative Filed at Vermont Division for
Historic Preservation
Description: "The Beehive" (#48);
West, South elevation; view looking
Northeast
Photograph 56



Saxtons River Village Historic District
Saxtons River, Vermont
Credit: Hugh H. Henry
Date: June, 1986
Negative Filed at Vermont Division for
Historic Preservation
Description: Richard Stevens House
(#49); West, South elevation; view
looking Northeast
Photograph 57



Saxtons River Village Historic District
Saxtons River, Vermont
Credit: Hugh H. Henry
Date: June, 1986
Negative Filed at Vermont Division for
Historic Preservation
Description: Simonds Store (#51);
West, South elevation; view looking
Northeast
Photograph 58

86-477



Saxtons River Village Historic District
Saxtons River, Vermont
Credit: Hugh H. Henry
Date: May, 1986
Negative Filed at Vermont Division for
Historic Preservation
Description: John Farnsworth House
(#52); South, East elevation; view
looking Northwest
Photograph 59



Saxtons River Village Historic District
Saxtons River, Vermont
Credit: Hugh H. Henry
Date: May, 1986
Negative Filed at Vermont Division for
Historic Preservation
Description: Dr. F. L. Osgood House
(#53); West, South elevation; view
looking Northeast
Photograph 60



Saxtons River Village Historic District
Saxtons River, Vermont
Credit: Hugh H. Henry
Date: May, 1986
Negative Filed at Vermont Division for
Historic Preservation
Description: John Horan House (#54);
South, East elevation; view looking
Northwest
Photograph 61



Saxtons River Village Historic District
Saxtons River, Vermont
Credit: Hugh H. Henry
Date: May, 1986
Negative Filed at Vermont Division for
Historic Preservation
Description: Baptist Parsonage (#55);
South, East elevation; view looking
Northwest

Photograph 62

86-775



Saxtons River Village Historic District
Saxtons River, Vermont
Credit: Hugh H. Henry
Date: May, 1986
Negative Filed at Vermont Division for
Historic Preservation
Description: Henry Wiley House (#56);
South, East elevation; view looking
Northwest
Photograph 63



86+123

Saxtons River Village Historic District
Saxtons River, Vermont
Credit: Hugh H. Henry
Date: May, 1986
Negative Filed at Vermont Division for
Historic Preservation
Description: Fuller Apartment house
(#57) South, East elevation; view
looking Northwest
Photograph 64



Saxtons River Village Historic District
Saxtons River, Vermont
Credit: Hugh H. Henry
Date: May,1986
Negative Filed at Vermont Division for
Historic Freservation
Description: George Alexander House,
Garage (#58, 58A); South, East
elevation; view looking Northwest
Photograph 65



Saxtons River Village Historic District
Saxtons River, Vermont
Credit: Hugh H. Henry
Date: May, 1986
Negative Filed at Vermont Division for
Historic Preservation
Description: George Richardson House
(#59) South, East elevation; view
looking Northwest
Photograph 66

86-7-3




Saxtons River Village Historic District
Saxtons River, Vermont
Credit: Hugh H. Henry
Date: May, 1986
Negative Filed at Vermont Division for
Historic Preservation
Description: Emily Fember House (#60);
South, East elevation; view looking
Northwest
Photograph 67



86A79

Saxtons River Village Historic District
Saxtons River, Vermont
Credit: Hugh H. Henry
Date: July, 1986
Negative Filed at Vermont Division for
Historic Preservation
Description: David Stearns House
(#61); South, East elevation, view
looking Northwest
Photograph 68



86473

Saxtons River Village Historic District
Saxtons River, Vermont
Credit: Hugh H. Henry
Date: May, 1986
Negative Filed at Vermont Division for
Historic Preservation
Description: Garage (#61A); South,
Esat, elevation; view looking
Northwest
Photograph 69



Saxtons River Village Historic District
Saxtons River, Vermont
Credit: Hugh H. Henry
Date: May, 1986
Negative Filed at Vermont Division for
Historic Preservation
Description: Raymond Longley House
(#62) South, East elevation; view
looking Northwest
Photograph 70



Saxtons River Village Historic District Saxtons River, Vermont

Credit: Hugh H. Henry

Date: May, 1986

Negative Filed at Vermont Division for

Historic Preservation

Description: House (#63); South, East elevattion view looking Northwest

Photograph 71



Saxtons River Village Historic District
Saxtons River, Vermont
Credit: Hugh H. Henry
Date: May, 1986
Negative Filed at Vermont Division for
Historic Preservation
Description: Stevens House (#64);
South, Esat elevation; view looking
Northwest
Photograph 72



Saxtons River Village Historic District
Saxtons River, Vermont
Credit: Hugh H. Henry
Date: May, 1986
Negative Filed at Vermont Division for
Historic Preservation
Description: Perry-Daniels House
(#65) South, East elevation; view
looking Northwest
Photograph 73



Saxtons River Village Historic District
Saxtons River, Vermont
Credit: Hugh H. Henry
Date: June, 1986
Negative Filed at Vermont Division for
Historic Preservation
Description: Fordham-VanSchaick House
(#66) North, West elevation; view
looking Southeast
Photograph 74

86-47



Saxtons River Village Historic District
Saxtons River, Vermont
Credit: Hugh H. Henry
Date: May, 1986
Negative Filed at Vermont Division for
Historic Preservation
Description: Baker-Coleman House
(#67); West, South elevation; view
looking Northeast
Photograph 75

80-4//



86-771

Saxtons River Village Historic District
Saxtons River, Vermont
Credit: Hugh H. Henry
Date: May, 1986
Negative Filed at Vermont Division for
Historic Preservation
Description: Simonds-Frey House, Barn
(#68, #68A); West, South elevation;
view looking Northeast
Photograph 76



86-79

Saxtons River Village Historic District
Saxtons River, Vermont
Credit: Hugh H. Henry
Date: July, 1986
Negative Filed at Vermont Division for
Historic Preservation
Description: Thompson-Minard House,
Shed (#69, #69A); West, South
elevation; view looking Northeast
Photograph 77



Saxtons River Village Historic District
Saxtons River, Vermont
Credit: Hugh H. Henry
Date: May, 1986
Negative Filed at Vermont Division for
Historic Preservation
Description: Arthur Long House (#70);
West, South elevation; view looking
Northeast
Photograph 78

Sit 14



86-9-11

Saxtons River Village Historic District
Saxtons River, Vermont
Credit: Hugh H. Henry
Date: May, 1986
Negative Filed at Vermont Division for
Historic Preservation
Description: Lake-Coleman House
(#140); West, South elevation; view
looking Northeast
Photograph 140




86-A-28

Saxtons River Village Historic District
Saxtons River, Vermont
Credit: Hugh H. Henry
Date: July, 1986
Negative Filed at Vermont Division for
Historic Preservation
Description: Wright-Barnes House
(#141); South, East elevation; view
looking Northwest
Photograph 141



Saxtons River Village Historic District
Saxtons River, Vermont
Credit: Hugh H. Henry
Date: May, 1986
Negative Filed at Vermont Division for
Historic Preservation
Description: Dairy Barn (#141A);
South, East elevation; view looking
Northwest
Photograph 142

A6 - 11.15



86-17-79

Saxtons River Village Historic District
Saxtons River, Vermont
Credit: Hugh H. Henry
Date: July, 1986
Negative Filed at Vermont Division for
Historic Preservation
Description: Jed Vancour House (#142);
South elevation; view looking
Northeast
Photograph 143



86776

Saxtons River Village Historic District
Saxtons River, Vermont
Credit: Hugh H. Henry
Date: June, 1986
Negative Filed at Vermont Division for
Historic Preservation
Description: Clarence Goyette House
(#143); South elevation; view
looking Northwest
Photograph 144



XX / III

Saxtons River Village Historic District
Saxtons River, Vermont
Credit: David Tansey
Date: May, 1988
Negative Filed at Vermont Division for
Historic Preservation
Description: Emma Knight House (#144);
view looking Northwest
Photograph 145



Saxtons River Village Historic District
Saxtons River, Vermont
Credit: Hugh H. Henry
Date: July, 1986
Negative Filed at Vermont Division for
Historic Preservation
Description: Colin Lake House (#145);
East, North elevation; view looking
Southwest
Photograph 146

86 A 78



Saxtons River Village Historic District
Saxtons River, Vermont
Credit: Hugh H. Henry
Date: May, 1986
Negative Filed at Vermont Division for
Historic Preservation
Description: Jeffrey House, Garage
(#147, #147A); South, East
elevation; view looking Northwest
Photograph 147

56498



86-4-76

Saxtons River Village Historic District
Saxtons River, Vermont
Credit: Hugh H. Henry
Date: June, 1986
Negative Filed at Vermont Division for
Historic Preservation
Description: Congregational Parsonage
(#148); South, East elevation; view
looking Northwest
Photograph 148



817.45

Saxtons River Village Historic District
Saxtons River, Vermont
Credit: David Tansey
Date: May, 1988
Negative Filed at Vermont Division for
Historic Preservation
Description: Cobb-Fuller House (#149);
view looking Northwest
Photograph 149



Saxtons River Village Historic District
Saxtons River, Vermont
Credit: Hugh H. Henry
Date: July, 1986
Negative Filed at Vermont Division for
Historic Preservation
Description: Gordon Lake House (#151);
East, North elevation; view looking
Southwest
Photograph 150

86-878



Saxtons River Village Historic District Saxtons River, Vermont Credit: Hugh H. Henry Date: July, 1986 Negative Filed at Vermont Division for Historic Preservation Description: F. C. Spaulding House (#152); South, East elevation; view looking Northwest Photograph 151



Saxtons River Village Historic District
Saxtons River, Vermont
Credit: Hugh H. Henry
Date: May, 1986
Negative Filed at Vermont Division for
Historic Preservation
Description: Derrick Severance House
(#153); South, East elevation; view
looking Northwest
Photograph 152

5/+1-98



86-79

Saxtons River Village Historic District
Saxtons River, Vermont
Credit: Hugh H. Henry
Date: July, 1986
Negative Filed at Vermont Division for
Historic Preservation
Description: Thompson Gristmill
(#155); South, East elevation; view
looking Northwest
Photograph 153