Form No. 10-300 REV. (9/77)

UNITED STATES DEPARTMENT OF THE INTERIOR NATIONAL PARK SERVICE

# NATIONAL REGISTER OF HISTORIC PLACES INVENTORY -- NOMINATION FORM

PHO	683	5593	3
FOR NPS US	EONLY		
RECEIVED	DOT .	1070	
DATE ENTER	UUI 4	1978 DEC 6	1078

SEE I	NSTRUCTIONS IN HOW TYPE ALL ENTRIES			S	
NAME		· .	a second		
HISTORIC Marlboroug	h Tavern-(Col <del>one</del> l	Elisha Buell H	louse		
AND/OR COMMON					
LOCATION		/			
STREET & NUMBER	app CT6	Ý			
Routes 2 a	المحمد المراجعة فالمرجعة المستقدية والمستعمين ومحي ومحي ومعروب والمحمد والمراجعة والمحمد المراجعة المستعين المح		-NOT FOR PUBLICATION		
Marlboroug	;h		CONGBESSIONAL DISTR First- William	lotter	
STATE Connecticu	.t	CODE 06447	COUNTY Hartford	CODE	
CLASSIFIC		an a	un en el el el en el		
CATEGORY	OWNERSHIP	STATUS	PRESENTUSE		
				MUSEUM	
BUILDING(S) STRUCTURE				PARK	
SITE	-BOTH PUBLIC ACQUISITION	WORK IN PROGRESS ACCESSIBLE	EDUCATIONAL	_XPRIVATE RESIDENC	
OBJECT	IN PROCESS	YES: RESTRICTED	GOVERNMENT	SCIENTIFIC	
	BEING CONSIDERED	X_YES: UNRESTRICTED	INDUSTRIAL	TRANSPORTATION	
NAME	PROPERTY	John L. Matsik	c <mark>à</mark> S		
Routes 2 a	nd 66			·	
CITY, TOWN	10	_ VICINITY OF	STATE	5 A A 77	
Marlboroug	OF LEGAL DESC		<u>Connecticut</u> 06	5447	
COURTHOUSE, REGISTRY OF DEEDS,					
STREET & NUMBER	Town Clerk's O	ffice, Marlborg	ougn Town Hall	······································	
	Box 29				
CITY, TOWN	Marlborough		state CT 06447		
REPRESEN	TATION IN EXIST	ING SURVEYS	المراجع المراجع المراجع المراجع المراجع المراجع المراجع والمراجع المراجع المراجع المراجع المراجع المراجع المراج •		
TÎTLE					
	of Connecticut-	Connecticut Soc	eietv of the Color	nial Dames	
DATE 1923			Of Ameri X_statecountylocal	lca	
DEPOSITORY FOR SURVEY RECORDS	tate Library of C	onnecticut 23	31 Capitol Avenue		
CITY, TOWN	artford CT		STATE	······································	

# 7' DESCRIPTION

COND	ITION	CHECK ONE	CHECK ONE
X_EXCELLENT	DETERIORATED RUINS	UNALTERED	Xoriginal site Xmoved date c,1950
FAIR	UNEXPOSED		(barn only)

DESCRIBE THE PRESENT AND ORIGINAL (IF KNOWN) PHYSICAL APPEARANCE

The Marlborough Tavern, also known as the Colonel Elisha Buell House, is a central chimney Colonial house with a gambrel roof and three front dormers. Situated at the junction of Routes 2 and 66 in Marlborough, the clapboarded tavern faces east and was for many years, prior to the coming of the rail-road, a major stopover on the turnpike from Hartford to New London. A late eighteenth century ell along the north wall of the original tavern is the first of several additions which now link the old inn with its barn, which has been re-sided but retains its original interior construction.

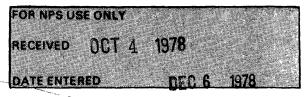
The foundations of the structure are of rough fieldstone. In the cellar, the chimney foundation is also of huge fieldstones, laid dry; above, the chimney is brick. The two-story facade is heightened by the gambrel roof, the third floor lit by three dormers in the front and a fourth to the rear, in the southwest corner. The attic floor is lit by two windows, north and south; this area once served as a guardroom for prisoners on their way to Old New-gate prison and was damaged by fire in the early part of this century.

The nine window clapboarded faced is punctuated by a double leaved door with a simple moulded architrave and a single row of five lights across the top. Paired six over six sash flank the doorway. Above, the shingled dormers (once clapboarded), six over six sashed, are topped with small hipped roofs. Narrow clapboards are framed at the corners with narrow vertical boarding. The main cornice, a plain narrow moulding, comes flush with the corner boards and continues up along the pitch of the roof. To the left, along the south wall, a modern "lean-to" has been added across the first floor; it is one of several modern additions whose construction has somewhat diminished the solid lines of the original tavern. These additions are all of wood construction with clapboard sheathing and are thus at least structurally compatible with the tavern and its eighteenth century ell. A modern white picket fence surmounts the ancient fieldstone wall enclosing the yard which is planted with several old trees.

The gambrel roof has recently been shingled with asphalt, but the tavern's clapboards are original. The brick chimney is centered along the ridge, with the width facing the front of the tavern. Two courses are corbelled up to the third directly beneath the top of the chimney. The end walls of the main house both originally contained six large six over six windows and one smaller attic story window; the south walls lean-to eradicates the first story windows there, while on the third floor an additional window, centered between the two original sash, has been inserted.

The one-story ell dominates the north elevation of the tavern, extending to the rear of the structure for approximately 60 feet, though the oldest section, built in the eighteenth century, occupies only a third of that length. The entrance to the ell, a door just to the rear of the tavern's northwest corner, is particularly fine, with arched panels, long straphinges and a wrought iron latch. At one time, two chimneys divided the ell; these chimneys no longer exist though the presence of the easternmost UNITED STATES DEPARTMENT OF THE INTERIOR NATIONAL PARK SERVICE

# NATIONAL REGISTER OF HISTORIC PLACES INVENTORY -- NOMINATION FORM



Marlborough Tavern CONTINUATION SHEET ITEM NUMBER 7 PAGE 1

chimney can still be noted in exposed interior beams which were cut subsequent to the ell's construction to accomodate the chimneys insertion. The joiner's framing marks can be seen on the hewn and pegged beams, illustrating the colonial craftsman's methods of construction. The shallow porch and open terrace are modern additions built after the tavern was purchased **for** operation as a restaurant. Still another addition, ca.1965, built out from the ell along its south wall encloses a large banquet hall. To accomodate this addition, the original stone hatchway of the tavern, through which kegs were lowered into the tavern's cellar, was removed. The room is at presentdominated by a massive fireplace in its northeast corner.

Connected to the ell is the barn, once located closer to Route 66 but moved ca. 1950 to become a part of the restaurant complex. The barn, with (recently applied) vertical board sheathing and simple gable roof, retains its interior framing and much of its original detail. Thus, the entire Marlborough Tavern complex consists of two main components, the old tavern and the barn, connected by a series of ells and additions.

An abundance of original detail remains within the old tavern structure. The panelled double door enters into an inner porch, situated just forward of the chimney, off of which are the two main chambers, the dining room to the right and taproom to the left, and from which the main stairway leads. It is at present unused, the main entrance to the restaurant now being through the barn. Across the rear, what were once three rooms have been opened up to form one long room the width of the tavern. The central section was once the kitchen for the tavern; the wide hearth with its crane and brick oven remains. The floors in the old tavern are ancient wide boards. In the taproom, the present flooring comes from what was once the guardroom in the attic. Likewise, the bar and its grill, a screen with slats which hinged to the ceiling and could be lowered in the event of a rowdy crowd, is a careful reproduction (using old wood) of the bar which stood in the southwest corner of the taproom. In both of the two main chambers, the taproom and the dining room, the chimney wall is covered with panelling; wall cupboards exist in both panels. Flared posts are visible in the old house although the summer beam is obscured by plastering. on the second floor, the tavern's ball-room has a swinging partition which could be used to divide it into two smaller rooms.

Despite additions, which confuse but do not obscure its integrity, the Marlborough Tavern, a late colonial country inn, survives today and continues to serve, as it has for many years, the hungry traveller.

# 8 SIGNIFICANCE

PERIOD	RIOD AREAS OF SIGNIFICANCE CHECK AND JUSTIFY BELOW					
-PREHISTORIC	ARCHEOLOGY-PREHISTORIC	COMMUNITY PLANNING	LANDSCAPE ARCHITECTURE	RELIGION		
1400-1499	ARCHEOLOGY-HISTORIC	CONSERVATION	LAW	SCIENCE		
1500-1599	AGRICULTURE	ECONOMICS	LITERATURE	SCULPTURE		
1600-1699	ARCHITECTURE	EDUCATION	MILITARY	SOCIAL/HUMANITARIAN		
<b>X</b> 1700-1799	ART	ENGINEERING	MUSIC	THEATER		
1800-1899	COMMERCE	EXPLORATION/SETTLEMENT	PHILOSOPHY	TRANSPORTATION		
1900-	COMMUNICATIONS	INDUSTRY	POLITICS/GOVERNMENT	OTHER (SPECIFY)		
		INVENTION				

## SPECIFIC DATES ca. 1760

#### BUILDER/ARCHITECT

### STATEMENT OF SIGNIFICANCE

The Marlborough Tavern is a Colonial country inn whose architecture reflects the forthright simplicity of rural life in the eighteenth century. A central chimney structure, two stories tall with a gambrel roof and three front dormers, the clapboarded tavern stands behind its fieldstone and white picket fence at the junction of Routes 2 and 66 in Marlborough. In the days before the railroad, the Tavern was a major stopping point along the turnpike from Hartford to New London. The town's activities centered at the Marlborough Tavern; early in the nineteenth century, meetings for the town's incorporation were held there. As a commercial center, too, the Tavern contributed much to Marlborough's life. Two of three horse carriages stopped there daily to change horses. Traders and drovers haggled there. Militia men trained nearby and celebrated the end of the Revolutionary War there, stacking their muskets in the corner of the taproom. Involuntary guests, prisoners, spent the night there, locked up in the guardroom in the Tavern's attic.

The innkeeper, Colonel Elisha Buell, was a gunsmith and skilled metalworker who had his shop to the north of the inn. During the nineteenth century, the Buell family was engaged in Marlborough's trade in firewood: Marlborough timber was shipped from Middle Haddam to New York City to be sold there for firewood. Until 1898, the Buell family continued to keep the inn. Shortly after, the house was purchased by Mary Hall, a Connecticut lawyer, who left it to the Society of Colonial Dames. The Colonial Dames effected the restoration of the taproom, added the picket fence and laid put gardens in the north lawn, running the Tavern as a tearoom. Most recently, the Matsikas family owns and operates the Marlborough Tavern as a restaurant.

Neither pretentious nor grand, the Marlborough Tavern is an old New England country inn, homey, as in fact it was Elisha Buell's home, and utilitarian. Three dormers light the third floor, opening up more space for guests there. The attic, in the last available space below the peak of the roof, served as a guardroom for prisoners being transported to Old New-gate gaol, and the ballroom, an important space for large meetings as well as for balls, could be divided, if necessary, for guests by swinging out the partition. In time, an ell was added to further accomodate the Tavern's many guests and other additions have been made to meet the requirements of its present function as a restaurant.

The north elevation retains much of its original appearance, set back on a broad lawn with several old trees framing the north-east corner. A low

# 9 MAJOR BIBLIOGRAPHICAL REFERENCES

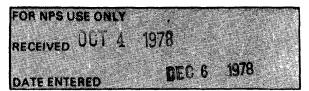
Terry, Marian Dickinson, Ed., OLD INNS OF CONNECTICUT, Hartford, The Prospect Press, 1937.

Trowbridge, Bertha Chadwick, Ed., with Andrews, Charles McLean, OLD HOUSES OF CONNECTICUT, New Haven, Yale University Press, 1923.

<b>10 GEOGRAPHIC</b>	AL DATA	• •			3	-
ACREAGE OF NOMINATED	PROPERTY approx.	5				-
QUADRANGLE NAME	Marlborough ar	ld Moodus	Quadrar		SLE SCALE 1: 24,	000
	1 201 14, 61, 1, 1+ NORTHING		ЪВГТІ	EASTING	NORTHING	<u>.                                    </u>
ELL		11	FL			Ĺ
dilli	ullil.		н			i f
VERBAL BOUNDARY	DESCRIPTION					· · ·
Volume 30, Page	674 of the Ma	tlbo <b>z</b> ougl	n Town R	ecords		
LIST ALL STATE	S AND COUNTIES FOR	PROPERTIES	OVERLAPPIN	IG STATE OR CO	OUNTY BOUNDARIES	S.
STATE	C	DDE	COUNTY		COD	E :
STATE	C	DDE	COUNTY	<u> </u>	COD	E
11 FORM PREPA	RED BY					:
NAME / TITLE		· ·			_	•
Sarah J. Zimmern	an, Consultan	<u>t</u>		DA	<u>July 1978</u>	
Connecticut Hist	orical Commis	sion		- -		
STREET & NUMBER 59 South Prospec		· · · · ·		TEL 20	EPHONE 03 566-3005	
-				ŚT/		
CITY OR TOWN Hartford				Ċ	r	а - с
12 STATE HISTO THE	RIC PRESERV	2 C	-	and the states		
NATIONAL	: '	STATE_x		LOC	AL	
As the designated State His hereby nominate this prop criteria and procedures set	erty for inclusion in the	National Regis			-	
STATE HISTORIC PRESERVA	TION OFFICER SIGNATURE	$\bigcirc$	mm	ha	ma C	-
	onnecticut Histo	rical Comm	ission	DA	TE Contombon 2	7 1070
FOR NPS USE ONLY	millerical misto.		1881011		September 2	/, 1978
I HEREBY CERTIFY THA	T THIS PROPERTY IS IN	ICLUDED IN T	HE NATIONA	L REGISTER	•	
, Chi	My all	n	~	DA	NTE / 2 · 6 · 78	
KEEPER OF THE NA	TIONAL REGISTER	<i> </i>				
MIRDI MUL MA	Non V			DA	TE 12/4/18	
CHIEF OF REGISTRA	a york					

UNITED STATES DEPARTMENT OF THE INTERIOR NATIONAL PARK SERVICE

# NATIONAL REGISTER OF HISTORIC PLACES INVENTORY -- NOMINATION FORM

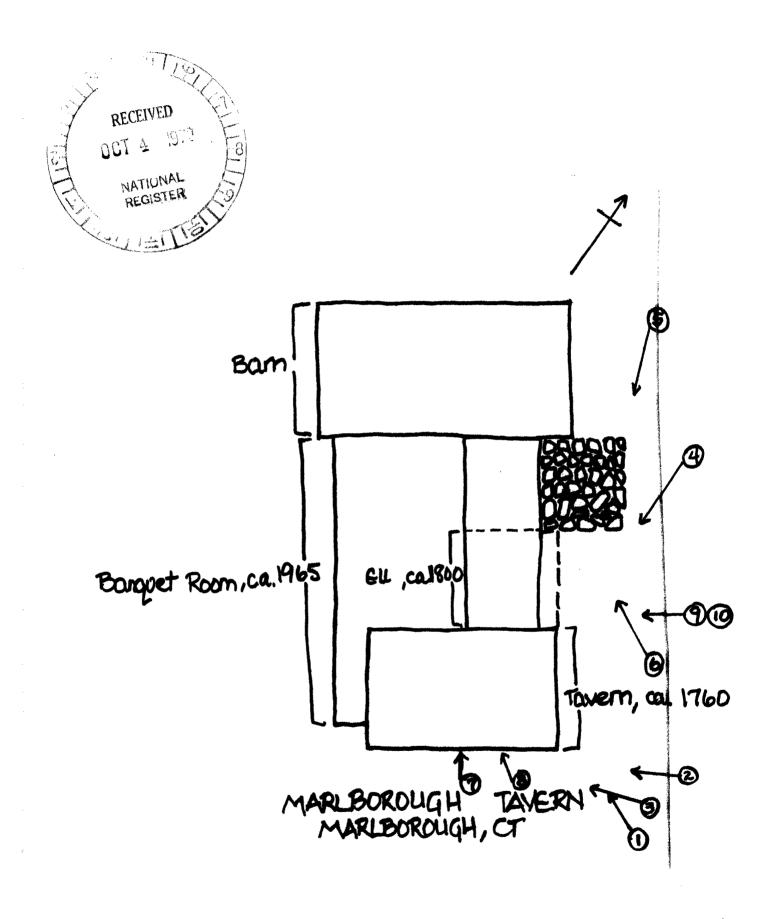


Marlborough CONTINUATION SHEET Tavern

ITEM NUMBER 8 PAGE 1

concrete terrace marks the juncture of the ell and the barn. The addition of a long, one-story banquet hall along the south side has altered this elevation but the approach to the Tavern from Routes 2 and 66 reveals the inn in its traditional setting, on a slight rise, behind its ancient stone wall, set off by a white picket fence.

There is little fanciful or elegant detail in the Marlborough Tavern but the sure hand of the carpenter's handwork transcends the Tavern's artlessness and creates a unity of methods and materials. Despite additions which have altered the Marlborough Tavern's original appearance, still the old inn stands out, its clean lines and worn clapboards proclaiming its substance and endurance.



(not to scale)