


Williams-Polk House (No. 35-36) Russian Hill/Vallejo Street Crest District San Francisco, CA Photo J. Nielsen Rogers, February 1987 Negative 149-5 with consultant North elevation. Looking south from Vallejo Street right-of-way. Photo 1 of 30



Williams-Polk House Interior (No. 36) Russian Hill/Vallejo Street Crest District San Francisco, CA Photo Carol Ann Rogers, March 1987 Negative 155-3, with consultant Living room detail: west wall, looking northwest Photo 2 of 30



Marshall Houses (No. 39, 41) Russian Hill/Vallejo Street Crest District San Francisco, CA photo Carol Ann Rogers, February 1987 Negative 154-16, with consultant From left: No. 41, No. 39, below: garage balustrade of No. 37. Looking northwest from Vallejo Street turn-around. Photo 3 of 30



File: Richardson (Many Curtis) Residence FN-7113

Marshall House I, Interior (demolished)
Russian Hill/Vallejo Street Crest District
San Francisco, CA
Photographer unknown, c. 1900
Courtesy California Historical Society San Francisco.
Negative FM-7113 at California Society -

Upper floor interior detail (studio?) with paintings by M.C. Richardson and with view of stairs down.

Photo 4 of 30

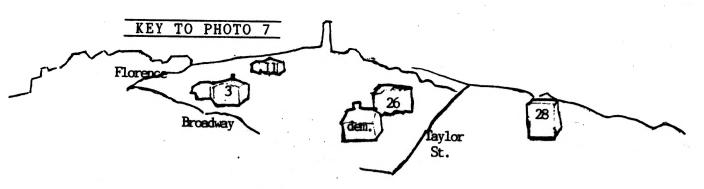


Helen Eells Livermore House (No. 38) Russian Hill/Vallejo Street Crest District San Francisco, CA photo Carol Ann Rogers, April 1987 negative 155-10 with consultant West elevation, looking northeast Photo 5 of 30



Joseph and Catherine Atkinson House (No. 3) Russian Hill/Vallejo Street Crest District San Francisco, CA photo Anne Bloomfield, November 1986 negative 145-29, with consultant East elevation, looking northwest from garden. Photo 6 of 30




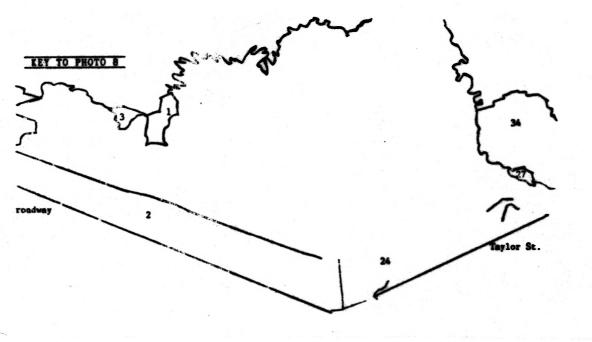


Historic Russian Hill View
Russian Hill/Vallejo Street Crest District
San Francisco, CA
Photographer unknown, c. 1867
Courtesy San Francisco Archives
Negative 150 at San Francisco Archives, San
Francisco Public Library

View looking northwest from near Powell and Washington - Key shows Sketch Map No.

Photo 7 of 30




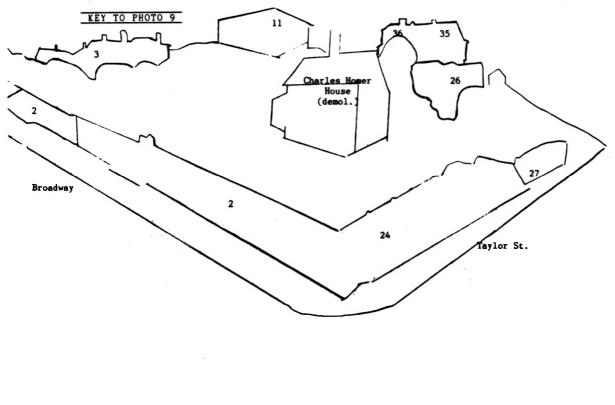


Broadway and Taylor View Russian Hill/Vallejo Street Crest District San Francisco, CA photo Carol Ann Rogers, February 1987 Negative 150-3, with consultant

Looking northwest from southeast corner of Broadway and Taylor - Key shows Sketch Map No.

Photo of 30






File: Boodway St.

Historic Broadway and Taylor view
Russian Hill/Vallejo Street Crest District
San Francisco, CA
Photographer unknown, c. 1896
Courtesy California Historical Society San Francisco
Negative FM 5804 with California Historical

Society, San Francisco.

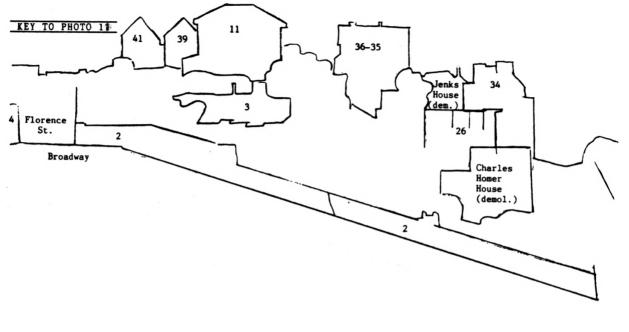
Looking northwest from southeast corner of Broadway and Taylor - Key shows Sketch Map No.

Photo % of 30



Atkinson Property (No. 2, 3, 6) Russian Hill/Vallejo Street Crest District San Francisco, CA photo Anne Bloomfield. November 1986 negative 145-30, with consultant From left: No. 6, 3, foreground No. 2. Looking northeast from Broadway safety wall. Photo 10 of 30





Russian Hill/Vallejo Street Crest District San Francisco, CA Photographer unknown, 1906 Courtesy San Francisco Archives Negative 151 with San Francisco Archives,

San Francisco Public Library

1906 View from South

Looking north at Broadway streetscape from near Jackson Street. - Key shows Sketch Map No. Photo 11 of 30

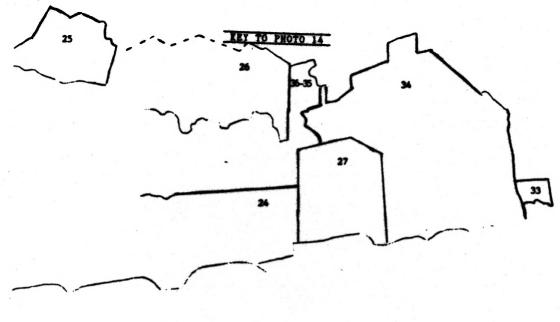


Demerest Retaining Wall (No. 4) Russian Hill/Vallejo Street Crest District San Francisco, CA photo Anne Bloomfield, November 1986 negative 145-31, with consultant No. 4 below, No. 5 above, looking north from Broadway Photo 12 of 30



H.P. Livermore Residence (No. 11) Russian Hill/Vallejo Street Crest District San Francisco. CA photographer Dana Sottile, January 1987 negative 147-9, with consultant Center: west facade of No. 11, right: north elevation of No. 7, looking southeast from Florence Street Photo 13 of 30



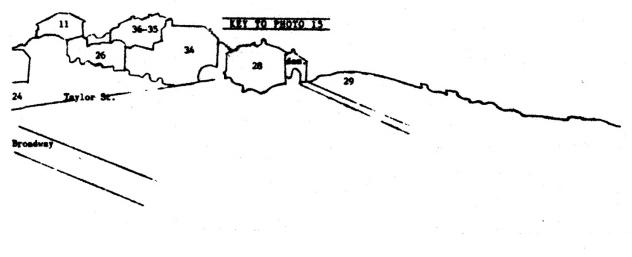


Taylor Street View Russian Hill/Vallejo Street Crest District San Francisco, CA photo Carol Ann Rogers, February 1987 . negative 150-10, with consultant

Looking northwest from northeast corner of Taylor and Broadway - Key shows Sketch Map No.

Photo 14 of 30





1906 View from East
Russian Mill/Vallejo Street Crest District
San Francisco, CA
photographer unknown, 1906
Courtesy San Francisco Archives
Negative 2773 with San Francisco Archives, San Francisco Public Library

Looking northwest from near Broadway and
Mason - Key shows Sketch Map No.
Photo 15 of 30



The House of the Flag (No. 28) Russian Hill/Vallejo Street Crest District San Francisco. CA photo Anne Bloomfield. November 1986 negative 146-18, with consultant Detail of south facade, looking northeast from Taylor Street Photo 16 of 30



Ina Coolbrith Park (No. 29) Russian Hill/Vallejo Street Crest District San Francisco, CA photo Anne Bloomfield, November 1986 negative 145-00, with consultant Looking northeast from Vallejo Street steps Photo 17 of 30



Livingston Jenks Retaining Wall (No. 30) Russian Hill/Vallejo Street Crest District San Francisco. CA photo Anne Bloomfield, November 1986 negative 146-14A, with consultant No. 30, 31 (right rear), 33 (left rear), looking northwest from Ina Coolbrith Park Photo 18 of 30



Robert G. Hanford House (No. 34) Russian Hill/Vallejo Street Crest District San Francisco, CA Photographer unknown. c. 1917 Courtesy San Francisco Archives negative 3799 with San Francisco Archives. San Francisco Public Library No. 34, 32 (right), and 35-36 (upper center). looking southwest from Ina Coolbrith Park Photo 19 of 30



Vallejo Street Steps (No. 32) Russian Hill/Vallejo Street Crest District San Francisco. CA photo Dana Sottile, January 1987 negative 147-22, with consultant From left: No. 34, 32, 37, 33, ptn. 30, looking west from Taylor and Vallejo. Photo 20 of 30




Vallejo Street View Russian Hill/Vallejo Street Crest District San Francisco, CA photo J. Nielsen Rogers, February 1987 negative 149-6, with consultant Clockwise: No. 41, 37 (ptn.), 36, 32 (ptn.). looking northwest from Vallejo Street right-of-way east of turnaround Photo 21 of 30



Corner of Vallejo and Russian Hill Place Russian Hill/Vallejo Street Crest District San Francisco, CA photo Carol Ann Rogers, February 1987 negative 153-8, with consultant From left: No. 18, 43, 41, looking northwest from Vallejo Street turnaround Photo 22 of 30



Stanley G. Heyman House (No. 22) Russian Hill/Vallejo Street Crest District San Francisco. CA photo Carol Ann Rogers. February 1987 negative 153-4. with consultant West and south elevations (portions), looking northeast from Russian Hill Place Photo 23 of 30



Livermore-Polk Houses Russian Hill/Vallejo Street Crest District San Francisco. CA photo Anne Bloomfield, November 1986 negative 145-9, with consultant From left: out-of-district, No. 18 and 19, looking northwest from Vallejo Street Photo 24 of 30



Jones Street View Russian Hill/Vallejo Street Crest District San Francisco. CA photo Anne Bloomfield, November 1986 negative 145-33, with consultant From left: out-of-district highrise, No. 23, 21, 19, 18, 32 (ptn.), 20 (roof) and 46, looking northeast from Jones near Broadway

Photo 25 of 30




Livermore Developments Russian Hill/Vallejo Street Crest District San Francisco, CA photo J. Nielsen Rogers, February 1987 negative 149-19, with consultant East side of Jones, looking south toward Vallejo and Broadway - Key shows Sketch Map No. Photo 26 of 30

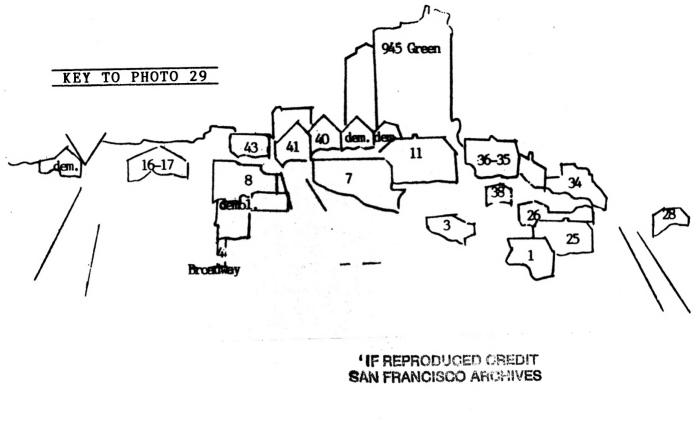


Vallejo Opposite Russian Hill Place Russian Hill/Vallejo Street Crest District San Francisco. CA photo J. Nielsen Rogers, February 1987 negative 149-21 with consultant From left: No. 44, 45, and 46, looking south from Russian Hill Place Photo 27 of 30



Florence Street Russian Hill/Vallejo Street Crest District San Francisco. CA photo Dana Sotille, January 1987 negative 147-12, with consultant From left: No. 8, 9, 10, 44 and 7, looking north along Florence Street Photo 28 of 30





Russian Hill View
Russian Hill/Vallejo Street Crest District
San Francisco, CA
photo San Francisco Call, c. 1950
Courtesy San Francisco Archives
negative 3800(B), with San Francisco Archives. San Francisco Public

Library

View looking north from Nob Hill - Key shows Sketch Map No.
Photo 29 of 30



Corner of Vallejo and Florence Russian Hill/Vallejo Street Crest District San Francisco, CA photo Carol Ann Rogers, February 1987 negative 153-3, with consultant From left: No. 35-36, 40, 42, 7, looking southeast from 1070 Valleio Photo 30 of 30