United States Department of the Interior National Park Service

National Register of Historic Places Registration Form

JUN 2 0 1989

NATIONAL REGISTER

This form is for use in nominating or requesting determinations of eligibility for individual properties or districts. See instructions in *Guidelines* for Completing National Register Forms (National Register Bulletin 16). Complete each item by marking "x" in the appropriate box or by entering the requested information. If an item does not apply to the property being documented, enter "N/A" for "not applicable." For functions, styles, materials, and areas of significance, enter only the categories and subcategories listed in the instructions. For additional space use continuation sheets (Form 10-900a). Type all entries.

| 1. Name of Property | | | |
|---|----------------------|------------------------------|---|
| | d Davenport House | | |
| other names/site number Davenr | ort-Green House | | |
| 2. Location | | | |
| street & number 353 06 | enoke Ridge | NA NA | not for publication |
| city, town Mew Ca | naan | - NA | vicinity |
| state CT code | CT county Fair: | field code 00 | 1 zip code 06840 |
| 3. Classification | | | |
| Ownership of Property | Category of Property | Number of Resou | urces within Property |
| □ private | ⊠ building(s) | Contributing | Noncontributing |
| public-local | district | | buildings |
| public-State | site | | sites |
| public-Federal | structure | | structures |
| | object | · | objects |
| · · · · · · · · · · · · · · · · · · · | | | Total |
| Name of related multiple property listin | g: | | buting resources previously onal Register <u>NA</u> |
| 4. State/Federal Agency Certifica | tion | | |
| Signature of certifying official State or Federal agency and bureau In my opinion, the property meet Signature of commenting or other official | | al Register criteria. See c | Date Continuation sheet. Date |
| State or Federal agency and bureau | | | |
| 5. National Park Service Certifica | tion | | |
| I, hereby, certify that this property is: | _ | | |
| entered in the National Register. See continuation sheet. determined eligible for the National Register. See continuation sheet. determined not eligible for the National Register. | Beth | Surg | <u> </u> |
| removed from the National Register other, (explain:) | | ure of the Keeper | Date of Action |

| 9. Major Bibliographical References | | | | |
|--|---------------------------------------|---------------------------------------|---------------------------|---------------------------------------|
| Landmarks of New Canaan. New | Canaan: Ne | w Canaan Histo | orical Society | , 195] |
| King, Mary Louise. Interview, | , 27 Octobe | r 1988. | | |
| · · · · · · · · · · · · · · · · · · · | | | | |
| | | | | |
| | | | | |
| | | | | |
| | | | | |
| | | | | |
| | | | | |
| Previous documentation on file (NPS): | | See continuation sh | | |
| preliminary determination of individual listing (36 C | CFR 67) | Primary location of add | | |
| has been requested previously listed in the National Register | | State historic prese | | |
| previously determined eligible by the National Reg | ister | Federal agency | A ₂ | |
| designated a National Historic Landmark | | Local government | | |
| recorded by Historic American Buildings | | University Other | | |
| Survey # recorded by Historic American Engineering | • | Specify repository: | | |
| Record # | · · · · · · · · · · · · · · · · · · · | | | |
| | | · · · · · · · · · · · · · · · · · · · | | |
| 10. Geographical Data Acreage of property 2.7 | | | | |
| Acreage of property 2./ | | , | , | |
| UTM References 5 | • | | | ÷ |
| A 1 8 6 2 5 5 4 0 4 5 7 3 4 0 | В | | | |
| Zone Easting Northing | D | one Easting | Northing | . |
| | | | | |
| | . : | See continuation sl | neet | |
| Verbal Boundary Description | | • | | |
| The nominated property is description to the volume 290, page 445. | cribed at t | he New Canaan | Land Records, | |
| | | | | - |
| <i>:</i> | | | | - |
| | | See continuation sl | neet | |
| Boundary Justification | | | | · · · · · · · · · · · · · · · · · · · |
| The boundary is drawn to encor | mnagg tha 1 | and that now | noes with the | |
| house and barn. | upass the I | and that now | yoch wran and | |
| | | | - | • |
| | : | See continuation s | neet | |
| 11. Form Prepared By | | | | |
| name/title David F. Ransom, Review | | | | or |
| organization Connecticut Historica | | 20 | cember 4, 1988 | |
| street & number 59 South Prospect Street or town Hartford | LEEL | Cm | 3 566-3005 zip code _0 | 6106 |
| City Of LOWIF | | state <u>C +</u> | zip code | |

United States Department of the Interior National Park Service

National Register of Historic Places Continuation Sheet

Hanford Davenport House, New Canaan, CT

| Section | number | 7 | Page | 1 |
|---------|--------|---|------|---|
| | | | | |

south. The east elevation of the ell also has asymmetrical fenestration. (Photograph 5) The foundations of the ell are massive granite blocks, similar to those of the main section, but the sill covers are different, suggesting that the two were not built at the same time, but the cornice of the main block has been carried around the ell, tying the two sections together.

A 2-story bank barn stands northwest of the house in the 2.7-acre grounds. The barn is old, possibly as old as the house. (Photograph 6) Most of the acreage is enclosed with a rail fence whose posts have acorn finials.

The door of the east elevation leads to a small hall whose walls are on the diagonal, tapering toward the chimney, an odd arrangement. (See floor plan.) To the left, the 18' x 18'-drawing room displays an abundance of Adamesque wood carving. The window surrounds have elaborate capitals and cornices, while the fireplace mantel is covered with the familiar ellipses. The 18' x 17'-dining room is equally elaborate, but different. The fluted pilasters and diamond and elliptical motifs of its window surrounds are particularly fine. (Photographs 7, 8, 9)

The door in the south elevation opens to a stair hall, as might be expected from a 3-bay front elevation. A stairway with acorn finial on its newel rises against the west wall, also as might be expected. What is unexpected is the 12-over-12 window across which the stair climbs with a closed string. The raised paneling under the stair looks as though it could date from the 18th century. (Photograph 10) Behind the hall is a small study whose paired windows look out onto the porch. These window surrounds have classical capitals, different from the elaborate Adamesque carving in the drawing and dining rooms. (Photograph 11) At the top of the stair, the door surrounds have square corner blocks, a later 19th-century detail (Photograph 12), but the large master bedroom on the south has anoth er Adamesque mantel. Its north wall is canted, repeating the pattern of the first floor. In the wing there is a small fireplace in the Adamesque manner. (Photograph 13)

In the cellar the base of the chimney of the main block is large but not as massive as 18th-century chimney bases. The base of the ell chimney also is large, larger than anticipated from the size of the chimney visible dove the roof, but not massive. Roof framing in the attic consists of long purlins, braced, which support common rafters. The chimney brick exposed in the attic is crumbling from water damage. Roof covering is asphalt shingles over wooden shingles, while the shed roof of the ell is covered with metal (tin).

- 1. <u>Landmarks of New Canaan</u>, New Canaan: New Canaan Historical Society, 1951, p. 29.
 - 2. The slight difference in size of these two rooms is consistent with

United States Department of the Interior National Park Service

National Register of Historic Places Continuation Sheet

Hanford Davenport House, New Canaan, CT

Section number 8 Page 1

One of the anomalies is the 12-over-12 window near the stairway. The location of the stair in front of the window raises the question of whether the stairway is added, but there is no indication there ever was another stair, and it is in just the right position for the 3-bay south front elevation. The acorn finial on the newel is perhaps simply a light-hearted late-19th-century change, perhaps concommitant with the simpler window casings in the study and the square corner blocks of the doorway surrounds in the second-floor hall. The rationale for building the study, which prior to the 2-story porch was a 3-sided bay, is elusive.

Whether the ell pre-dates the main block is an unanswered question. It may have been the smithy, or part of it may have been the smithy. The juncture of the ell to the main block has an unfinished look, not in keeping with the general elegance of the house. The fact that the ell has a shed roof is another element in the puzzle. It would be interesting to know what is under the metal roof covering. If the tin is original, it would tend to date the ell in its present configuration from the mid-19th century.

The 20th-century porches have been a successful addition. Heated, they provide sunny living space on the southwest corner. The upper floor serves as a children's bedroom.

The house remained the property of the Davenport family until 1905. It is known locally as the Davenport-Green House because Nathan W. Green was the owner from 1919 to 1955.

The siting of the house at a corner location benefits rom the well-landscaped grounds. The curving gravel drive to the old barn is a positive feature. The fine architecture of the building combined with the pictorial character of the site make the property one of outstanding quality.

- 1. Landmarks of New Canaan, New Canaan: New Canaan Historical Society, 1951, p. 29.
- 2. The early presence of a smithy on the site was suggested by Mary Louise King, author of <u>Portrait of New Canaan</u>, New Canaan: New Canaan Historical Society, 1981, during an interview 27 October 1988.

United States Department of the interior National Park Service

National Register of Historic Places Continuation Sheet

| name of a veriport no | use, new canaan, | CI |
|-----------------------|------------------|----|
| Section number7 | Page2 | |

the fact that spacing of the fenestration of the east elevation is not quite the same left and right of the door. (Photograph 2)

United States Department of the InteriorNational Park Service

National Register of Historic Places Continuation Sheet

Hanford Davenport House, New Canaan, CT

Section number Photos Page _____

Photographs were taken October 3, 1988, by D.F. Ransom and B.E. Vincent. Negatives are on file at Connecticut Historical Commission

Photograph 1
General view northwest

Photograph 2
South and east elevations
View northwest

Photograph 3
West porches and south elevation
View northeast

Photograph 4
West elevation
View northeast

Photograph 5
East and north elevations
View southeast

Photograph 6
Barn
View northwest

Photograph 7
Living room
View southwest

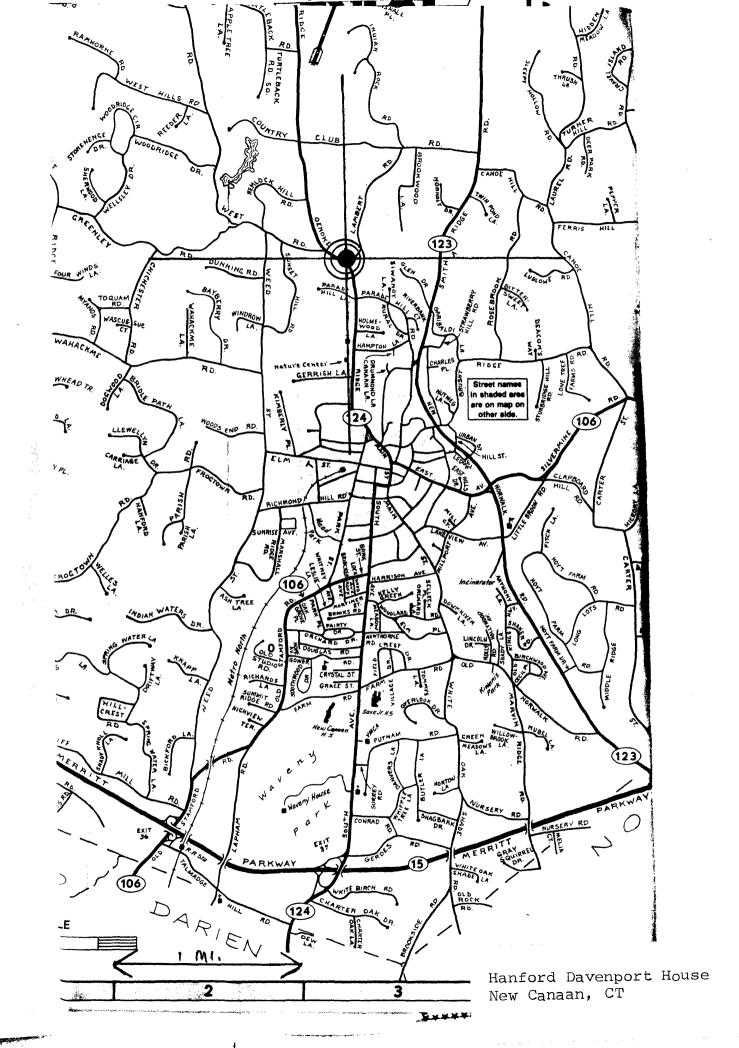
Photograph 8
Dining room
View southeast

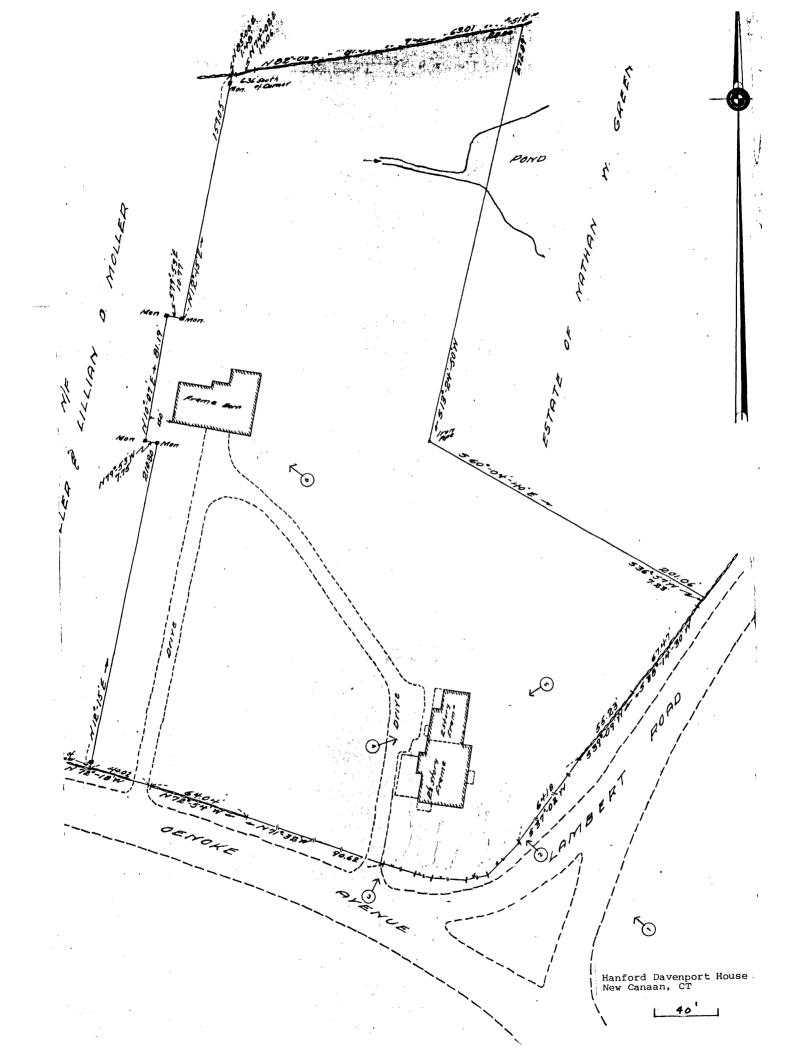
Photograph 9
Detail of Photograph 8

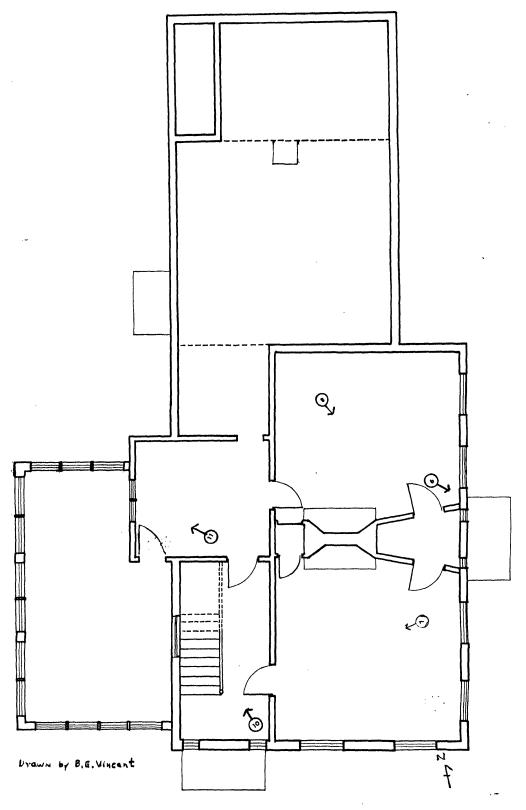
Photograph 10 Stairway View north

Photograph 11 Study View northwest Photograph 12 Second floor hall doorway Detail

Photograph 13
Wing, second floor, fireplace
View northwest







Hanford Davenport House New Canaan, CT

10'

| 8. Statement of Significance | • | - Star. S. 1 |
|--|---|---------------------------|
| Certifying official has considered the significance of this p | operty in relation to other properties: statewide locally | |
| Applicable National Register CriteriaABX | C DD | |
| Criteria Considerations (Exceptions) | C D DE DF DG | |
| Areas of Significance (enter categories from instructions) Architecture | Period of Significance C. 1820 - C. 1920 | Significant Dates C. 1820 |
| | Cultural Affiliation NA | |
| Significant Person NA | Architect/Builder Carver – Hiram Cris | sey |

State significance of property, and justify criteria, criteria considerations, and areas and periods of significance noted above.

The Hanford Davenport House is a fine example of the Federal style of architecture, noteworthy for its interior Adamesque carving. The house has developed into the 1920s with several alterations and additions whose sequence and timing are not clear but which are well scaled, with the result that the structure today presents a restrained, formal, and well-proportioned appearance.

Federal-style features of the exterior of the house, which include the coved porticos, side lights and fanlights with iron tracery, molded cornices, and pediments, are well done but of a quality not unusual for the style. It is the interior carving that is above average. The carver was Hiram Crissey (1798-1845), a local man and deacon of the church, known for his great skill in woodworking. Whether Crissey was the builder or just did the carving is not clear. How he happened to acquire his expertise is unknown. Suffice it to say that he did good work. The Annabel House and his own house, both in New Canaan, have comparable interiors by him.

According to one account, 1 the house was built by Hanford Davenport, at the time he married, on his father-in-law's land. Since it was an additional building on an existing parcel, there is no opportunity for confirmation of the event by consulting the land records. There was a prior structure of some sort on the site, that burned, but whether it was a full house or perhaps a smithy (now part of the ell?) is uncertain. The fact that as seen from the east the house has five bays with central chimney does suggest the possibility of a prior 18th-century house, destroyed by fire. Under this theorem, the Federal house was built on the foundations of, and followed the general form of, its Colonial predecessor. But if so, the chimney base probably would be more massive than it is. Also, there is no indication of a prior kitchen fireplace at the back of the central chimney, as commonly found in Colonial structures. The way in which the house developed remains uncertain.

| Current Functions (enter categories from instruct DOMESTIC/single dwelling | |
|--|--|
| | |
| | |
| Materials (enter categories from instructions) | |
| foundation granite | |
| walls shingles, wooden | |
| roof shingles, asphalt | |
| | |
| | |

Describe present and historic physical appearance.

Built c. 1820, 1 the Hanford Davenport House is located about one mile north of New Canaan Center on the east side of Oenoke Ridge (Route 124) at the corner of Lambert Road. The house is sited behind a picket fence in spacious well-landscaped grounds. (Photograph 1) The exterior displays characteristic Federal-style features, while the interior has extensive carving in the Adamesque manner. Standing on the site of an earlier building, the main block is $28\frac{1}{2}$ x 40' with a 22' x 30' ell.

There are two front elevations. The 5-bay east elevation, facing Lambert Road (see site plan), is built on massive granite-block foundations with central doorway, central second-floor Palladian window, and central chimney. The two windows on either side at both first and second floors are 12-over-12. Granite steps lead up to the coved portico which protects the door, side lights, and fanlight. A dentil course at the edge of the portico roof works well with the modillion course at the main roof line, which is carried into the raking cornices of the central dormer. A radially glazed semi-elliptical window under key block occupies the tympanum of the dormer. The door on this elevation seldom is used. (Photograph 2)

The second front elevation, facing south, has three bays of the same 12-over-12 windows with a similar portico in the left bay, under a full gable-end pediment. (Photograph 3) The portico and the iron tracery in the side lights and fanlight are more elaborate than on the east elevation. The overscaled elliptical window in the pediment has double-hung sash and its muntins are rectangular in section, suggesting that it may not be original. The door in this elevation is the one regularly used.

To the left of this door is a 2-story glazed porch. Its first floor, dating from c. 1920, has the Colonial Revival feature of round posts, while the second floor by its exposed rafter ends displays Arts-and-Crafts influence. The glazing of the porch, seen on the west elevation (Photograph 3), is three groups of three multi-paned windows in the ground floor and six pairs of two above. On this elevation, the rear 22' x 32' ell to the north is visible. It has a 2-story recessed open porch at the corner and a small central chimney. A multi-paned window has been introduced at the first floor, to light the kitchen. (Photograph 4)

In the attic of the north elevation of the main block are two quarterround radially glazed windows, balancing the large elliptical window at the