**United States Department of the Interior National Park Service** 

### National Register of Historic Places Inventory—Nomination Form

See instructions in *How to Complete National Register Forms*Type all entries—complete applicable sections

OMB	MO.	102/	-0018
EXP.	12.	31/84	],



1. Nam	ie						
historic Fic	ken's Warehous	e		·			
and/or common <sup>1</sup>	Bergen Station	Post (	Office				
2. Loca	ation						
street & number	750- <b>7</b> 66 Grand	d St <del>re</del>	et-		Ŋ	$\frac{N/A}{N}$ not for publi	cation
city, town	Jersey City		vi	cinity of	<del>vengressional district</del>	,	
state	New Jersey	code	034	county	Hudson	code	017
3. Clas	sificatio	n					
Category  district _X building(s) structure site object	Ownership  _X public private both Public Acquisiti in process being conside		Status occup _X unocc work i Accessibi _X yes: re yes: u no	upled n progress ie estricted	Present Use agriculture commercial educational entertainment government industrial military	museum park private re religious scientific transpor	esidence i c tation
4. Own	er of Pro	per	ty				
name	Arlington Ass	sociate	es				
street & number	295 Ninth Str	reet					
city, town	Jersey City		vic	cinity of	state	New Jersey	07302
5. Loca	ation of L	.ega	l Des	criptic	on		
courthouse, regis	stry of deeds, etc.	Hudso	n County	Records E	Bureau, Administrat	ion Building	
street & number		595 N	ewark Ave	enue			
city, town		Jerse	y City		state	New Jersey	
6. Repr	esentati	on i	n Exi	sting S	Surveys		
titl <b>e</b> Jersey Ci	ty Historic Si	tes In	ventory	has this pro	perty been determined el	igible? <u>X</u> ye	s no
date 1981					federal X_ stat	te county	local
depository for su	rvey records	Offic	e of New	Jersey He	ritage, CN 402,		
city, town	Trenton				state	New Jersey	08625

### 7. Description

Condition excellent good	X deteriorated	Check one unaltered _X_ altered	Check one X original s moved	ite date
fair	unexposed	antered	moved	

Describe the present and original (if known) physical appearance  ${\tt DESCRIPTION}$ 

The Ficken's Warehouse, located along Grand Street at the intersection of Harmon Street and Arlington Avenue, was erected c. 1910 in the Neo-Classical/Second Renaissance style. Prominently situated at the top of a small hill, the ornate structure is five-sided, or trapezoidal, in plan, with its principal, albeit smallest, elevation oriented toward the six-point intersection. Facing a small commercial center at the foot of the hill, the building occupies its entire lot and is the major neighborhood landmark, due to its location, style, architectural treatment, and scale. Other structures in the area are vernacular row houses or commercial buildings dating, for the most part, from the late nineteenth or early twentieth centuries.

Rising three stories, plus basement, the Ficken's Warehouse is constructed of brick laid in a stretcher bond and is trimmed with light and dark limestone. Three elaborately designed elevations are found along Grand and Harmon Streets and at their intersection. These elevations are framed by brick quoins on the first floor. The rear elevation consists of two parts, both brick, laid stretcher bond and unadorned and without fenestration.

The main entry at the corner is massed with a central doorway enframed by a flat-arched portico with paired fluted Doric columns and frieze with metopes, triglyphs, and guttae. The raised entry is reached by a series of stone steps located on three sides. The door is double leaf and is topped by an ornate fanlight. Flanking the door are two narrow windows with flat arches and exaggerated limestone keystones. The bases of the keystones have projecting central sections with guttae. The first floor is crowned by a molded belt course. A large clock with decorative stone surround similar to that on the first floor keystones is found above the entry. Topping the clock and at each end above the belt course are brick piers with decorative stone bases and capitals. Between each pier are paired second and third floor 1/1 windows containing limestone lintels, scroll keystones, and sills. The facade is topped above the third floor by a heavy corbelled brick band.

The detailing of the Grand and Harmon Street elevations is similar to that of the main facade. Both seven bays long, the elevations have dark limestone bands marking a watertable, and paired first floor windows (1/1) with fanlights, scroll keystones, brick voussoir and stone sills. The second and third floor of both elevations have paired windows separated by brick piers with limestone bases and capitals with stylized guttae detail. As on the facade, the piers run between the first floor belt course and third floor brick corbelled band. The last three bays of the elevations have first floor doorways. Those on Harmon Street and two on the Grand Street elevation have simple double-leaf entrances with wood

### 8. Significance

1400–1499 1500–1599	Areas of Significance—Carcheology-prehistoricagricultureX architectureartX commerceX communications	<u> </u>	g landscape architectur law literature military music	re religion science sculpture social/ humanitarian theater transportation other (specify)
Specific dates	c. 1910	Builder/Architect Ex	nest E. Ouaiff	

Statement of Significance (in one paragraph)

#### SIGNIFICANCE

The visually prominent Ficken's Warehouse, also known as the Bergen Station Post Office, was designed by local architect Ernest E. Quaiff in 1910. It is important as a distinctive civic/industrial example of Second Renaissance or Neo-Classical architecture; as a United States Post Office from 1910 until 1960; as a prominent landmark in the Bergen and Lafayette neighborhoods of Jersey City; and because of its association with the warehouse/storage livery operations of John H. Ficken.

The site on which the Ficken Warehouse is located was originally part of the holdings of J.V.R. Vreeland, and was platted on Vreeland's map of the Sixteenth Ward in 1876. Although records do not show the disposition of the land after Vreeland sold it, the site remained undeveloped through 1906, when it was sold by executors of the estate of Abby The building Ficken erected was intended G. Spring to John H. Ficken. from the outset to be a mixed use, postal station - warehouse operation. A description of the premises, particularly the main floor and basement, is contained in a lease executed between John H. Ficken and the Postmaster General of the United States on September 6, 1911. No structure is shown, however, on the G.M. Hopkins Atlas of Jersey City - 1909. size, sophistication of design, and complexity of construction seems to preclude its being erected, leased, and occupied within the nine calendar months of 1911 preceding the lease; hence, the supposition that the date of erection is 1910.

Ficken, born in Oldendorf, Germany, in 1840, came to the United States in 1856. He settled in Brooklyn, New York, but in 1862 he moved to Jersey City, where he secured a position at a Pullman ticket agency in the Erie Railroad Station. In 1874 he opened a livery business on Communipaw Avenue, in the old Bergen section of the city.

Even though there was major industrial development in Jersey City by the 1870s, most of it was related directly to the railroads and the port, and was thus concentrated in the lower lands along the Hudson River in the "Downtown" sector. The area where Ficken opened his business had been divided into large parcels in the early years of the nineteenth century for large "country" homes of local merchants and businessmen;

## 9. Major Bibliographical References

See continuation sheet.

10 G	eograp	hical	Data	<u> </u>		
			vala			
Acreage of no Quadrangle r	ominated prope name Jers	ey City				Quadrangle scale 1:24000
UMT Reference						
يبييا لصيليسا	7 8 5 6 0 esting	4 5 0 7 Northing	7 3 6 0	B	one Easti	Ing Northing
c L L	لبيايا			· D[	$\perp$	
E	لتبايا			F	لما لــ	
$G \sqcup J \sqcup$		سلسا		ні		
Verbal boun	dary descript	tion and ju	stification			
	ey City Tax d Street, H					f the intersection of
List all state	es and counti	es for pro	perties over	lapping state	or county	boundaries
state			code	county		code
state			code	county		code
11. F	orm Pro	epare	d Bv			
		- Pui - C		· · · · · · · · · · · · · · · · · · ·		·
name/title	Charles Wy	att				
organization	Charles Wy	att Assoc	ciates		date	February 1983
street & numb	er <sup>706–A</sup> Je	rsey Aver	nue		telephor	ne (201) 659-1878
city or town	Jersey C	ity			state	New Jersey 07302
12. St	ate Hi	storic	Pres	ervatio	n Off	icer Certification
The evaluated	significance of	f this proper	rty within the	state is:		
	national		state	X local		
665), I hereby		property for	inclusion in t	the National Re	gister and ce	eservation Act of 1966 (Public Law 89– ertify that it has been evaluated
State Historic	Preservation O	fficer signa	ture	ULISVI L	/ //   //	in for
Dep:	uty State H	istoric I	Preservati	on Officer	4	date May 1, 1984
Fortes v	to the Hallonal Fe	and the fi			5522 5522 2523	tate 6-/4-fy
Chief of Re	cistration			100		Appendix of the first of the second sections.

Continuation sheet

## United States Department of the Interior Heritage Conservation and Recreation Service

# National Register of Historic Places Inventory—Nomination Form

Ficken's Warehouse, Jersey City, Hudson County, NJ Item number



Page 1 '

#### DESCRIPTION

frames containing miniature dentil and egg and dart bands. The westernmost door on Grand Street is more ornate. Like the main entry, it has a small stone portico with flat floor, Doric columns, plain architrave and frieze with guttae, metops and triglyphs. The door has double leafs and is topped by a fanlight with decorative iron grillwork.

Crowning the main elevations is an ornate metal cornice with giant triglyphs and metopes and crown moldings.

#### Interior

The basement level is reached via a stairway along the inside of the Harmon Street elevation, near the rear of the building. It consists of a number of storage rooms with unadorned plaster walls, concrete floor, and exposed concrete beams and support columns.

The main floor of the building consists of one large room (originally the postal office) which reflects the trapezoidal shape of the exterior; the ceiling height is approximately fifteen feet. The principal entry to this floor is through the double leaf doors on the shortest wall - the truncated intersection of the Grand and Harmon Street elevations. doors are enframed by simple hardwood surrounds. With the exception of the rear walls, i.e., the two walls not on street elevations, the room is lined with dark stained wainscotting. The room is lighted by the exterior paired 1/1 windows with fanlights. A major feature of the room is the ceiling skylight (now in poor repair and covered with debris from above); it lies in a trapezoidal pattern which reflects that of the exterior walls. Along the rear wall is an operable manual rope and pulley freight elevator, and the now filled-in shaft of a smaller passenger elevator. Natural light is provided by the second/third floor atrium and rooftop skylight. Concrete-encased support columns rise through this floor from the basement to support the upper floors and roof. Scant evidence remains of the postal station operation; there are several wooden frames which suggest functional partition of the room, but no counters, grilles, or other furnishings remain.

The two upper floors are reached by stairway and elevator, and consist of concrete balconies surrounding the central atrium which penetrates both floors. These balconies are divided into storage carrels by pine frames. The atrium is topped by an irregular peaked steel and glass skylight.

## United States Department of the Interior Heritage Conservation and Recreation Service

# National Register of Historic Places Inventory—Nomination Form

Ficken's Warehouse, Jersey City,

Continuation sheet Hudson County, NJ Item number



Page 1.

#### SIGNIFICANCE

many of the residents were descendants of the original Dutch settlers of the former village of Bergen. Communipaw Avenue, then known as the Newark Plank Road, lead from Downtown and the former waterfront community of Communipaw up the hill to the ridge running north-south through Hudson County, and down the other side to the Hackensack River, thence to Newark. By the 1870s, these large estates on the uplands overlooking downtown had been platted into small building lots, and at the intersection of Grand Street, Communipaw and Arlington Avenues, a small business center developed, known colloquially as the "Junction". The site of the present Ficken warehouse appears as 14 separate lots on Vreelands's plat map of 1876.

By 1874, Ficken had expanded the scope of his business to include storage facilities, and in that year he erected his first warehouse, at the corner of Arlington Avenue and Harmon Street, on land that had also been part of the Vreeland holdings. That building was enlarged several times, and eventually included his own residential quarters.\*

In 1906 Ficken purchased a vacant site at the intersection of Harmon Street, Grand Street, and Arlington Avenue, directly opposite, across Harmon Street, his existing business complex, for the erection of the present Ficken Warehouse. By 1911 the structure was completed, and a lease for postal station facilities of the first and basement levels was negotiated with the Postmaster General. The Bergen Station Post Office then vacated the storefront facilities it had occupied for a year a block closer to the "Junction".

John Ficken died in February 1917. Records show, however, that the lease for postal facilities was renewed between Lena Ficken, his widow, and the Postmaster General in July 1921. According to the current Jersey City Postmaster, the Bergen Station Post Office was closed at the location in January 1960, by which time the building was in the ownership of Edwin Geils, son-in-law of John and Lena Ficken. At that point the entire structure reverted to storage and warehouse use. That use ceased about 1975, when listing in local directories was discontinued, and


<sup>\*</sup>Although part of this original building is extant, it has been altered through removal of detail and facing with false brick. (The Keeper of the National Register ruled in a letter of 2-24-81, that it was not eligible for inclusion in the Register.)

## United States Department of the Interior Heritage Conservation and Recreation Service

# National Register of Historic Places Inventory—Nomination Form

Ficken's Warehouse, Jersey City,

Continuation sheet Hudson County, NJ Item number 8



Page 2 '

#### SIGNIFICANCE

through abandonment and subsequent foreclosure, the structure passed into the ownership of the City of Jersey City. The City, in turn, deeded it to the Jersey City Redevelopment Agency, which was charged with trying to find a new use for it. The present owners, Arlington Associated, wish to convert the building into housing.

The Ficken's Warehouse is a locally important example of Second Renaissance/Neo-Classical architecture, and it is unusually elaborate among the large number of warehouses in Jersey City. Its distinctive architecture is enhanced by its siting in a neighborhood largely composed of small scale brick or framed rowhouses, by its positioning on an irregular, trapezoidal shaped lot which fronts on a six-point intersection, and by its location on an upland site, supplementing the already commanding presence of its architecture. Further, it fulfills the functions of visibility and design commonly associated with civic architecture rather than industrial warehouses.

Despite recent deterioration, the Ficken's Warehouse retains its qualities of fine design and workmanship. The building is an unusually elaborate warehouse, the ornateness surely prompted by the United States Department of Treasury's agreement in 1909 to lease the building as a post office. The Ficken's warehouse was erected during the tenure of James Knox Taylor, Supervising Architect of the Treasury (1897-1917), who promoted the concept that government buildings should be monumental and beautiful, representing a high standard of architectural sophistication. It is clear that the Ficken's Warehouse was designed - with a dual purpose in mind - as a functional storage area and a noteworthy public building.

### United States Department of the Interior Heritage Conservation and Recreation Service

# National Register of Historic Places Inventory—Nomination Form

Page 1

Continuation sheet

Ficken's Warehouse, Jersey City,

Hudson County, NJ | Item number 9

#### **BIBLIOGRAPHY**

Jersey City Directories (New York: James and William Gospill: 1900-1926)

Jersey Journal (Jersey City, N.J.): Issues of 2-15-17 and 2-8-33.

McLean, Alexander. History of Jersey City, New Jersey (Jersey City: Jersey City Printing Company, 1895)

Muirhead, Walter G., ed. <u>Jersey City of Today</u> (Jersey City: Frank Stevens, 1910)

#### PUBLIC DOCUMENTS

Hudson County Clerk: Hudson County Plat Map #376, Vreeland, 1876.

Hudson County Registry of Deeds, Book 941, p. 441

Book 1098, p. 509

Book 1402, p. 621

#### MAPS

1873 Combined Atlas of the State of New Jersey and County of Hudson: Philadelphia: G.M. Hopkins Co., 1873.

1887 Atlas of Jersey City. Jersey City: L.D. Fowler, 1887.

1894 Atlas of Jersey City. Jersey City: L.D. Fowler, 1894.

1909 Atlas of Hudson County. Philadelphia: G.M. Hopkins Co., 1909.

1929 Plat Book of Jersey City and Bayonne. Philadelphia, G.M. Hopkins, Co., 1929.

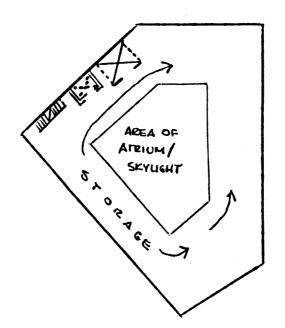
#### INTERVIEWS

Geils, E.M. (Grandson of John H. Ficken): 2-8-83 Grundy, J. Owen (City Historian, Jersey City): 2-2-83 Postmaster's Office, Jersey City: 2-8-83.

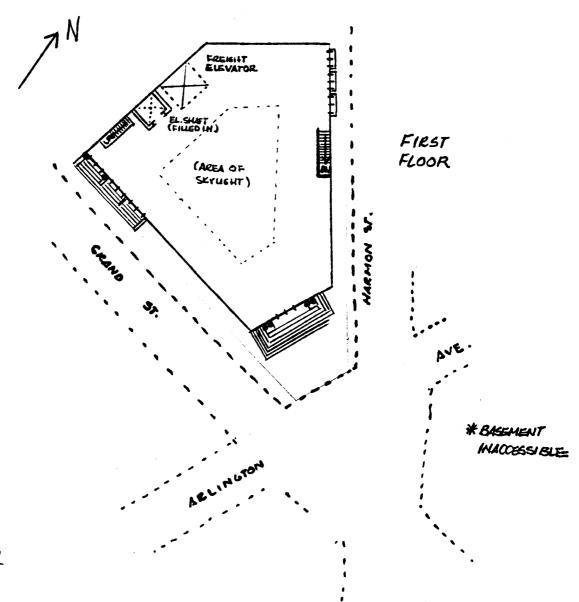
Real Estate Record & Builders Guide. Volume 84. December 29, 1909, p. 1169

(NOT TO SCALE)

FICKEN'S WAREHOUSE JERSEY CITY HUDSON COUNTY, NEW JERSEY



2ND/3RD FLOORS



CW 2/83

