
NPS Form 10-900 (Oct. 1990)

United States Department of the Interior National Park Service

National Register of Historic Places Registration Form



This form is for use in nominating or requesting determinations for individual properties and districts. See instructions in *How to Complete the National Register of Historic Places Registration Form* (National Register Bulletin 16A). Complete each item by marking "x" in the appropriate box or by entering the information requested. If an item does not apply to the property being documented, enter "N/A" for "not applicable." For functions, architectural classification, materials, and areas of significance, enter only categories and subcategories from the instructions. Place additional entries and narrative items on continuation sheets (NPS Form 10-900a). Use a typewriter, word processor, or computer, to complete all items.

1. Name of Property	
historic name Irvington Historic District	
other names/site number N/A	
2. Location	
CSX railroad on the north, Third Street on the east, C street & number south, and the rear property line on the west.	
city or townIrvington	🗆 vicinity N/A
state Kentucky code KY county Breckinridge code 02	27 zip code <u>40146</u>
3. State/Federal Agency Certification	
□ request for determination of eligibility meets the documentation standards for registering properties in the Historic Places and meets the procedural and professional requirements set forth in 36 CFR Part 60. In more independent of the National Register criteria. I recommend that this property be considered an antionally □ statewide ★ locally. (□ See continuation sheet for additional comments.) □ David L. Morgan, SHPO and □ Executive Director □ □ □ □ □ □ □ Signature of certifying official/Title □ Date ■ Kentucky Heritage Council/State Historic Preservation Office State of Federal agency and bureau	ny opinion, the property
In my opinion, the property meets does not meet the National Register criteria. (See continuation comments.)	on sheet for additional
Signature of certifying official/Title Date	
State or Federal agency and bureau	
date of Federal agency and serious	
4. National Park Service Certification	
hereby certify that the property is: Signature of the Keeper	Date of Action
✓ entered in the National Register. ☐ See continuation sheet.	6 kg/98
determined eligible for the National Register See continuation sheet.	,
determined not eligible for the National Register.	
removed from the National Register.	
other, (explain:)	

Breckinridge Co., KY County and State

5. Classification				
Ownership of Property (Check as many boxes as apply)	Category of Property (Check only one box)	Number of R (Do not include p	esources within Propert previously listed resources in the	y e count.)
□ private	☐ building(s)	Contributing	Noncontributing	
D public-local	⊠ district	20	14	buildings
□ public-State□ public-Federal	☐ site ☐ structure	3	1	
·	☐ object	12		structures
		35	15	Total
Name of related multiple p (Enter "N/A" if property is not part	roperty listing of a multiple property listing.)	Number of c	ontributing resources pr al Register	eviously listed
N/A		N/A		•
6. Function or Use				
Historic Functions (Enter categories from instructions)		Current Function (Enter categories from	· · · · =	· · · · · · · · · · · · · · · · · · ·
COMMERCE/TRADE/depar	tment store	COMMERCE/TR	ADE/department stor	e
COMMERCE/TRADE/speci	alty store	COMMERCE/TR	ADE/specialty store	
COMMERCE/TRADE/finan	cial institution	COMMERCE/TR	ADE/business	
GOVERNMENT/post offi	ce	***************************************		
TRANSPORTATION/road	related	···		
COMMERCE/TRADE/busin	ess	· · · · · · · · · · · · · · · · · · ·	····	
INDUSTRY/PROCESSING/	EXTRACTION/manufacturin	g facility		
	related			
7. Description				
Architectural Classification (Enter categories from instructions)	•	Materials (Enter categories fro	om instructions)	
Late 19th and Early	20th Century American	foundation BRIG	CK	
Movements: Commercia	l Style	wallsBRIG	CK	
		SYNT	THETICS: VINYL	
	_ "	roofASPI	HALT	. • ,
		otherSTO	NE: LIMESTONE	

Narrative Description (Describe the historic and current condition of the property on one or more continuation sheets.)

County and State

8. St	atement of Significance		
(Mark	cable National Register Criteria "x" in one or more boxes for the criteria qualifying the property tional Register listing.)		Areas of Significance (Enter categories from instructions)
IOT INA	nonal negister listing.)		Community Planning and Development
A K	Property is associated with events that have made		
	a significant contribution to the broad patterns of		
	our history.		t t
□В	Property is associated with the lives of persons		
	significant in our past.		
□ C	Property embodies the distinctive characteristics		
	of a type, period, or method of construction or represents the work of a master, or possesses		
	high artistic values, or represents a significant and		
	distinguishable entity whose components lack		Period of Significance
	individual distinction.		1888-1940
	•		1000-1740
\Box D	Property has yielded, or is likely to yield,		
	information important in prehistory or history.		
			•
	ria Considerations		Significant Dates
(Mark	"x" in all the boxes that apply.)		1888
Prope	erty is:		
Tope	Sity is.		1889
□·A	owned by a religious institution or used for		1940
	religious purposes.		
			Significant Person
	removed from its original location.		(Complete if Criterion B is marked above)
_ :			N/A
ΠС	a birthplace or grave.		and the second s
\Box n	a cemetery.		Cultural Affiliation
ט ט	a centerery.	• • •	N/A
□ E	a reconstructed building, object, or structure.		1971
⊔F	a commemorative property.		
	less than 50 years of age or achieved significance		Architect/Builder
U G	within the past 50 years.		Unknown
	William the past of years.		Olikilowii
Narra	ative Statement of Significance		
(Expla	in the significance of the property on one or more continuation she	eets.)	·
9. M	ajor Bibliographical References		
Biblio	ography he books, articles, and other sources used in preparing this form of	on one	or more continuation sheets)
•	- 10.7	017 0116	Primary location of additional data:
	lous documentation on file (NPS):		•
L	preliminary determination of individual listing (36		State Historic Preservation Office
Г	CFR 67) has been requested previously listed in the National Register		☐ Other State agency☐ Federal agency
	previously determined eligible by the National		☐ Local government
ليا	Register		☐ University
П	designated a National Historic Landmark		☐ Other
	recorded by Historic American Buildings Survey		Name of repository:
_	#		Kentucky Heritage Council State Historic Preservation Office
	recorded by Historic American Engineering		
	Record #		300 Washington Street Frankfort, KY 40601

Irvington Historic District	Breckinriage Co., Ki
Name of Property	County and State
10. Geographical Data	
Acreage of Property 12.64 acres	
UTM References (Place additional UTM references on a continuation sheet.)	
1 16 561271210 41191301010 Zone Easting Northing	3 1 6 5 6 2 9 6 0 4 1 9 2 6 1 0 Zone Easting Northing
2 1 1 6 1 5 6 1 3 1 1 8 1 0 1 4 1 1 9 1 2 7 1 2 1 0	4 1 16 5 6 12 9 10 10 4 11 9 12 6 11 10 See continuation sheet
Verbal Boundary Description (Describe the boundaries of the property on a continuation sheet.)	
Boundary Justification (Explain why the boundaries were selected on a continuation sheet.)	nting the second of the second
11. Form Prepared By	
name/titleDonna G. Logsdon, Historic Preservation	on Consultant
	date
street & number P.O. Box 177	telephone (502) 528-4698
city or town Hardyville	state Kentucky zip code 42746-0177
Additional Documentation	
Submit the following items with the completed form:	
Continuation Sheets	
Maps	
A USGS map (7.5 or 15 minute series) indicating the p	property's location.
A Sketch map for historic districts and properties having	ng large acreage or numerous resources.
Photographs	
Representative black and white photographs of the p	roperty.
Additional items (Check with the SHPO or FPO for any additional items)	
Property Owner	
(Complete this item at the request of SHPO or FPO.)	
name	
street & number	telephone
city or town	state zip code

Paperwork Reduction Act Statement: This information is being collected for applications to the National Register of Historic Places to nominate properties for listing or determine eligibility for listing, to list properties, and to amend existing listings. Response to this request is required to obtain a benefit in accordance with the National Historic Preservation Act, as amended (16 U.S.C. 470 et seq.).

Estimated Burden Statement: Public reporting burden for this form is estimated to average 18.1 hours per response including time for reviewing Instructions, gathering and maintaining data, and completing and reviewing the form. Direct comments regarding this burden estimate or any aspect of this form to the Chief, Administrative Services Division, National Park Service, P.O. Box 37127, Washington, DC 20013-7127; and the Office of Management and Budget, Paperwork Reductions Projects (1024-0018), Washington, DC 20503.

National Register of Historic Places Continuation Sheet

	Section	number		Page	1
--	---------	--------	--	------	---

Irvington Historic District Bre

Breckinridge County, Kentucky

7. continued

Materials

foundation: CONCRETE walls: METAL-Aluminum

CONCRETE

WOOD-Weatherboard

WOOD-Plywood/particle board

roof: Other: clay

Narrative Description

The Irvington Historic District is composed of 30 properties which is comprised of 18 primary commercial buildings, two secondary buildings, twelve structures, and three sites that are contributing to the district. The overall historic character of the district is strong despite the ten primary commercial buildings, four secondary buildings and one site that are non-contributing. Buildings designated as noncontributing have been are either altered to the extent that their historic shape and fabric are no longer visible or are less than 50 years old. The non-contributing site is the location where a building was removed within the last fifty years. The total number of buildings in this district is 34 with 12 structures and four sites. Except for the fourteen buildings and one site that are non-contributing, the district still has much of the same appearance as it did at the end of the period of significance, in 1940.

Irvington's commercial district is primarily comprised of one- and two-story brick buildings constructed between the late-1800s through the mid-1900s on long narrow lots. Those buildings built after 1940 were not considered to be historically significant, and therefore do not contribute to the historic character of the district. The district covers 12.64 acres.

Irvington's Historic District Boundaries

The Irvington Historic District, in general, covers part of six blocks located on the east and west sides of State Route 79, one of the major transportation routes in Breckinridge County, Kentucky. Specifically, the southern boundary of the historic district begins along the alley between Walnut and

National Register of Historic Places Continuation Sheet

	Section	number		Page	2
--	---------	--------	--	------	---

Irvington Historic District Breckinridge County, Kentucky

Caroline Street on the west side of U.S. Route 79, otherwise known as North First Street. Traveling northward, the district includes all of the properties on the west side and the first property just south of Caroline Street on the east side. The boundary continues northward to include the first lot on the west side of North First Street and widens out to include two lots on the east side just north of Caroline Street until it reaches the CSX railroad. At this junction, the northern boundary splits and runs parallel to the railroad including the Train Depot and Coal Tipple on the east, between First and Third Streets, and the Community Milling Company on the west, near Woodlawn Avenue. The area within the present historic district boundary includes all of the properties originally platted in 1889. This cohesive group of buildings represents the period of significance from 1888 to 1940.

Building Characteristics

The Irvington Historic District is the most cohesive group of early commercial buildings that formed one of Breckinridge County's most prosperous railroad towns that continues to thrive today. Of the 30 properties in the district, there are 18 primary commercial buildings, two commercial secondary buildings, twelve structures, and three sites that are contributing to the district. Of the 18 contributing principal buildings, 14, or 78%, date between 1898 and 1920; and 4, or 22%, date between 1921 and 1940, the end of the period of significance. Most of the contributing buildings are primarily one— and two-story brick commercial buildings with flat or low sloping roofs behind parapet walls on long narrow lots facing North First Street.

The majority of these buildings have remained intact for over 80 years and are exemplified by the fact that this cohesive commercial buildings turn-of-the-century collection of reflects elements from a variety of styles based on commercial architecture. The most common elements found throughout this historic district include large storefront windows and a recessed entry on the ground floor and stone lintels and sills accentuate the tall narrow windows on the upper floors. Awnings or canopies extend over the brick and concrete sidewalk sheltering pedestrians from the elements. A flat or stepped parapet wall is often enhanced by corbeling or Amidst these prominent commercial rectangular brick insets. buildings is a small wood-frame commercial building

National Register of Historic Places Continuation Sheet

Section number Page .	3
-----------------------	---

Irvington Historic District Breckinridge County, Kentucky

which has remained intact dating from 1900.

A few buildings that deviate from the traditional commercial appearance of row buildings include Irvington's Train Depot (BC-42) # 23; the Coal Tipple (BC-43) # 24; and the Community Milling Company (BC-44) # 30. These three major building complexes, situated along the railroad track, reflect the reasons why Irvington has continued to prosper as a railroad town.

There are ten primary commercial buildings, four secondary commercial buildings, and one site that are non-contributing. Five historic buildings, constructed during the period of significance, have been altered to the extent their original materials and character-defining features are no longer visible, therefore rendering them non-contributing. Nine of the buildings, built after the historic period 1940, were not considered to be historically significant and therefore do not contribute to the historic district. The site categorized as non-contributing had a building on it at one time that was removed within the last 50 years. Therefore, this site was not old enough to qualify as a historically significant site.

The total number of buildings in this 12.64 acre district is 34 with 12 structures and four sites. Although there are only 14 buildings and one site that are considered non-contributing to the districts' sense of place and time, this district is distinguished from other railroad towns in Breckinridge County by the high density of closely related commercial buildings and their close proximity to two major transportation routes, state Route 79 and the CSX railroad; materials such as brick, concrete and wood; the workmanship displayed in the details including brick corbeling and brick insets in the parapet walls, as well as stone sills and lintels; their association to each other, and the feeling they convey as a cohesive unit representing the period of significance from 1888 to 1940.

Early Town Planning - 1888

Between 1888 and 1889, Irvington, originally established as Merino in 1885, was laid out by railroad company surveyors on 315 acres of farmland that was purchased by two area businessmen, Robert Morris Jolly, a local tobacconist and merchant, and Edgar L. Bennett, architect and contractor, who anticipated the route of the Louisville, St. Louis & Texas

National Register of Historic Places Continuation Sheet

Section	number	7	Page	4
36611011	HAHHDEL		rayc	

Irvington Historic District Breckinridge County, Kentucky

Railroad at this site. Renamed Irvington in 1888 (Rennick, 50), this incorporated town covers approximately three square miles and as of 1992, its population numbered 1,200 (City, 1).

One of the earliest town plat maps of Irvington, dated January 18, 1889, is recorded in the Clerks office in Hardinsburg Kentucky (Thompson, 47). Covering 155 acres, it shows 32 blocks laid out in a grid pattern with eight east-west streets and five north-south streets. The Louisville, St. Louis and Texas railroad track divides the town in half with 17 blocks located to the north of the railroad and 15 blocks to the south. Almost every block was divided into 20 long narrow lots measuring 40 feet wide and 160 feet long. The main streets were 60 feet wide and alleys within each block were 18 feet wide. Grand Avenue formed the southern boundary, Arch Street on the north, Woodlawn on the west, including Elk Grove Park, and Fourth Street on the east. See Figure 1.

Several town expansions occured over the years beginning in 1903, when Lon B. Moremen and Jesse M. Herndon surveyed the area bounded by Pearl and College Streets, the Brandenburg Road, and the railroad; known as the Moremen-Herndon addition. The Black Diamond addition to town was surveyed in 1908 and the Akers, Bandy Court, and College additions in 1910. Percy L. Kasey and Gilbert O. Haynes laid out the Orchard Heights addition in 1946 (Bolin).

By 1947, the city limits were almost square covering just over 228 acres according to the State Highway Planning Survey map. See Figure 2. The boundaries on the north and west expanded according to the 1953 U.S.G.S. map. As of 1993, this 475 acre area remains the same. See Figure 3.

In comparision with the 1889 map, current property identification maps show some of the lots doubled in width with approximately 10 lots per block. Also, several of the lots facing North First Street have been turned 90 degrees and are now perpendicular to the street, reflecting town planning that is consistent with most cities. Some of the alleys remain intact providing access from the main streets to the rear of the property. See Figure 4.

National Register of Historic Places Continuation Sheet

Section number	·	Page	5
----------------	---	------	---

Irvington Historic District

Breckinridge County, Kentucky

Commercial Buildings

Historically, the downtown commercial district lined the east and west sides of North First Street between Walnut Street and the railroad track. Over the years, several commercial buildings have vanished from the north end of the district on the west side of North First Street. Physical changes also occurred to existing buildings in the district during the 1960s when the City Hall and Fire Department were constructed. Some buildings were torn down while others were covered with new materials altering their original appearance.

One wood-frame commercial building that survives today in this commercial district on North First Street is Dot's Infant Wear (BC-31) # 9. Built circa 1900, it reflects the appearance of an early commercial style with its front entry porch covered by a canopy supported by square wood columns. A tall, flat parapet wall hides the gabled roof beyond, a feature typical on many early commercial buildings.

Two early brick buildings, also dating from 1900, are the Holt Building (BC-40) # 20 and Paynes Barbershop (BC-41) # 21. These two small narrow one-story brick buildings have only one window and a single entry door on the front facade and a tall parapet wall. This modest building plan type reflects a minimal commercial design typically found in small towns.

The majority of commercial buildings within the district expanded on this plan type to include a second floor, one or two ground floor entries and several large storefront windows. Examples dating from 1914 are the N. Gardner Building (BC-26) # 2, Tobins Dry Goods (BC-27) # 3, Irvington Hardware & Implement Co. (BC-32) # 10, the Irvington Post Office (BC-33) # 11, E.D.F. Alexander Building (BC-36) # 14, and Powell Services (BC-37) # 17. These buildings remain intact and are excellent examples of Irvington's Historic District.

Integrity

The Irvington Historic District is being considered for nomination under National Register Criterion A in the area of Community Planning and Development. The district has been identified as an area that conveys a strong sense of its historic environment through its historic buildings, structures, and sites. It reveals much information about the

National Register of Historic Places Continuation Sheet

Section	number	7	Page	6
000.0	110111001		. ~5.	

Irvington Historic District Breckinridge County, Kentucky

development of the town from its earliest days to 1940 when the last historic building in the district was constructed. It has been determined that the integrity of location, setting, design, and association are the most important aspects of integrity necessary to convey the historic significance of this district.

The integrity of the district's 30 properties, as determined by the criteria outlined below, is fairly high. Twenty-one, or 70 percent, are considered contributing properties. Of the nine non-contributing properties, only four were constructed after the period of significance, 1940. One non-contributing site is now a vacant lot where a building stood until it was demolished within the last fifty years.

All of the historic buildings in the district have integrity of location and setting. Their setting provides an accurate picture of the historic character of the town with streets lined with rows of brick buildings fronted with brick and concrete sidewalks and a few trees.

Integrity of design in this district will exist for a building when it has retained the original building form, architectural details, and fenestration. Additions that use similar materials, are in scale with the original structure, and are compatible in design and character with the original building form, also allow a building to retain its contributing status. Buildings will have an integrity of association when they possess integrity of setting, location and design.

All 28 principal historic commercial buildings, six secondary buildings, 12 structures and four sites in the district have been reviewed using the criteria outlined below for evaluating registration requirements.

Alterations

Common alterations to historic buildings generally fall into four categories: alterations to the exterior fabric including original wood siding or brick covered with vinyl or aluminum siding, or other non-historic materials; alterations to original window and/or door openings including the installation of new windows, infilling existing openings, or making new openings in the exterior walls; canopy or porch alterations involving the replacement of original elements

National Register of Historic Places Continuation Sheet

Section number — 7 Page — 7	
-----------------------------	--

Irvington Historic District Breckinridge County, Kentucky

such as columns, new canopy materials, enclosing an open porch, or complete removal of the feature; and additions to the buildings keeping in scale and using similar materials with the principal building. In Irvington, for buildings significant in terms of Criterion A, it has been determined that changes can generally exist in two or possibly even three of the four categories outlined above without compromising the overall integrity of design for the building. Examples of individual buildings displaying changes within the four categories are discussed below.

Commercial Buildings

Of the thirty-four buildings in the district, 20, or 58 percent have been designated contributing because they possess a high degree of integrity. These buildings have remained virtually intact in regard to location, setting, design and association. Of the twenty contributing buildings, 10, or 50 percent, have little or no changes; 7, or 35 percent, have changes in two categories; and 3, or 15 percent, have changes in three categories while still contributing to the district. The following are examples of buildings displaying each of the four categories.

Two buildings retaining the highest degree of integrity in the district are the Irvington Motor Company (BC-35) # 13 and the Irvington Train Depot (BC-42) # 23. The Irvington Motor Company is a one-story brick building with large storefront windows, a recessed front entry and side garage door. Although several windows have been boarded up, the building retains all of its original character defining features including the corbelled brick parapet wall along the front facade.

Except for the absence of the wood loading dock, the Irvington Train Depot appears as it was constructed in 1924. Built of plain faced concrete block, formed stone concrete blocks accent the multi-light wood windows. Large horizontal rolling wood doors have divided light transoms above and two stone chimneys pierce the clay tile roof.

Although the roof has suffered some deterioration, plans have been made for reroofing this building using similar tiles salvaged from the Stephensport Train Depot that was demolished.

National Register of Historic Places Continuation Sheet

Section number <u>7</u> Page <u>8</u>

Irvington Historic District Breckinridge County, Kentucky

The E.H. Shelman Bank Building (BC-34) # 1, built in 1898, is the oldest building in the district and displays only one change. Historically, the canopy was supported by turned wood or square wood columns. Replacing deteriorated wood columns with pipe columns is a common alteration in the district and does not compromise the integrity of design since several buildings in the district have incorporated this change and the columns can be replaced in the future.

An example of a building with two changes is seen in the wood-frame commercial building, Dot's Infant Wear (BC-31) # 9. This one-story building has retained the front entry porch covered by a canopy and supported by square wood columns. A tall, flat parapet wall hides the gabled roof beyond, typical of many of the early commercial buildings. Although the weatherboards have been covered with vinyl siding and the storefront windows have been replaced with new glass, these alterations are common and do not compromise the integrity of design. Vinyl or aluminum siding is an acceptable alteration if it is similar in width to the original. This alteration is popular because owners view it as relieving the need for ongoing painting and it does not detract from the buildings' historical significance since the main structure is still visible.

Only five buildings, built during the period of significance, were considered non-contributing due to changes altering the exterior to the extent that the original form and materials were no longer visible.

One example is the Hotel Irvington # 6. Originally constructed as a two-story brick building, concrete steps extended across the front of the building providing public access. In the 1960s, the second floor was removed and the building was completely covered with aluminum siding. The roof line was altered from a low sloping roof behind a parapet wall to a front gabled asphalt shingle roof. This building has been altered to the extent that the original building form, materials and fenestration are no longer visible, thus rendering it no longer contributing.

National Register of Historic Places Continuation Sheet

Section number	Page9	•

Irvington Historic District Breckinridge County, Kentucky

List of Resources

					<u></u>											
		OV	NTO	۷N	IRV	[NG	ON					-				
Code	Address	st	orie	es		Mat	er:	ials	5			Alt	ter	Date	Eva	al.
		1	1.5	2	2.5	WD	BR	BV	ST	СВ	PC	Y	N		С	NC
1	N. FIRST STREET	X					X						х	1898	1	
2	N. FIRST STREET			X			X						x	1914	1	
3	N. FIRST STREET			x			х						х	1914	1	
`4	N. FIRST STREET	X					х						x	c1914	1	
5	224 N. FIRST ST.	Х					х					х		c1920		1
6	N. FIRST STREET	х							-	х		x		c1920		1
7	211 N. FIRST ST.	x							х				х	1964		2
8	N. FIRST STREET		V	A	Ċ	A	N	Т		L '	0	T		1966		1
9	202 N. FIRST ST.	х				х							x	c1900	1	
10	N. FIRST STREET			x			х						x	1914	1	
11	N. FIRST STREET		х				x						X	1914	1	
12	N. FIRST STREET	x				-,. ·		х	1	х	1	1	x	1974		1
13	N. FIRST STREET	х					x						Х	1922	1	
14	N. FIRST STREET			x			х						x	1914	1	
15	203-205 N.FIRST ST.	x						х		х		x		c1920		.2.
16	207 N. FIRST STREET	x						Х		х	1	x		c1920		1
17	209-211 N.FIRST ST.			x			х						х	1914	1	1

WD=WOOD, BR=BRICK, BV= BRICK VENEER, ST=STONE, CB=CONCRETE BLOCK, PC=POURED CONCRETE; Y=YES, N=NO; C=CONTRIBUTING, NC=NON-CONTRIBUTING

National Register of Historic Places Continuation Sheet

Section number	7	Page	10
----------------	---	------	----

Irvington Historic District

Breckinridge County, Kentucky

List of Resources

																
	DOWNTOWN IRVINGTON															
Code	Address	St	Stories Materials					Al	ter	Date	Eva	11.				
		1	1.5	2	2.5	WD	BR	вv	ST	СВ	PC	Y	N		С	NC
18	215-217 N.FIRST ST.			X			Х					-	X	1940	1	
19	N. FIRST STREET		Х			-	Х					x		1925	1	
20	N. FIRST STREET	X					х						х	c1900	1	
21	N. FIRST STREET	X					х			,		;·.	x	c1900	1	
22	N. FIRST STREET	Х						х		х			x	1960s		1
23	RAILROAD	x								x	·		x	1924	1	1
24	205 E.CAROLINE ST.				· X						Х		x	1920s	4	
25	E. CAROLINE STREET	X			X	X							х	1920s	1	1
26	RAILROAD		v	A	С	A	N	Т		L	0	T	x	1800s	1	
27	RAILROAD	х											X	1970s		1
28 _	RAILROAD		V	A	C	A	N	T		L.	0	Т	х	1800s	1 .	
29	RAILROAD		v	A	С	A	N	T		L	0	т	x	1800s	1	
30	205 W.KENTUCKY ST.			х	х	х							X	1919	12	1

WD=WOOD, BR=BRICK, BV= BRICK VENEER, ST=STONE, CB=CONCRETE BLOCK, PC=POURED CONCRETE; Y=YES, N=NO; C=CONTRIBUTING, NC=NON-CONTRIBUTING

National Register of Historic Places Continuation Sheet

Section n	umber	8	Page	1
-----------	-------	---	------	---

Irvington Historic District Breckinridge County, Kentucky

8. Statement of Significance

The Irvington Historic District meets National Register Criterion A and is significant within the area of Community Planning and Development because it reveals the gradual trends of changes in patterns of siting, building types and styles, of the only surviving railroad around one Breckinridge County. A number of key events affected the town's history including the formation of the county in 1799; the establishment of Merino as the post office in 1885; the construction of the railroad between 1887 and 1888; the purchase of land by Robert M. Jolly and Edgar L. Bennett for the development of the town between 1888 and 1889; the town plat recorded in 1889; the first expansion of town in 1903 known as the Moremen-Herndon addition; and additions to the town in 1908 and 1910. These key events will be discussed as part of the historic context "The Planning and Development of Irvington: 1888-1940."

This district was evaluated within seven sub-themes: Transportation, Agriculture and Commerce in Irvington. These sub-themes were developed as part of a survey project of the commercial district completed in 1997. They are included in the "Irvington Historic Resources Survey and National Register Nomination Survey Summary Report" on file at the Kentucky Heritage Council office in Frankfort, Kentucky.

The Irvington Historic District consists of an important group of historic commercial properties that date from the late-1800s. These buildings, together with the matrix of streets, alleys, and lots on which they are located, provide an excellent picture of the development of Irvington from 1889, the date of the earliest town plat, to 1940, when the last historic building in the district was constructed. In terms of Criterion A, it is significant in the area of Community Planning and Development for the excellent way the streets, lots, and buildings in the district provide evidence of how Irvington grew from a tiny early 19th century settlement into a small 20th century railroad town that continues to prosper.

The buildings, sites and structures in their setting are extremely significant in the history and development of Irvington and Breckinridge County. They also provide excellent documentation and valuable comparisons to the eight Irvington Historic District Breckinridge County, Kentucky

National Register of Historic Places Continuation Sheet

Section	number	8	Page	2
CCCCCC	Harribori		, ugo	

Irvington Historic District Breckinridge County, Kentucky

other railroad towns which developed in Breckinridge County during the same time period. Common elements for the establishment of railroad towns in Breckinridge County include: a railroad stop with a building used as a passenger station or freight depot; the development of the town plan in relationship to the railroad; and the construction of commercial and residential buildings as a direct result of the railroad. The following elements were used to compare Irvington with eight other railroad towns in Breckinridge County: the development of the town plan based on a grid, linear or radial street pattern; a cohesive group of commercial and residential buildings; visual evidence of a train depot or freight station; and the continued viability of the town despite adverse conditions such as fires and floods.

Railroad Towns in Breckinridge County

The Planning and Development of Irvington from 1888 through 1940 is the best framework for discussing the significance of Irvington's diverse but key group of commercial resources in relationship to the railroad, streets, alleys, and lots on which they are located. The juxtaposition of these buildings, structures and sites in this setting and their close proximity to the railroad are extremely significant in the history and development of Irvington and Breckinridge County.

The railroad, which meanders in the east-west direction the northern half approximately miles across 41 Breckinridge County, slices through Cloverport on the west and travels through seven other towns until it passes through Irvington on the east. Following the curve of the Ohio River and a portion of State Route 144 on the northern edge of the county, it passes through Holt and Addison until it reaches Stephensport where it shoots southeast to Sample and then onto Mystic. Traveling along State Route 86 to Lodiburg and State Route 261 to Webster, the railroad bends south of State Route 477 to Irvington, passing through the northern edge of the commercial district before it exists Breckinridge County and enters Meade County.

Beginning with milepost 48.8 in Irvington and ending with milepost 74 in Cloverport (Breckinridge, 119), the distance between these railroad towns range between one and twelve miles. Of the nine railroad towns in the county, six towns were much smaller in area, population, and number of buildings

National Register of Historic Places Continuation Sheet

Section	number	8	Page	3
---------	--------	---	------	---

Irvington Historic District Breckinridge County, Kentucky

in relationship to Irvington. They are Holt, Addison, Sample, Mystic, Lodiburg, Webster. These towns are characterized by a linear street pattern that ran parallel to the railroad tracks with at least one building to accommodate freight, passengers, and mail delivery. Historically, a general store was built adjacent to the railroad that served as a train stop, shopping center and gathering place for the community. Although physical evidence of buildings related to the railroad was found in most towns, the only reminder of Holt's depot, at milepost 68.7, is a deep well that was installed by the railroad company in 1926 (Communities, 68-69). Addison, located a milepost 67.6, began with a general store and distillery. When the Corps of Engineers constructed a lock and dam to cross the Ohio River from Addison to Indiana during the 1920s, population and buildings increased. fire destroyed the general store and after 1970, the town dwindled when the dam was destroyed and moved to Cannelton. Today, only 10 worker houses, constructed for the employees of the dam, the Addison Pump Station, a few deteriorated woodframe buildings and the Addison Home, which now marks the location of the railroad station (Communities, 69), remain as evidence of this railroad town.

Sample, settled by Colonel Hardin in 1780, was known as Chicken Bristle in the late-1800s because the railroad men brought their chickens to fight there (Thompson, 51-53). Historically, a freight house and station crew where located here at milepost 61.7 (Breckinridge, 119). Today, a single railroad caution light serves as the only reminder of the railroad stop as well as a few trailers and a small logging operation that are still visible on this landscape of silos, tilled fields, cattle and two-story barns.

Mystic, situated on State Route 86 at milepost 58.8, saw six passenger trains run through town daily, with only four making regular stops to pick up passengers. There was a post office, rock quarry and store located here as well as a freight station with a ticket and telegraph office. A water tank near the freight station was used by the steam engines. The decline of Mystic is attributed to the closing of the train stop on March 22, 1937 (Breckinridge, 199) and was further compounded by the freight station being moved off the railroad property to a farm nearby to be used as a corn crib. Also, a store was vandalized and later burned and the post office closed in 1966 (Basham). Today, a deteriorated log pole structure that

National Register of Historic Places Continuation Sheet

Section numb	er <u>'8</u>	Page	4
--------------	--------------	------	---

Irvington Historic District Breckinridge County, Kentucky

served as the train depot and a building foundation on the opposite side of the road, are the only visible signs of this town.

Lodiburg, situated on State Route 261 at milepost 56.2, was an early lumber shipping point. Closing on December 11, 1936, (Breckinridge, 119) this railroad town now consists of a railroad bridge overpass surrounded by a few wood-frame residences. One old deteriorated home and the foundation of another building remain adjacent to the railroad tracks, providing possible evidence of the old train depot. Since the post office closed in recent years, only a few barns and trailers are now visible.

Webster, located at the intersection of State Route 477 and State Route 261 at milepost 52.1, is a town with only a few two-story wood-frame residences remaining on both sides of the highway. One-story wood-frame T-plan residences with front porches and metal roofs are predominantly seen in this community. Although the train stop closed on July 12, 1937, (Breckinridge, 119) and the depot has vanished, only one one-story concrete block commercial building remains in the vicinity that was once occupied by the post office.

In retrospect, only two towns, Cloverport and Stephensport, closely compare with Irvington. Similarities exist in their early town development plan based on a grid street pattern; a cohesive group of historic commercial and residential buildings, dating from the late-1800s, that reflect the development of a town in relationship to the railroad; railroad tracks that are intact and visible; a dense population; and continuance to thrive despite adversities such as fires, floods, and the decline of the railroad.

In comparison with Irvington, Cloverport was established by the Kentucky legislature in January 1828 (Rennick, 62) and had a population of 3,000 by 1879 (Breckinridge, 56). Established as a railroad town in 1887, railroad shops employed between 150 and 200 men from 1892 until 1929 (Thompson, 29). Initially Cloverport developed as a river port and by the 1920s, the population almost reached 4,000 (Osinski). At one time there were two wharfs, factories, tobacco warehouses, wagon works, blacksmith shops, livery stables, drug stores, saloons, wood yards, brick yards and railroad shops employing 125 men ("Looking," 12c). The decline of Cloverport was compounded by

National Register of Historic Places Continuation Sheet

Section number	88	Page	5
----------------	----	------	---

Irvington Historic District Breckinridge County, Kentucky

the fire in 1901 that destroyed most of buildings in town creating the eventual loss of businesses and the devastation brought on by the Great Depression (Thompson, 29).

Today, State Route 60 slices through a portion of Cloverports' commercial and residential historic district. The commercial district is comprised of a cohesive group of one-and-a-half-story wood-frame and brick buildings interspersed with several churches, a variety store, a lumber company, and a few recent brick homes. Although Cloverport's train depot no longer exists, the freight station, located adjacent to the railroad tracks, is similar in design and materials as Irvington's train depot, except that it is smaller.

The other railroad town that is similar to Irvington is Stephensport. Located on the mouth of Sinking Creek, it was surveyed in 1803 by P.C. Brashear and incorporated in 1825 with a population of 160. Flourishing river trade originally brought prosperity to the town resulting in the construction of several hotels, warehouses, flour mills, general merchandise stores, drug stores and saloons. By 1888, the Louisville, St. Louis and Texas railroad was completed through Stephensport (Communities, 117).

During the first quarter of the twentieth century, a series of events lead to the Stephensport's decline. Fires in 1912 and 1927, burned stores, a bank, and warehouses. Most of these buildings were never replaced. By 1929, the Louisville and Nashville Railroad Company no longer required a ticket agent and telegrapher, further eliminating jobs. By 1930, the last of the big steamships stopped at the port and in 1937, a flood left the town a disaster area with the loss of ten homes (Communities, 117).

Today, Stephensport is entered by crossing the bridge that spans Sinking Creek on State Route 144. Although some of the earliest buildings longer exist and there is no evidence of a railroad depot, several one- and two-story historic homes still line both sides of the main thoroughfare with a few commercial buildings interspersed in between.

In conclusion, while Cloverport and Stephensport began as riverport towns and later developed into railroad towns by 1888, Irvington was established in anticipation of railroad construction and the town was designed in relationship to the

National Register of Historic Places Continuation Sheet

Section	number	8	Page	6 ·
OCCUOII	HUHHDEL		1 aye	

Irvington Historic District Breckinridge County, Kentucky

railroad. Later, the town became a required stop for all trains to receive their orders or clearance form. The railroad maintained a coal chute, water tank and spouts, a small maintenance shop for the branch line trains and a storeroom for materials used in track maintenance. Crushed stones and cement were hauled from Irvington for road building in the late 1930s. By 1937 passenger service had been reduced to a mixed train daily except Sunday and by 1939 oil shipment ceased reducing 70% of the revenue for the branch. Because of the decrease in revenue producing traffic, the L&N was granted permission to abandon the line between Irvington and Hartford on May 5, 1941 with scheduled train service ceasing July 14, 1941 (Breckinridge, 119-120).

While the density of buildings and population were similar for all three towns during the late-1800s, Irvington is the only town that had two other major structures relating to the railroad besides a train depot: a mill and coal tipple. Processing grain from the surrounding area provided an economic boost to Irvington that was not seen in other railroad towns in the county. The coal tipple was the only place between Louisville and Owensboro for trains to receive coal (Irvington). It appears that the longevity of these two industries and the growth in business, population buildings are reasons why the train continued to stop in Irvington through 1941, encouraging the continued growth and development of the town. Today, Irvington is an excellent example of a railroad town in Breckinridge County with a cohesive group of commercial buildings adjacent to the railroad.

The Planning and Development of Irvington: 1888-1940

Breckinridge County, located near the Indiana state line in the northern part of the state, was created from a portion of Hardin County on December 7, 1799. It is bordered by Hancock, Hardin, Grayson, Meade, and Ohio counties. Covering an area of 565 square miles, the county was named in honor of Kentucky statesmen John Breckinridge (1821-1875) (Bryant, 121-122). He was a state legislator, U.S. representative, vice-president, U.S. senator, major general, and Confederate secretary of war (Klotter, 117).

Irvington's growth and development is linked to its location in Breckinridge County. Situated at the junction of U.S. Route

National Register of Historic Places Continuation Sheet

Section	number	8	Page	7
360000	HUHHDEL		raye	

Irvington Historic District Breckinridge County, Kentucky

60 and State Route 79, it is ten and one-half miles northeast of Hardinsburg, the county seat (Rennick, 50). It is also located in the center of rich farmland, near the Ohio River, and the underground Sinking Creek cave system which assured early settlers a steady supply of water.

Early Town Planning - 1888

George Bandy came to Breckinridge County in the early 1800s and settled on his land grant a few miles west of the present site of Irvington, where Highway 86 intersects U.S. 60 highway. Mr. Bandy was one of the earliest known residents of the Irvington vicinity (Thompson, 46).

Irvington was originally established as Merino with a post office on February 16, 1885. It was named after the Mount Merino Seminary which was open between 1838 and 1843. Railroad company surveyors laid out the town between 1888 and 1889 on 315 acres of farmland purchased by two area businessmen, Robert Morris Jolly and Edgar L. Bennett who anticipated the route of the Louisville, St. Louis & Texas Railroad at this site. The town was renamed Irvington on December 26, 1888 by post office storekeeper Peter P. Roberts, in honor of the Texas Company's chief engineer's, Eugene Cornwall, home in New York (Rennick, 50).

R.M. Jolly and Ed Bennett purchased two tracts of land from Thomas McCoy on September 20, 1887 consisting of 144 acres for \$ 2,837 and one from James B. Robertson of 171 acres for \$ 4,013. These two tracts constitute the land where Irvington now lies (Thompson, 47).

One of the earliest town plat maps of Irvington, dated January 18, 1889, is recorded in the Clerks office in Hardinsburg Kentucky (Thompson, 47). This plat shows thirty-two blocks laid out in a grid pattern with eight east-west streets and five north-south streets. The streets running south to north were named: First, Second, Third and Fourth Streets. The streets running east to west beginning at the south were Grand, Maple, Walnut and Arch Avenues (Thompson, 47). These blocks were divided into 20 long narrow lots measuring 40 feet wide and 160 feet long. The main streets were 60 feet wide and alleys within each block were 18 feet wide. Grand Avenue formed the southern boundary, Arch Street on the north, Woodlawn on the west, including Elk Grove Park, and Fourth

National Register of Historic Places Continuation Sheet

Section	number	8	Page	8
Occuon	HUHIDEI		raye	

Irvington Historic District Breckinridge County, Kentucky

Street on the east. Today, some of these lot sizes have doubled in width with approximately 10 lots per block according to current Property Identification Maps located in the Property Valuation Office in the Breckinridge County Courthouse. Some of the lots facing North First Street are now orientated towards the street with a narrow frontage and long depth. Several alleys remain intact providing access from the main streets to the rear of the property.

Between 1887 and 1888, the railroad was built with the first train, the Louisville, St. Louis, and Texas, passing through Irvington in the fall of 1888 (Thompson, 48). Although the railroad track was not built to carry heavy loads so it was never a paying proposition (Thompson, 46), the rail lines brought both commerce and population since many workers began settling in town. The railroad divided the town in half with 17 blocks located to the north of the railroad and 15 blocks to the south. By 1896 the railroad had built a roundhouse and coal tipple adjacent to the depot (The Chronicle, 6). present train depot (BC-42) # 23, built circa 1924, is Irvington's second railroad depot (Smith interview). The "whistle stop" campaign of 1948 brought President Harry S. Truman and other candidates to the Irvington depot for speechmaking and handshaking (Bolin).

Adjacent to the train depot is a two-story, poured-in-place, concrete Coal Tipple (BC-43) # 24, which was built in the late 1920s. Remaining in good condition, it is recognized as the town's logo. This three-story tall structure has an arch which spans the railroad tracks that contains a coal elevator that transported coal from trucks and dumped it into train coal cars.

In the late-1800s, this community was a great wheat producing region. Nearly every farmer grew wheat for both home consumption and money crop. The wheat had to be transported to the river for shipment to market and the portion kept for home consumption was taken to water mills to be ground into flour. Several of these water mills were located near this community on Sinking Creek (Thompson, 47).

Historically, a good mill was essential to a town. These country mills played an important part in the development of the town as well as the development of the county (Thompson, 47). In Irvington, Jessie and David Boyd purchased a lot near

National Register of Historic Places Continuation Sheet

Section number	<u>.8</u>	Page	9
----------------	-----------	------	---

Irvington Historic District Breckinridge County, Kentucky

the railroad where the first mill was built. Operating it for a few years, they sold it to Piggott and R.M. Jolly, who operated it for a number of years serving the country for miles around (Thompson, 46). After Mr. Jolly died, Mr. Piggott continued the business for several years, and then sold it to Mr. John Cook who operated it for a few years until it was destroyed by fire (Thompson, 47) in 1919 (Smith interview). That same year, the Community Milling Company (BC-44) # 30, was erected on the west end of the district interview). along the railroad (Winn interview). It has been continuously owned and operated by the Winn Family for over two generations. Historically known for grinding corn and wheat for meal, flour and cattlefeed, they remain in operation today, however, business has decreased in recent years due to farm subsidy programs and lower wheat prices. Tobacco is now the leading money crop.

Prior to the establishment of Irvington, religious life was prevalent as the residents of Irvington worshipped in nearby communities such as a Baptist church at Sandy Hill; a Methodist church at Webster; both Baptist and Methodist at Bewleyville and a Catholic church at Mount Merino (Thompson, 48). Finally, the Baptist's built a church in town in 1892 and replaced it with the present church in 1918. The Methodist church was built in town and was dedicated by Reverend Sam Jones in 1898. The present Methodist Church was built in 1938. The Catholic church at Mount Merino was first built in This was replaced by a new building in 1899 in the same place. In 1933, the old Mount Merino church was discontinued and the congregation moved to a new church which was built in Irvington. Prior to the church at Mt. Merino, a boy's school was in operation from 1840 to 1846. The African American population of Irvington also maintained both a Baptist and a Methodist Church (Thompson, 48) over the years.

One of the earliest commercial buildings that remains in Irvington today is a bank that was organized by Mr. E.H. Shelman in 1898. The bank served the community for over fifty years and survived the Depression of the 1930s (Thompson, 49). When a fire swept through town in 1913, a few of the earliest commercial buildings located in the northern edge of the district on the west side of North First Street were destroyed (Smith interview). During the 1960s, several buildings were torn down and modified to accommodate the new City Hall and Fire Department. Today, this historic district represents a

National Register of Historic Places Continuation Sheet

Section number 8 Page 10

Irvington Historic District Breckinridge County, Kentucky

cohesive unit of commercial buildings that reflect the appearance of the town at the turn-of-the-century with some modifications.

Education began with one of the earliest schools in this community located on a ridge north of Highway 60 near Sinking Creek. Known as the Bandy School, it was constructed of logs. The first school house in Irvington was one-room and later replaced with a three-room school erected on the east end of town. The Normal School offered preparatory courses for prospective teachers. Eventually, the community raised funds to help build a high school. Erected just outside the city limit on the present school grounds site, it burned down in 1937. Another school was built on this site in 1938 with Agricultural Buildings added in 1941 (Thompson, 50). Later these buildings were torn down and the present school was built in 1981 (Smith interview).

Ethnic Heritage was prevalent in the early development of Irvington. A group of African Americans were the first landowners in town. They established several churches in Irvington including the First Baptist, AME Church, and Methodist-Claire Memorial. Today, they continue to reside in the area north of the CSX railroad, on the edge of the historic district.

Currently, the downtown commercial district covers part of a six block area with buildings facing North First Street, the main street in town. It is lined with historic buildings that are uniformly set back from the street, fronted with brick and concrete sidewalks, and is relieved by a few open green spaces. Comprised of approximately twenty one- and two-story commercial buildings of primarily brick construction with a few wood-frame structures built around the turn-of-thecentury, the streetscape is interspersed with several concrete block and formed stone buildings that were constructed after the historic period, 1940.

In conclusion, while Mystic, Cloverport and Irvington still retain one building associated with the early railroad, such as a freight station and train depot, only Cloverport and Stephensport are similar to Irvington in that they were developed on a grid street pattern; are densely populated; retain both commercial and residential buildings related to the railroad; and continue to thrive.

National Register of Historic Places Continuation Sheet

Section number	8	Page	11
----------------	---	------	----

Irvington Historic District Breckinridge County, Kentucky

As we can clearly see, Irvington is the only railroad town in the county that has a cohesive group of historic resources that have a high degree of integrity in relationship to the location, setting, design and association. Situated on two major transportation routes, U.S. Route 79 and the railroad, three complexes of buildings situated along the railroad tracks at the intersection of a major highway, promoted the continued growth and development of Irvington. The train depot delivered supplies needed by the community and visitors interested in staying in the hotels and shopping in the commercial district as well as transported wheat, coal and passengers to other destinations. The mill ground wheat for animal feed and human consumption and the excess was shipped to other towns. No other town in Breckinridge County has as many diverse historic resources remaining intact, or has continued to thrive as a railroad town until the end of the 20th century as well as Irvington.

National Register of Historic Places Continuation Sheet

Section number	99	Page	1
----------------	----	------	---

Irvington Historic District Breckinridge County, Kentucky

9. Bibliography

Previous Research at the Kentucky Heritage Council

Kentucky Historic Resource Inventory Forms for Breckinridge County, Cloverport, and Hardinsburg

Historical Maps

Early town plat map: 1889

U.S.G.S. topographic maps: 1953.

Moremen Herndon Addition: 3-26-03; J.M. Richardson surveyor.

Breckinridge/Meade County Map: 1975; KY DOT.

Irvington: no date; shows 32 blocks.

Breckinridge County Map: 1978; KY DOT.

Existing landuse maps: no date; Howard K. Bell Engineers.

Archival Resources Articles

- "A Glance At Irvington." Hi-Line News: Breckinridge County, Kentucky, October, 1971.
- Bye, Ellen. "Three Businesses To Close." Breckinridge County Herald-News: Hardinsburg, Kentucky, 12-24-86.
- "Church History." Breckinridge County Herald-News: Hardinsburg, Kentucky, 7-4-76.
- Claycomb, Peyton R. "Irvington." Irvington, Kentucky, 7-30-46.
- "Communities." Breckinridge County Herald-News: Hardinsburg, Kentucky, 7-4-76.
- Hayes, David W. "Freight Depot Renovation Topic of Cloverport Meeting." Breckinridge County Herald-News: Hardinsburg, Kentucky, 5-15-96.
- Hayes, David W. "History of Railroads in Breckinridge County." Breckinridge County Herald-News: Hardinsburg, Kentucky, 7-4-76.

National Register of Historic Places Continuation Sheet

Section	number	9.	Page	2
Je ction	Hullingi		raye	

Irvington Historic District Breckinridge County, Kentucky

- "History of Irvington." The Chronicle, June, 1988 and August, 1988.
- "Looking Back." Hi-Line News: Breckinridge County, Kentucky, June, 1971.
- "Irvington, Our Little Railroad Town" and "A Brief History of Irvington." Ancestral News: Spring, 1996, Vol. 21, No.1.
- Morris, Betty Jefferies. "Irvington Review of the Past 100 Years." Breckinridge County Herald-News: Hardinsburg, Kentucky, 5-11-88.
- "Mount Merino, Irvington College, Irvington School."

 Breckinridge County Herald-News, Hardinsburg,
 Kentucky, 7-4-76.
- Osinski, Bill. "Rolling on the river Cloverport's resurgence is based on attitude, not on federal grants." Breckinridge County Herald-News, Hardinsburg, Kentucky, 2-14-79.

Newspapers

Breckinridge County Herald-News: Hardinsburg, Kentucky, Bicentenial Edition, July 4, 1976.

Breckinridge County Courthouse

Deeds, Tax Card Records, County Maps, original plat maps of Irvington, Aerials Photographs

Secondary Resources

- Bolin, D.L. On The Texas: a sketch of a railroad town, Irvington, Kentucky. Irvington Woman's Club, 1974.
- Carpenter, John W. <u>Kentucky Courthouses</u>. London, Kentucky: John W. Carpenter, Publisher, 1988.
- Clark, Thomas D. <u>A History of Kentucky</u>. Lexington, Kentucky: John Bradford Press, 1954.

National Register of Historic Places Continuation Sheet

Section number	99	Page	3
----------------	----	------	---

Irvington Historic District Breckinridge County, Kentucky

- Irvington Woman's Club. <u>Irvington</u>, <u>An Old Railroad Town</u>
 <u>Our Cookbook</u>. Olathe, Kansas: Cookbook Publishers,
 Inc. 1993.
- Kleber, John E. <u>The Kentucky Encyclopedia</u>. Lexington, Kentucky: The University Press of Kentucky, 1992.
- Klotter, James C. <u>Our Kentucky: A Study of the Bluegrass State</u>. Lexington, Kentucky: The University Press of Kentucky, 1992.
- Lee, Lloyd, G. A Brief History of Kentucky and Its Counties. Berea, Kentucky: Kentucky Imprints, 1981.
- Montell, William Lynwood and Michael Lynn Morse, <u>Kentucky Folk Architecture</u>. Lexington, Kentucky: The University Press of Kentucky, 1976.
- Rennick, Robert M. <u>Kentucky Place Names</u>.Lexington, Kentucky: The University Press of Kentucky, 1984.
- Thompson, Bill. <u>History and Legend Breckinridge County</u>, <u>Kentucky</u>. Breckinridge County, Kentucky: 1970

Volunteers

Nancy Basham
Carol Becker
Mayor Larry Gatewood
David Hayes
Helen Hatfield
Brenda Lucas
Gaye Mann
Charles C. Mattingly III
Tom Payne
Vicki Robinson
Margaret P. Smith
Dorothy G. Winn

National Register of Historic Places Continuation Sheet

Section	number	10	Page	1
36611011	HUHHDEL		1 aye	

Irvington Historic District Breckinridge County, Kentucky

10. Verbal Boundary Description

The historic district boundaries of Irvington are as follows: bounded on the north by the railroad tracks, on the east by Third Street, on the south by Caroline Street and the alley between Caroline and Walnut Streets on the west side of North First Street and on the west by the rearlot line of the first property that faces North First Street. The site is delineated on Property Identification Map # 1, block 1, lots 3, 3B, and 4; block 4, lots 3-10; block 6, lot 1A; block 8, lots 2, 11, 11A, 12-19; and Map # 2, block 19, lots 6-8; and Map # 3, block 1, lot 1 as recorded in Breckinridge County's Property Valuation Office. The district consists of approximately 12.64 acres.

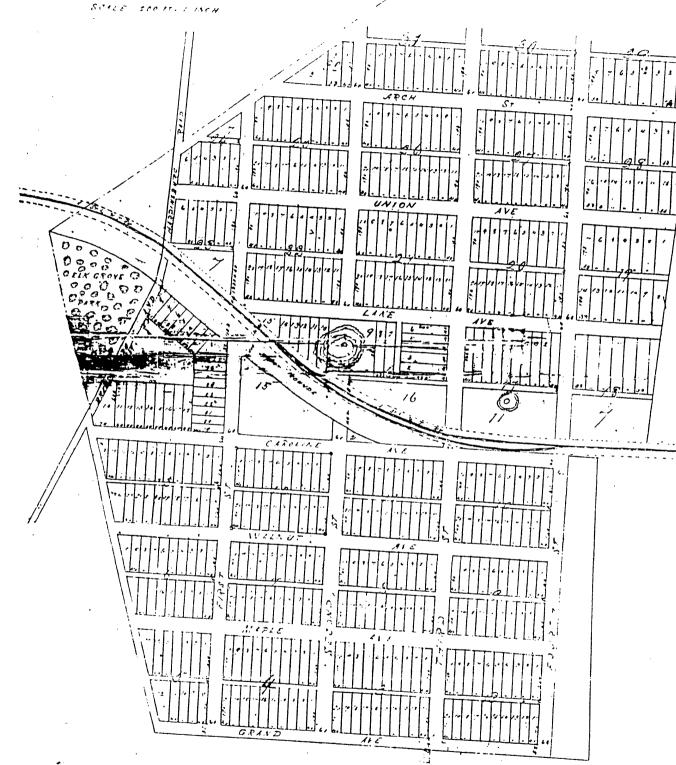
Boundary Justification

The boundaries for the Irvington historic district were chosen to designate the most contiguous group of commercial buildings within the corporate city limits of Irvington that display the highest degree of integrity representing the period of significance from 1888-1940.

IRVINGTON

BRECKENRIDGE COUNTY

KEN TUGAY



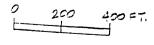
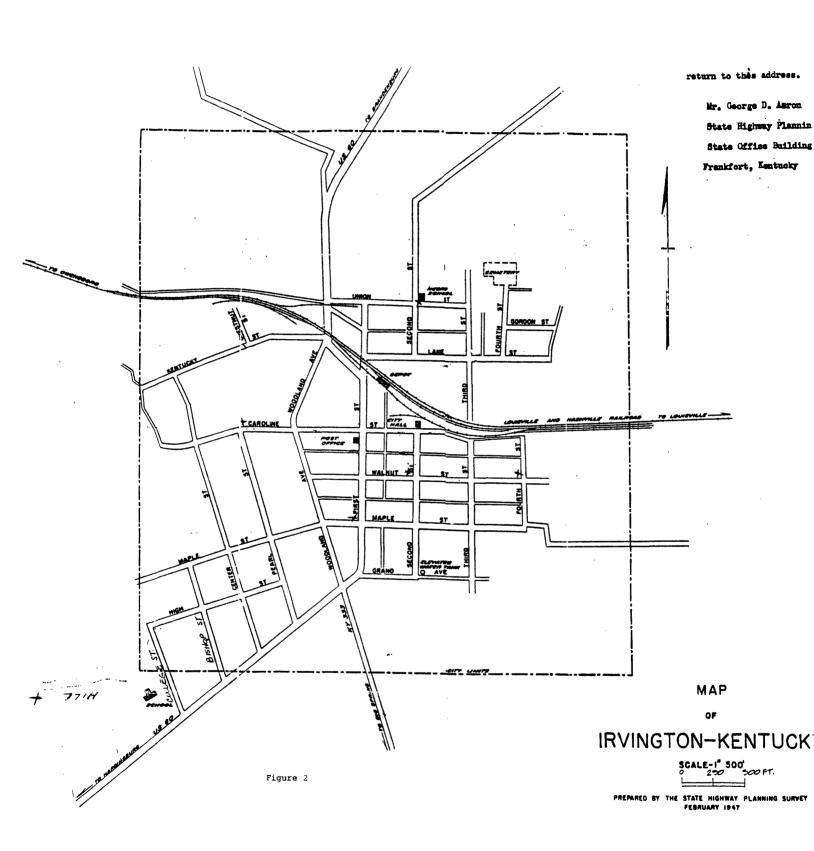
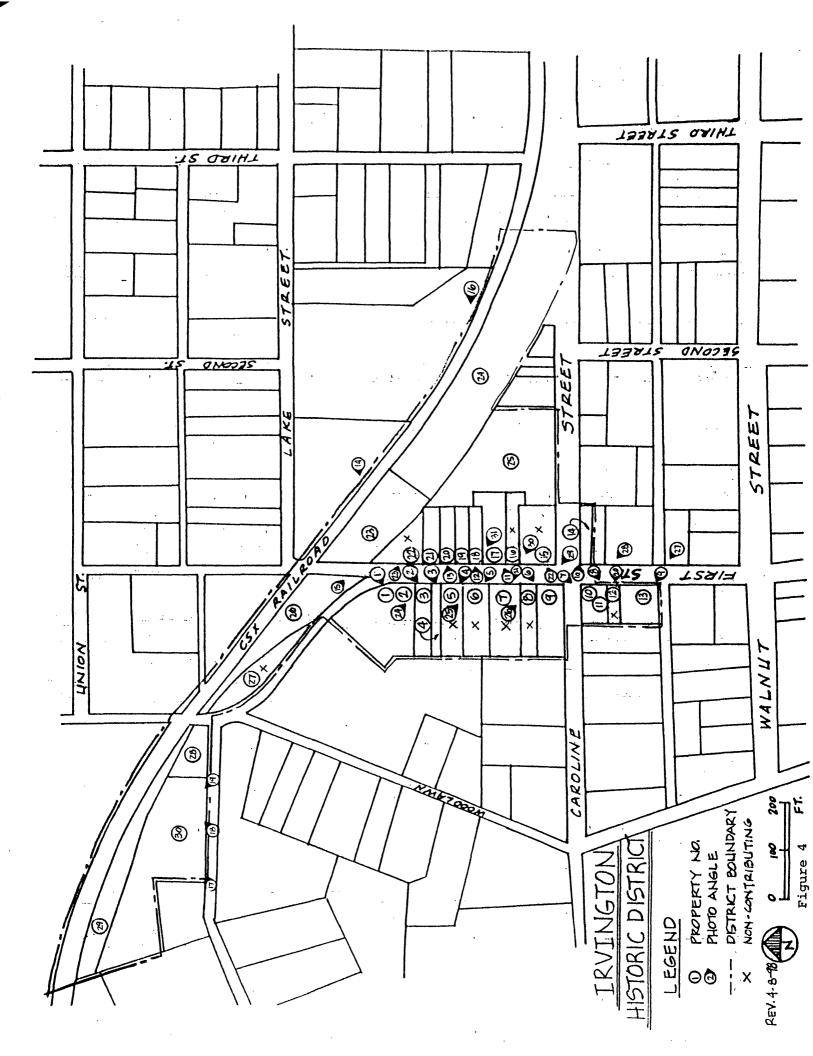




Figure 1





National Register of Historic Places Continuation Sheet

,		,	,
Section number	P	age.	1

Irvington Historic District Breckinridge County, Kentucky Photographs

The following information is the same for all photographs.

- 3. Donna G. Logsdon
- 4. 12/96
- 5. Kentucky Heritage Council 300 Washington Street Frankfort, Kentucky 40601

Photograph # 1

6. N. Gardner Building BC-26, and E.H. Shelman Bank BC-34, East, front facade.

Photograph # 2

6. Tobins Dry Goods BC-27, East, front facade.

Photograph # 3

6. First State Bank BC-28, East, front facade.

Photograph # 4

Parks Pharmacy BC-29, East, front facade.

Photograph # 5

6. Hotel Irvington, BC-30, East, front facade.

Photograph # 6

6. Dot's Infant Wear BC-31, East, front facade.

Photograph # 7

6. Irvington Hardware & Implement Co. BC-32, Northeast corner.

Photograph # 8

6. Irvington Post Office BC-33, East, front facade. Photograph # 9

6. Irvington Motor Company BC-35, Southeast corner.

Photograph # 10

6. E.D.F. Alexander Building BC-36, Northwest corner.

Photograph # 11

6. Powell Servi-Bookeeping & Tax BC-37, Southwest corner.

Fhotograph # 12 ,

6. Trent & Simmons Hardware Store BC-38, West, front facade.

Photograph # 10

6. Paynes Barbersho BC-41, Holt Building BC-40, Norge Appliances BC-39, West, front facades

Photograph # 14

6. Irvington Train Depot BC-42, Northeast corner.

Photograph # 15

6. Irvington Train Depot BC-42, Southwest corner.

Photograph # 16

6. Irvington Coal Tipple BC- 43, East facade.

National Register of Historic Places Continuation Sheet

Section number	Page	2
----------------	------	---

Irvington Historic District
Photographs

Breckinridge County, Kentucky

The following information is the same for all photographs.

- 3. Donna G. Logsdon
- 4. 12/96
- 5. Kentucky Heritage Council 300 Washington Street Frankfort, Kentucky 40601

Photograph # 17

6. Community Milling Company BC-44, West Facade

Photograph # 18

6. Community Milling Company BC-44, Southwest corner.

Photograph # 19'

6. Community Milling Company BC-44, Southeast corner.

Photograph # 20

6. 112 N. First Street
Southeast facade
Code # 12.

Photograph # 21

6. Fire Department, Irvington City Hall East (front)facade 211 N. First Street Code # 7

Photograph # 22

6. 203-207 N. First Street South and west facade, Code # 15 & 16

Photograph # 23

6. N. First Street
Brandenburg Telephone Co.
Code # 22

Photograph # 24

6. East side of
 N. First Street
 looking southeast
 Code # 22,21,20,19,18,17
 BC-41,BC-40,BC-39,BC-38,
 BC-37

Photograph # 25

6. East side of
N. First Street
looking southeast
Code # 18,17,16,15,14
BC-38, BC-37, BC-36

Photograph # 26

6. East side of N. First Street looking southeast Code # 15,14, BC-36

Photograph # 27

6. West side of N. First Street looking northwest Code # 13, BC-35

Photograph # 28

6. West side of
N. First Street
looking northwest
Code # 12,11,10
BC-33, BC-32

National Register of Historic Places Continuation Sheet

C11		n	.3
Section	number	 Page	

Irvington Historic District Breckinridge County, Kentucky Photographs

The following information is the same for all photographs.

- 3. Donna G. Logsdon
- 4- 12/96
- 5. Kentucky Heritage Council 300 Washington Street Frankfort, Kentucky 40601

Photograph # 29 6. West side of N. First Street Code # 9,8,7, BC-31

Photograph # 30 6. West side of N. First Street looking northwest Code # 8,7

Photograph # 31
6. West side of
N. First Street
looking northwest
Code # 6,5,4,3,2,1
BC-30, BC-29, BC-28,
BC-27, BC-26, BC-34