

Somerville Historic District 203 S. Maple St., Somerville, Fayette County, Tennessee Photo by: Robert E. Dalton Date: April 6, 1977 Neg: Tennessee Historical Commission Cocke House "Alba Villa" (No. 1) North and east elevations, facing southwest



Somerville Historic District 613 S. Somerville St., Somerville, Fayette County, Tennessee Photo by: Robert E. Dalton Date: April 6, 1977 Neg: Tennessee Historical Commission Lightfoot House (No. 2) East elevation, facing west # 2 of 56



Somerville Historic District 611 S. Somerville St., Fayette County, Somerville, Tennessee Photo by: Cynthia Cole Date: November 1981 Neg: Tennessee Historical Commission East elevation, facing west # 3 of 56



Somerville Historic District 607 S. Somerville St., Fayette County, Somerville, Tennessee Photo by: Cynthia Cole Date: November 1981 Neg: Tennessee Historical Commission Downey House (No. 4) East elevation, facing west

# 4 of 56



Somerville Historic District 603 S. Somerville St., Fayette County. Somerville, Tennessee Photo by: Cynthia Cole Date: November 1981 Neg: Tennessee Historical Commission Wirt House (No. 5) East elevation, facing west # 5 of 56



```
Somerville Historic District
601 S. Somerville St., Fayette County,
  Somerville, Tennessee
Photo by: Cynthia Cole
Date: November 1981
Neg: Tennessee Historical Commission
Wirt House (No. 6)
East elevation, facing west
```

# 6 of 56



Somerville Historic District 503 S. Somerville St., Fayette County, Somerville, Tennessee Photo by: Cynthia Cole Date: November 1981 Neg: Tennessee Historical Commission Armour House (No. 14) South and east elevation, facing northwest



Somerville Historic District 301 W. Church St., Fayette County, Somerville, Tennessee Photo by: Cynthia Cole Date: November 1981 Neg: Tennessee Historical Commission Summers House (No. 15) North elevation, facing south # 8 of 56



Somerville Historic District Somerville, Fayette County, Tennessee 503 Oak Street Photo by: Robert E. Dalton Date: April 6, 1977 Neg: Tennessee Historical Commission Matthews House (No. 16) East and north elevations, facing southwest # 9 of 56



Somerville Historic District 417 Oak St., Somerville, Fayette County, Tennessee Photo by: Robert E. Dalton Date: April 6, 1977 Neg: Tennessee Historical Commission Yancey House (No. 17) South and east elevations, facing northwest



Somerville Historic District Somerville, Fayette County, Tennessee 418 Oak Street Photo by: Robert E. Dalton Date: April 6, 1977 Neg: Tennessee Historical Commission Wilkinson House (No. 18) West and south elevations, facing northeast



Somerville Historic District Somerville, Fayette County, Tennessee 302 W. Church Street Photo by: Eynthia Cole Date: November 1981 Neg: Tennessee Historical Commission Treadway House (No. 19) South elevation, facing north # 12 of 56



Somerville Historic District Somerville, Favette County, Tennessee West Church Street Photo by: Robert E. Dalton Date: April 1977 Neg: Tennessee Historical Commission Streetscape, north side of Church Street, Nos. 19 (in trees), 20, and 21 (left to right, facing northwest # 13 of 56



Somerville Historic District Somerville, Fayette County, Tennessee West Church Street Photo by: Robert E. Dalton Date: April 6, 1977 Neg: Tennessee Historical Commission Somerville First Baptist Church, Activities Building, Somerville Railroad Depot (No. 22) South and east elevations, facing northwest



Somerville Historic District Somerville, Tennessee Fayette County South Main Street Photo by: Robert E. Dalton Date: April 1977 Neg: Tennessee Historical Commission Streetscape, west side of South Main St., Nos. 23 and 24 (right to left), facing SW # 15 of 56



Somerville Historic District Somerville, Fayette County, Tennessee 507 S. Main Street Photo by: Robert E. Dalton Date: April 6, 1977 Neg: Tennessee Historical Commission Cooper House (No. 26) south and east elevations, facing northwest # 16 of 56



Somerville Historic District Somerville, Fayette County, Tennessee 504 S. Main St. Photo by: Robert E. Dalton Date: April 6, 1977 Neg: Tennessee Historical Commission Sims House (Seven Oaks) (No. 27) West elevation, facing southeast # 17 of 56



Somerville Historic District Somerville, Fayette County, Tennessee Charleston Street Photo by: Cynthia Cole Date: November 1981 Neg: Tennessee Historical Commission First Baptist Church and Activities Bldg. North and west elevation, facing southeast # 18 of 56



Somerville Historic District Somerville, Fayette County, Tennessee S. Main Street Photo by: Robert E. Dalton Date: April 6, 1977 Neg: Tennessee Historical Commission Fowler House "Magnolia Place" (No. 33) West elevation, facing east # 19 of 56



Somerville Historic District Somerville, Fayette County, Tennessee 306 S. Somerville St. Photo by: Cynthia Cole Date: November 1981 Neg: Tennessee Historical Commission Yancey House (No. 39) West elevation, facing southeast # 20 of 56



Somerville Historic District Somerville, Fayette County, Tennessee 309 S. Main Photo by: Robert E. Dalton Date: April 6, 1977 Neg: Tennessee Historical Commission Blake House (No. 40) East elevation, facing northwest # 21 of 56



Somerville Historic District Somerville, Fayette County, Tennessee 301 S. Main Street Photo by: Cynthia Cole Date: November 1981 Neg: Tennessee Historical Commission Morris House (No. 42) North and east elevations, facing southwest # 22 of 56



Somerville Historic District Somerville, Fayette County, Tennessee 302 S. Main Street Photo by: Robert E. Dalton Date: April 6, 1977 Neg: Tennessee Historical Commission Claxton House "Frogmore" (No. 43) West elevation, facing east # 23 of 56



Somerville Historic District Somerville, Fayette County, Tennessee 210 East Marginal Street Photo by: Cynthia Cole Date: November 1981 Neg: Tennessee Historical Commission Havercamp House (No. 45) North elevation, facing south # 24 of 56



Somerville Historic District Somerville, Fayette County, Tennessee 301 E. Marginal Street Photo by: Robert E. Dalton Date: April 6, 1977 Neg: Tennessee Historical Commission Somerville Male Academy (No. 46) North and west elevations, facing southeast # 25 of 56



Somerville Historic District Somerville, Fayette County, Tennessee 302 E. Marginal Street Photo by: Robert E. Dalton Date: April 6, 1977 Neg: Tennessee Historical Commission Boggs House (No. 49) West and south elevations, facing northeast # 26 of 56



Somerville Historic District Somerville, Fayette County, Tennessee 208 E. Marginal Photo by: Robert E. Dalton Date: April 6, 1977 Neq: Tennessee Historical Commission Parker House (No. 50) West and south elevations, facing northeast




Somerville Historic District Somerville, Fayette County, Tennessee East South Street Photo by: Robert E. Dalton Date: April 1977 Neg: Tennessee Historical Commission Montgomery House (No. 51) North and west elevations, facing southeast # 28 of 56



Somerville Historic District Somerville, Fayette County, Tennessee East South Street Photo by: Cynthia Cole Date: November 1981 Neg: Tennessee Historical Commission Pulliam House (No. 52) North elevation, facing south # 29 of 56



Somerville Historic District Somerville. Fayette County, Tennessee 202 East Street Photo by: Robert E. Dalton Date: April 1977 Neg: Tennessee Historical Commission Somerville Methodist Church (No. 54) East and south elevations, facing northwest # 30 of 56



Somerville Historic District Somerville, Fayette County, Tennessee 212 S. Main Street Photo by: Cynthia Cole Date: November 1981 Neg: Tennessee Historical Commission Parsons House (No. 56) West elevation, facing east



Somerville Historic District Somerville, Fayette County, Tennessee 113 East South Street Photo by: Cynthia Cole Date: November 1981 Neg: Tennessee Historical Commission Freeland House (No. 58) North elevation, facing south # 32 of 56



Somerville Historic District Somerville, Fayette County, Tennessee South Main Street Photo by: George F. Fielder Date: May 1977 Neq: Tennessee-Historical Commission Streetscape, west side of South Main Street, Nos. 61, 60, and 59 (right to left) facing southwest # 33 of 56



Somerville Historic District Somerville, Fayette County, Tennessee 207 South Main Street Photo by: Cynthia Cole Date: November 1981 Neg: Tennessee Historical Commission Parsons House (No. 60) East elevation, facing northwest # 34 of 56



Somerville Historic District Somerville, Fayette County, Tennessee 124 S. Main Street Photo by: Robert E. Dalton Date: April 1977 Neg: Tennessee Historical Commission First Presbyterian Church (No. 63) West and south elevations, facing northeast # 35 of 56 -



Somerville Historic District Somerville, Fayette County, Tennessee South Main Street Photo by: Cynthia Cole Date: November 1987 Neg: Tennessee Historical Commission Somerville Bank and Trust Company (No. 64) West and south elevations, facing northeast # 36 of 56



Somerville Historic District Somerville, Fayette County, Tennessee E. Fayette Street Photo by: George F. Fielder Date: May 1977 Neg: Tennessee Historical Commission Streetscape, south side of East Fayette Street, Nos. 69, 68, and part of 67 (left to right), facing southeast # 37 of 56




Somerville Historic District Somerville, Fayette County, Tennessee E. Fayette Street Photo by: Robert E. Dalton Date: April 1977 Neg: Tennessee Historical Commission Somerville Bank and Trust Co. Building (No. 69) # 38 of 56



Somerville Historic District Somerville, Fayette County, Tennessee E. Court Street Photo by: Robert E. Dalton Date: April 1977 Neg: Tennessee Historical Commission Wilder Building (No. 71), West elevation, facing east # 39 of 56



Somerville Historic District Somerville, Fayette County, Tennessee E. Court Street Photo by: Goerge F. Fielder Date: May 1977 Neg: Tennessee Historical Commission Streetscape, east side of Court Square, Nos. 70, 71, 72 (right to left), facing NE



Somerville Historic District Somerville, Fayette County, Tennessee East Court Street Photo by: Cynthia Cole Date: November 1981 Neg: Tennessee Historical Commission Cooksey's (No. 75) North and west elevations, facing southeast # 41 of 56




Somerville Historic District Somerville, Fayette County,: ennessee East Market Street Photo by: Cynthia Cole Date: November 1981 Neg: Tennessee Historical Commission Western Auto Store (No. 79) South elevation, facing north # 42 of 56



Somerville Historic District Scmerville, Fayette County, Tennessee East Market Street Photo by: George F. Fielder Neg: Tennessee Historical Commission Date: May 1977 Streetscape, north side of Court Square, Nos. 80, 79, 78, 77 and 76 (left to right), facing northwest # 43 of 56



Somerville Historic District Somerville, Fayette County, Tennessee 215 No. Main Street Photo by: Robert E. Dalton Date: April 1977 Neg: Tennessee Historical Commission Somerville Farm Supply (No. 81) South and east elevations, facing northwest # 44 of 56



Somerville Historic District Somerville, Fayette County, Tennessee W. Market Street Photo by: George F. Fielder Date: May 1977 Neg: Tennessee Historical Commission Streetscape, north side of Court Square, Nos. 85, 84, and 83, (left to right) facing northwest # 45 of 56



Somerville Historic District Somerville, Fayette County, Tennessee 132 W. Market Street Photo by: Robert E. Dalton Date: April 1977 Neg: Tennessee Historical Commission Montgomery Building (No. 85) South elevation, facing northwest # 46 of 56

BURGERAHOUSE



Somerville Historic District Somerville, Fayette County, Tennessee West Market Street Photo by: Cynthia Cole Date: November 1981 Neg: Tennessee Historical Commission Burger House (No. 87) South elevation, facing north # 47 of 56



Somerville Historic District Somerville, Fayette County, Tennessee 201 W. Market Photo by: Robert E. Dalton Date: April 1977 Neg: Tennessee Historical Commission St. Thomas Episcopal Church (No. 88) North elevation, facing south # 48 of 56



Somerville Historic District Somerville, Fayette County, Tennessee 201 W. Main Street Photo by: Robert E. Dalton Date: April 1977 Neg: Tennessee Historical Commission St. Thomas Episcopal Church (No. 88), east elevation, facing northwest # 49 of 56



Somerville Historic District Somerville, Fayette County, Tennessee W. Market and W. Court Streets Photo by: George F. Fielder Date: May 1977 Neg: Tennessee Historical Commission Streetscape, west and part of the north side of court square, Nos. 95,94,93,92,91,87,86, 85 and part of 84 (left to right) facing northwest # 50 of 56



Somerville Historic District Somerville, Fayette County, Tennessee W. Court Street Photo by: George F. Fielder Date: May 1977 Nea: Tennessee Historical Commission Streetscape, west side of court square, Nos. 91, 92,93, and part of 95 (right to left), facing southwest # 51 of 56



Somerville Historic District Somerville, Fayette County, Tennessee W. Fayette Street Photo by: Cynthia Cole Date: November 1981 Neg: Tennessee Historical Commission Tucker's Antiques (No. 97) North elevation, facing south # 52 of 56



Somerville Historic District Somerville, Fayette County, Tennessee West Fayette Street Photo by: Cynthia Cole Date: November 1981 Neg: Tennessee Historical Commission The Fayette Falcon (No. 98) North elevation, facing south # 53 of 56



Somerville Historic District Somerville, Fayette County, Tennessee W. Fayette Street Photo by: George F. Fielder Date: May 1977 Neg: Tennessee Historical Commission Streetscape, south side of West Lafayette St., Nos. 99, 98, 97, and part of 96 (left to right) facing southeast # 54 of 56



Somerville Historic District Somerville, Fayette County, Tennessee W. Fayette Street Photo by: George F. Fielder Date: May 1977 Neg: Tennessee Historical Commission New Building (No. 99), north elevation facing south # 55 of 56



Somerville Historic District Somerville, Fayette County, Tennessee Court Square Photo by: Robert E. Dalton Date: April 1977 Neg: Tennessee Historical Commission Fayette County Courthouse (No. 101). South and east elevations, facing NW # 56 of 56