

UNITED STATES DEPARTMENT OF THE INTERIOR NATIONAL PARK SERVICE

## NATIONAL REGISTER OF HISTORIC PLACES PROPERTY PHOTOGRAPH FORM

FOR NPS USE ONLY
RECEIVED MAR 2 9 1976

JUN 2 3 1976

SEE INSTRUCTIONS IN HOW TO COMPLETE NATIONAL REGISTER FORMS

TYPE ALL ENTRIES -- ENCLOSE WITH PHOTOGRAPH

1 NAME

HISTORIC

Collinsville Historic District

AND/OR COMMON

2 LOCATION

CITY, TOWN

Canton

\_\_\_VICINITY OF

COUNTY Hartford STATE Connecticut

**3 PHOTO REFERENCE** 

PHOTO CREDIT

Rodger S. Clarke

October, 1975

**NEGATIVE FILED AT** 

Canton Six Architects and Planners, Collinsville, Connecticut


4 IDENTIFICATION

DESCRIBE VIEW, DIRECTION, ETC. IF DISTRICT, GIVE BUILDING NAME & STREET

PHOTO NO.

Mill complex and village center, view east from Sweetheart Mountain.

1 420



### UNITED STATES DEPARTMENT OF THE INTERIOR NATIONAL PARK SERVICE

## NATIONAL REGISTER OF HISTORIC PLACES PROPERTY PHOTOGRAPH FORM

FOR NPS USE ONLY

RECEIVED MAR 2 9 1976

JUN 2 3 1976

DATE ENTERED

SEE INSTRUCTIONS IN HOW TO COMPLETE NATIONAL REGISTER FORMS

TYPE ALL ENTRIES -- ENCLOSE WITH PHOTOGRAPH

1 NAME

HISTORIC

Collinsville Historic District

AND/OR COMMON

2 LOCATION

CITY, TOWN

\_\_\_VICINITY OF

COUNTY Hartford STATE Connecticut

**3 PHOTO REFERENCE** 

Canton

**PHOTO CREDIT** 

Rodger S. Clarke

DATE OF PHOTO
October, 1975

**NEGATIVE FILED AT** 

Canton Six Architects and Planners, Collinsville, Connecticut


4 IDENTIFICATION

DESCRIBE VIEW, DIRECTION, ETC. IF DISTRICT, GIVE BUILDING NAME & STREET

PHOTO NO.

Workers' cottages, mill in background, view east on Bridge St.

2 of 50



### UNITED STATES DEPARTMENT OF THE INTERIOR NATIONAL PARK SERVICE

#### NATIONAL REGISTER OF HISTORIC PLACES PROPERTY PHOTOGRAPH FORM

FOR	NPS	USE	ONL	•			
950	EIVEF	E I	lan				
RECI	EI V EL	m	MK	29	1976		
			ш	IN o	0.1	מכח	
DATI	EENT	EREC	) "	IIV W	J l	9/6	

SEE INSTRUCTIONS IN HOW TO COMPLETE NATIONAL REGISTER FORMS

TYPE ALL ENTRIES -- ENCLOSE WITH PHOTOGRAPH

1 NAME

HISTORIC

Collinsville Historic District

AND/OR COMMON

**2 LOCATION** 

CITY, TOWN

\_\_\_VICINITY OF

COUNTY Hartford

STATE Connecticut

3 PHOTO REFERENCE

Canton

**PHOTO CREDIT** 

C.A. Paine

DATE OF PHOTO March, 1976

NEGATIVE FILED AT


Connecticut Historical Commission, 59 S. Prospect St., Hartford. Connecticut 06106

4 IDENTIFICATION

DESCRIBE VIEW, DIRECTION, ETC. IF DISTRICT, GIVE BUILDING NAME & STREET

PHOTO NO. 3 of 20

Mill buildings around the forebay (Nos. 118, 29A, 27A-B, 24A, 131A, view east



UNITED STATES DEPARTMENT OF THE INTERIOR
NATIONAL PARK SERVICE

## NATIONAL REGISTER OF HISTORIC PLACES PROPERTY PHOTOGRAPH FORM

FOR NPS USE ONLY
RECEIVED MAR 2 9 1976

DATE ENTERED JUN 2 3 1976

SEE INSTRUCTIONS IN HOW TO COMPLETE NATIONAL REGISTER FORMS

TYPE ALL ENTRIES -- ENCLOSE WITH PHOTOGRAPH

1 NAME

HISTORIC

Collinsville Historic District

AND/OR COMMON

**2 LOCATION** 

CITY, TOWN

Canton

\_\_\_VICINITY OF

COUNTY Hartford STATE Connecticut

3 PHOTO REFERENCE

**PHOTO CREDIT** 

Richard E. Swibold

**DATE OF PHOTO** 

January, 1976

**NEGATIVE FILED AT** 

Conn. Historical Commission, 59 S. Prospect St., Hartford, CT

4 IDENTIFICATION


DESCRIBE VIEW, DIRECTION, ETC. IF DISTRICT, GIVE BUILDING NAME & STREET

PHOTO NO.

4 0 7 20

ODIUD

Hydro-electric plant, view south



### UNITED STATES DEPARTMENT OF THE INTERIOR NATIONAL PARK SERVICE

## NATIONAL REGISTER OF HISTORIC PLACES PROPERTY PHOTOGRAPH FORM

FOR NPS USE ONLY

RECEIVED MAR 2 9 1976

JUN 2 3 1976

DATE ENTERED

### SEE INSTRUCTIONS IN HOW TO COMPLETE NATIONAL REGISTER FORMS TYPE ALL ENTRIES -- ENCLOSE WITH PHOTOGRAPH

HISTORIC Collinsville Historic District

AND/OR COMMON

### 2 LOCATION

CITY, TOWN

Canton

COUNTY Hartford STATE Connecticut

#### **3 PHOTO REFERENCE**

**PHOTO CREDIT** 

**DATE OF PHOTO** 

Richard E. Swibold

January, 1976

NEGATIVE FILED AT Conn. Historical Commission, 59 S. Prospect St., Hartford

VICINITY OF

06106

### 4 IDENTIFICATION

DESCRIBE VIEW, DIRECTION, ETC. IF DISTRICT, GIVE BUILDING NAME & STREET

PHOTO NO.

50/20

Mill building 11-A, view northeast from railroad trestle



### UNITED STATES DEPARTMENT OF THE INTERIOR NATIONAL PARK SERVICE

### NATIONAL REGISTER OF HISTORIC PLACES PROPERTY PHOTOGRAPH FORM

FOR NPS USE ONLY

RECEIVED MAR 2 9 1976

DATE ENTERED JUN 2 3 1976

SEE INSTRUCTIONS IN HOW TO COMPLETE NATIONAL REGISTER FORMS

TYPE ALL ENTRIES -- ENCLOSE WITH PHOTOGRAPH

1 NAME

HISTORIC

Collinsville Historic District

AND/OR COMMON

**2 LOCATION** 

CITY, TOWN

Canton

\_\_\_VICINITY OF

COUNTY Hartford STATE Connecticut

**3 PHOTO REFERENCE** 

PHOTO CREDIT

C.A. Paine

DATE OF PHOTO

March, 1976

**NEGATIVE FILED AT** 

Conn. Historical Commission, 59 S. Prospect St., Hartford, CT

00106

4 IDENTIFICATION


DESCRIBE VIEW, DIRECTION, ETC. IF DISTRICT, GIVE BUILDING NAME & STREET

PHOTO NO.

6 0420

Railroad trestle leading into mill complex and surrounding townscape, view north.

INT: 2983-75



UNITED STATES DEPARTMENT OF THE INTERIOR NATIONAL PARK SERVICE

#### NATIONAL REGISTER OF HISTORIC PLACES PROPERTY PHOTOGRAPH FORM

RECEIVED MAR 2.9 1976

SEE INSTRUCTIONS IN HOW TO COMPLETE NATIONAL REGISTER FORMS

TYPE ALL ENTRIES -- ENCLOSE WITH PHOTOGRAPH

1 NAME

HISTORIC

Collinsville Historic District

AND/OR COMMON

Country

2 LOCATION

CITY, TOWN

Canton

\_\_\_VICINITY OF

COUNTY Hartford STATE Connecticut

3 PHOTO REFERENCE

**PHOTO CREDIT** 

C.A. Paine

DATE OF PHOTO

March, 1976

**NEGATIVE FILED AT** 

Conn. Historical Commission, 59 S. Prospect St., Hartford, CT

4 IDENTIFICATION

DESCRIBE VIEW, DIRECTION, ETC. IF DISTRICT, GIVE BUILDING NAME & STREET

Tail races and mill buildings, view north

PHOTO NO.

70/20

UDIUD



UNITED STATES DEPARTMENT OF THE INTERIOR
NATIONAL PARK SERVICE

## NATIONAL REGISTER OF HISTORIC PLACES PROPERTY PHOTOGRAPH FORM

FOR	NPS	USE O	NLY				
REC	EIVE	) ARM					
		MAI	29	1976		, Ž	
			ار	UN 2	3 19	76	
DAT	EENT	ERED	N	S 0 A	JU DE		0

SEE INSTRUCTIONS IN HOW TO COMPLETE NATIONAL REGISTER FORMS

TYPE ALL ENTRIES -- ENCLOSE WITH PHOTOGRAPH

1 NAME

HISTORIC Collinsville Historic District

AND/OR COMMON

2 LOCATION

CITY, TOWN

\_\_\_VICINITY OF

COUNTY Hartford

STATE Connecticut

3 PHOTO REFERENCE

Canton

PHOTO CREDIT

DATE OF PHOTO

C.A. Paine

March, 1976

NEGATIVE FILED AT CONN. Historical Commission, 59 S. Prospect St., Hartford, CT

06106

4 IDENTIFICATION


DESCRIBE VIEW, DIRECTION, ETC. IF DISTRICT, GIVE BUILDING NAME & STREET

PHOTO NO.

80420

Mill building 12-A, view southwest

INT: 2983-75



UNITED STATES DEPARTMENT OF THE INTERIOR
NATIONAL PARK SERVICE

### NATIONAL REGISTER OF HISTORIC PLACES PROPERTY PHOTOGRAPH FORM

FOR NPS USE ONLY
RECEIVED MAR 2 9 1976
DATE ENTERED JUN 2 3 1976

SEE INSTRUCTIONS IN HOW TO COMPLETE NATIONAL REGISTER FORMS

TYPE ALL ENTRIES -- ENCLOSE WITH PHOTOGRAPH

1 NAME

HISTORIC

Collinsville Historic District

AND/OR COMMON

**2 LOCATION** 

CITY, TOWN

Canton

C.A. Paine

\_\_\_VICINITY OF

COUNTY

STATE

Hartford

Connecticut

3 PHOTO REFERENCE

**PHOTO CREDIT** 

**DATE OF PHOTO** 

March, 1976

**NEGATIVE FILED AT** 

Conn. Historical Commission, 59 S. Prospect St., Hartford, CT

4 IDENTIFICATION

DESCRIBE VIEW, DIRECTION, ETC. IF DISTRICT, GIVE BUILDING NAME & STREET

PHOTO NO.

9.07 20

Collins Company office, view north, Front and Main Streets



### UNITED STATES DEPARTMENT OF THE INTERIOR NATIONAL PARK SERVICE

## NATIONAL REGISTER OF HISTORIC PLACES PROPERTY PHOTOGRAPH FORM

FOR NPS USE ONLY

RECEIVED MAR 2 9 1976

DATE ENTERED JUN 2 3 1976

SEE INSTRUCTIONS IN HOW TO COMPLETE NATIONAL REGISTER FORMS

TYPE ALL ENTRIES -- ENCLOSE WITH PHOTOGRAPH

1 NAME

HISTORIC

Collinsville Historic District

AND/OR COMMON

**2 LOCATION** 

City, Town Canton

\_\_\_VICINITY OF

COUNTY Hartford Connecticut

3 PHOTO REFERENCE

**PHOTO CREDIT** 

C.A. Paine

**DATE OF PHOTO** 

March, 1976

**NEGATIVE FILED AT** 

Conn. Historical Commission, 59 S. Prospect St., Hartford, CT

06106

4 IDENTIFICATION

DESCRIBE VIEW, DIRECTION, ETC. IF DISTRICT, GIVE BUILDING NAME & STREET

105-107 Main Street, view southeast

11 of 3

INT: 2983-75



### UNITED STATES DEPARTMENT OF THE INTERIOR NATIONAL PARK SERVICE

## NATIONAL REGISTER OF HISTORIC PLACES PROPERTY PHOTOGRAPH FORM

E ON	₩ <b>.</b> 300 (	# CO	NY 66 4 15	3.00
			7.7.	
MAD	6 1)			
MAN	23	1976		
	41 (8)	9.9	1076	
		MAR 29	MAR 2 9 1976	MAR 2 9 1976

SEE INSTRUCTIONS IN HOW TO COMPLETE NATIONAL REGISTER FORMS

TYPE ALL ENTRIES -- ENCLOSE WITH PHOTOGRAPH

1 NAME

HISTORIC

Collinsville Historic District

AND/OR COMMON

2 LOCATION

CITY, TOWN

\_\_\_VICINITY OF

COUNTY Hartford STATE Connecticut

**3 PHOTO REFERENCE** 

Canton

**PHOTO CREDIT** 

Stephen Raiche

DATE OF PHOTO

September, 1974

NEGATIVE FILED AT

Conn. Historical Commission, 59 S. Prospect St., Hartford, CT


4 IDENTIFICATION

DESCRIBE VIEW, DIRECTION, ETC. IF DISTRICT, GIVE BUILDING NAME & STREET

PHOTO NO.

12 of 20

#7 Market Street, view northeast



UNITED STATES DEPARTMENT OF THE INTERIOR NATIONAL PARK SERVICE

#### NATIONAL REGISTER OF HISTORIC PLACES PROPERTY PHOTOGRAPH FORM

FOR NE	's us	E ONL	7		
-73					
RECEIV	/ED				
		M.	4R 2	9 1 <b>976</b>	
DATE E			JUN 2	3 19	6

SEE INSTRUCTIONS IN HOW TO COMPLETE NATIONAL REGISTER FORMS

TYPE ALL ENTRIES -- ENCLOSE WITH PHOTOGRAPH

1 NAME

HISTORIC

Collinsville Historic District

AND/OR COMMON

2 LOCATION

CITY, TOWN

Canton

\_\_\_VICINITY OF

COUNTY Hartford

STATE Connecticut

3 PHOTO REFERENCE

**PHOTO CREDIT** 

Stephen Raiche

DATE OF PHOTO

September, 1974

**NEGATIVE FILED AT** 


4 IDENTIFICATION

DESCRIBE VIEW, DIRECTION, ETC. IF DISTRICT, GIVE BUILDING NAME & STREET

PHOTO NO.

13/420

Town Hall (4 Market Street), view west



UNITED STATES DEPARTMENT OF THE INTERIOR NATIONAL PARK SERVICE

## NATIONAL REGISTER OF HISTORIC PLACES PROPERTY PHOTOGRAPH FORM

FOR NPS USE ONLY

RECEIVED MAR 2 9 1976

JUN 2 3 1976

DATE ENTERED

SEE INSTRUCTIONS IN HOW TO COMPLETE NATIONAL REGISTER FORMS

TYPE ALL ENTRIES -- ENCLOSE WITH PHOTOGRAPH

1 NAME

HISTORIC

Collinsville Historic District

AND/OR COMMON

2 LOCATION

CITY, TOWN

Canton

\_\_\_VICINITY OF

Hartford

Connecticut

**3 PHOTO REFERENCE** 

**PHOTO CREDIT** 

C.A. Paine

DATE OF PHOTO

March, 1976

NEGATIVE FILED AT

Conn. Historical Commission, 59 S. Prospect St., Hartford, CT

4 IDENTIFICATION

DESCRIBE VIEW, DIRECTION, ETC. IF DISTRICT. GIVE BUILDING NAME & STREET

PHOTO NO.

14 of 20

Collinsville Savings Society (136 Main St.), view northeast



UNITED STATES DEPARTMENT OF THE INTERIOR
NATIONAL PARK SERVICE

#### NATIONAL REGISTER OF HISTORIC PLACES PROPERTY PHOTOGRAPH FORM

FOR NPS USE ONLY

RECEIVED MAR 2 9 1976

DATE ENTERED JUN 2 3 1976

SEE INSTRUCTIONS IN HOW TO COMPLETE NATIONAL REGISTER FORMS

TYPE ALL ENTRIES -- ENCLOSE WITH PHOTOGRAPH

1 NAME

HISTORIC

Collinsville Historic District

AND/OR COMMON

2 LOCATION

CITY, TOWN

Canton

\_\_VICINITY OF

COUNTY

Connecticut

3 PHOTO REFERENCE

**PHOTO CREDIT** 

Stephen Raiche

DATE OF PHOTO

September, 1974

**NEGATIVE FILED AT** 

4 IDENTIFICATION

DESCRIBE VIEW, DIRECTION, ETC. IF DISTRICT, GIVE BUILDING NAME & STREET

5 Church Street, The Green, view west

PHOTO NO.

15 of 20



SCHOOL'N SHAWA

MPS-6/23/7

Form No. 10-301a (Rev. 10-74)

UNITED STATES DEPARTMENT OF THE INTERIOR NATIONAL PARK SERVICE

## NATIONAL REGISTER OF HISTORIC PLACES PROPERTY PHOTOGRAPH FORM

FOR NPS USE ONLY
RECEIVED MAR 2.9 1976

DATE ENTERED JUN 2.3 1976

SEE INSTRUCTIONS IN HOW TO COMPLETE NATIONAL REGISTER FORMS

TYPE ALL ENTRIES -- ENCLOSE WITH PHOTOGRAPH

1 NAME

HISTORIC

Collinsville Historic District

AND/OR COMMON

2 LOCATION

CITY, TOWN

Canton

\_\_VICINITY OF

county Hartford Connecticut

**3 PHOTO REFERENCE** 

**PHOTO CREDIT** 

Stephen J. Raiche

DATE OF PHOTO

September, 1974

**NEGATIVE FILED AT** 

Conn. Historical Commission, 59 S. Prospect St., Hartford, CT

4 IDENTIFICATION


DESCRIBE VIEW, DIRECTION, ETC. IF DISTRICT, GIVE BUILDING NAME & STREET

PHOTO NO.

16

School, 3 Spring Street, view southwest

49



UNITED STATES DEPARTMENT OF THE INTERIOR
NATIONAL PARK SERVICE

## NATIONAL REGISTER OF HISTORIC PLACES PROPERTY PHOTOGRAPH FORM

FOR NPS USE ONLY

RECEIVED

MAR 2 9 1976

JUN 2 3 1976

DATE ENTERED

SEE INSTRUCTIONS IN HOW TO COMPLETE NATIONAL REGISTER FORMS

TYPE ALL ENTRIES -- ENCLOSE WITH PHOTOGRAPH

1 NAME

HISTORIC

Collinsville Historic District

AND/OR COMMON

2 LOCATION

CITY, TOWN

Canton

\_\_\_VICINITY OF

Hartford

Connecticut

**3 PHOTO REFERENCE** 

**PHOTO CREDIT** 

C.A. Paine

DATE OF PHOTO

March, 1976

**NEGATIVE FILED AT** 

Conn. Historical Commission, 59 S. Prospect St., Hartford, CT

4 IDENTIFICATION

DESCRIBE VIEW, DIRECTION, ETC. IF DISTRICT, GIVE BUILDING NAME & STREET

PHOTO NO. 17 of 20

40 Center Street, view east



UNITED STATES DEPARTMENT OF THE INTERIOR
NATIONAL PARK SERVICE

## NATIONAL REGISTER OF HISTORIC PLACES PROPERTY PHOTOGRAPH FORM

FOR NPS	USE	ONLY			(42) - 429) (42) - 43) A	
122						
RECEIVE	D					
		MAR	9.0	1976		
DATE EN		199911 111	HIN	23	1976	

SEE INSTRUCTIONS IN HOW TO COMPLETE NATIONAL REGISTER FORMS

TYPE ALL ENTRIES -- ENCLOSE WITH PHOTOGRAPH

1 NAME

HISTORIC

Collinsville Historic D9strict

AND/OR COMMON

**2 LOCATION** 

CITY, TOWN

\_\_\_VICINITY OF

COUNTY Hartford STATE Connecticut

3 PHOTO REFERENCE

Canton

**PHOTO CREDIT** 

C.A. Paine

32 Canter Street, view east

**DATE OF PHOTO** 

March, 1976

NEGATIVE FILED AT Conn. Historical Commission, 59 S. Prospect St., Hartford, CT 06106

4 IDENTIFICATION

DESCRIBE VIEW, DIRECTION, ETC. IF DISTRICT, GIVE BUILDING NAME & STREET

PHOTO NO.

18 0720

INT: 2983-75



### UNITED STATES DEPARTMENT OF THE INTERIOR NATIONAL PARK SERVICE

## NATIONAL REGISTER OF HISTORIC PLACES PROPERTY PHOTOGRAPH FORM

FOR NP	SUSE	ONLY			
/3,					
RECEIV	4 2 46 60 15	an .			
	- 17	IAR 2	9 197	6	
DATE E	VTEREE	, JUN	123	1976	

SEE INSTRUCTION	IS IN HOW TO C	COMPLETE NA	ATIONAL I	REGISTER	FORMS
TY	PE ALL ENTRIES	ENCLOSE	WITH PH	OTOGRAPI	н

1	NA	ME

HISTORIC

Collinsville Historic District

AND/OR COMMON

#### **2 LOCATION**

CITY, TOWN

Canton

\_\_\_VICINITY OF

COUNTY

STATE

Hartford

Connecticut

#### 3 PHOTO REFERENCE

PHOTO CREDIT

C.A. Paine

DATE OF PHOTO

March, 1976

NEGATIVE FILED AT Conn. Historical Commission, 59 South Prospect St., Hartford,

### 4 IDENTIFICATION

DESCRIBE VIEW, DIRECTION, ETC. IF DISTRICT, GIVE BUILDING NAME & STREET

PHOTO NO.

190/20

33 Maple Avenue, view east



UNITED STATES DEPARTMENT OF THE INTERIOR
NATIONAL PARK SERVICE

## NATIONAL REGISTER OF HISTORIC PLACES PROPERTY PHOTOGRAPH FORM

FOR NPS	USEC	NLY			
RECEIVE	D N	IAR 2	9 197	76	
DATE EN	TERED	JUN	23	1975	

<b>SEE INSTRUC</b>	TIONS IN A	HOW TO	COMPLETE	NATIONAL	REGISTER	<b>FORMS</b>
	TYPE ALI	ENTRIE	S ENCLO	CE WITH DE	OTOCDAD	

1 NAME

HISTORIC

Collinsville Historic District

AND/OR COMMON

**2 LOCATION** 

CITY, TOWN

Canton

\_\_VICINITY OF

COUNTY Hartford STATE Connecticut

**3 PHOTO REFERENCE** 

PHOTO CREDIT

C.A. Paine

DATE OF PHOTO

March, 1976

**NEGATIVE FILED AT** 

Conn. Historical Commission, 59 S. Prospect St., Hartford, CT

06106

4 IDENTIFICATION

DESCRIBE VIEW, DIRECTION, ETC. IF DISTRICT, GIVE BUILDING NAME & STREET

PHOTO NO.

20 of 20

15 Collins Road, view northeast