
NPS Form 10-900 (January 1992) Wisconsin Word Processing Format (Approved 1/92)

United States Department of Interior National Park Service

National Register of Historic Places Registration Form



This form is for use in nominating or requesting determinations for individual properties and districts. See instructions in *How to Complete the National Register of Historic Places Registration Form* (National Register Bulletin 16A). Complete each item by marking "x" in the appropriate box or by entering the information requested. If an item does not apply to the property being documented, enter "N/A" for "not applicable." For functions, architectural classification, materials, and areas of significance, enter only categories and subcategories from the instructions. Place additional entries and narrative items on continuation sheets (NPS Form 10-900A). Use a typewriter, word processor, or computer, to complete all items.

1. Name of Property

historic name Zahn, Albert, House other names/site number Bird's Park

2. Location

street &	k number	8223 State	e Tr	unk H	ighway 57			N/A	not for p	ublication
city or	town	Baileys H	arb	or				N/A	vicinity	
state	Wisconsin	coo	le	WI	county	Door	code	29	zip code	54202

3. State/Federal Agency Certification

As the designated authority under the National Historic Preservation Act, as amended, I hereby certify that this \underline{X} nomination _ request for determination of eligibility meets the documentation standards for registering properties in the National Register of Historic Places and meets the procedural and professional requirements set forth in 36 CFR Part 60. In my opinion, the property \underline{X} meets _ does not meet the National Register criteria. I recommend that this property be considered significant _ nationally _ statewide X locally. (See continuation sheet for additional comments.)

Signature of certifying official/Title

3/27/2000

State or Federal agency and bureau

In my opinion, the property _ meets _ does not meet the National Register criteria. (_ See continuation sheet for additional comments.)

Signature of commenting official/Title

Date

State or Federal agency and bureau

	ark	Door	Wisconsin
Name of Property		County and State	
4. National Park Servi	ce Certification		- <u>/- // // // // // // // // // // // // /</u>
I hereby certify that the property is: Yentered in the National Register. See continuation sheet. determined eligible for the National Register. See continuation sheet. determined not eligible for the National Register. See continuation sheet. removed from the National Register.	Coloar 	H. Ball	5.11.00
other, (explain:)	Signature of the	Keeper	Date of Action
5. Classification			
Ownership of Property (check as many boxes as as apply)	Category of Property (Check only one box)	Number of Resources (Do not include previou in the count)	usly listed resources
X private	X building(s)	contributing r	oncontributing
public-local public-State	district	<u> </u>	buildings sites
public-State	structure site		structures
	object	13	objects
			total
Name of related multiple pr (Enter "N/A" if property not p listing. N/A		Number of contribution is previously listed in	
6. Function or Use			
Historic Functions (Enter categories from instru DOMESTIC/Single Dwellin		Current Functions (Enter categories from instruction DOMESTIC/Single Dwelling	
Historic Functions (Enter categories from instru		(Enter categories from instrue	
Historic Functions (Enter categories from instru DOMESTIC/Single Dwellin 7. Description	1g	(Enter categories from instruction DOMESTIC/Single Dwelling	
Historic Functions (Enter categories from instru DOMESTIC/Single Dwellin 7. Description Architectural Classification	ng	(Enter categories from instruction DOMESTIC/Single Dwelling Materials	
Historic Functions (Enter categories from instru DOMESTIC/Single Dwellin 7. Description Architectural Classification (Enter categories from instru	n n uctions)	(Enter categories from instruction DOMESTIC/Single Dwelling	
Historic Functions (Enter categories from instru DOMESTIC/Single Dwellin 7. Description Architectural Classification (Enter categories from instru	n n uctions) 20TH CENTURY	(Enter categories from instruction DOMESTIC/Single Dwelling Materials (Enter categories from instruction	
Historic Functions (Enter categories from instru- DOMESTIC/Single Dwellin 7. Description Architectural Classification (Enter categories from instru- LATE 19TH AND EARLY	n n uctions) 20TH CENTURY	(Enter categories from instruction DOMESTIC/Single Dwelling Materials (Enter categories from instruction Foundation CONCRETE walls CONCRETE	ctions)
Historic Functions (Enter categories from instru DOMESTIC/Single Dwellin 7. Description Architectural Classification (Enter categories from instru LATE 19TH AND EARLY	n n uctions) 20TH CENTURY	(Enter categories from instruction DOMESTIC/Single Dwelling Materials (Enter categories from instruction Foundation CONCRETE	ctions)

¹ The contributing resources consist of a residence, eight concrete piers, two concrete display stands, and three fieldstone landscape foundations.

Narrative Description (Describe the historic and current condition of the property on one or more continuation sheets.)

United States Department of the Interior National Park Service

NATIONAL REGISTER OF HISTORIC PLACES CONTINUATION SHEET

Section <u>7</u> Page <u>1</u>

Zahn, Albert, House/Bird's Park Door County, Wisconsin

Describe the historic and current condition of the property.

The Albert Zahn Residence/Bird's Park is located on the west side of STH 57 in the Doc County community of Baileys Harbor. The property is situated on a .96-acre lot the features scattered trees to the south and rather densely wooded tracts along the norther and western boundaries. Fourteen elements are associated with the property. These incluc the residence and thirteen objects that are separate from the house. All are considere to be contributing.

<u>Residence</u> (contributing, 1924):

Oriented on a north/south axis, this rather distinctive, concrete house was designed t its owner, artist Albert Zahn. Reportedly, Zahn mixed the concrete by hand in a wooden bc measuring 3' x 5'. He poured the concrete into molds for an 8"-inch wall, at which tim he added 4"- to 5"-long cedar blocks. The cedar was intended to help keep out moisture preventing the formation of frost inside the house. As for form, Zahn built this lc pitched, gable-roofed, rectangular residence on a raised basement, atop of which is slightly recessed main level; he subsequently added a cupola-like, centrally positione room as an upper level. The upper block--which also has a flat roof--is sided wit clapboard and trimmed with wooden corner boards, while the basement and main levels ar constructed with painted blue and white concrete, respectively. The latter two floor carry a small, central bay and enclosed porch along the south and west facades respectively; the two projections are individually capped with a stepped, false-from parapet similar to clapboard-sheathed parapets accenting the house's north and south en walls. In addition, the bay and enclosed porch are each punctuated with various openings including a door and windows. Fenestration throughout the remainder of the residenc largely consists of new, one-over-one-light, double-hung sashes. On the east elevation a sign above the porch roof denotes "BIRD'S PARK, BAILEYS HARBOR, WIS." The name i indicative of the many bird carvings Zahn sculpted and displayed around the house. Thes include four identical wooden birds adorning the top of each facade in the upper-leve block.

The primary (east) facade of the basement and main level block is symmetrical; below wide overhanging eaves, a pair of one-over-one, double-hung sashes at the main level flank each side of the centrally positioned main entrance. A single, one-over-one, double-hun sash is located at the basement level and is slightly off-centered beneath each of th previously described window pairs. As for the central entry, it includes a screen enclosed, original wooden panel/glass door. It is enveloped within a simple woode surround, which consists of board-and-batten siding with sidelights and a transom. Th flat-roof, open porch that projects beyond the entry includes a stepped, false-from parapet with clapboard siding; the hand-painted sign denoting "BIRD'S PARK" is centere above the parapet. Two square, wooden posts rise from simply carved, paneled piers of wooden plinths and support the plain porch entablature. Low railings with wooden baluster extend between each pier and the east facade. Rather dilapidated steps with an aggregat core and concrete finish access the entry porch. The steps do not feature a railing

NPS Form 10-900-a (8-86)

United States Department of the Interior National Park Service

NATIONAL REGISTER OF HISTORIC PLACES CONTINUATION SHEET

Section <u>7</u> Page 2_

Zahn, Albert, House/Bird's Park Door County, Wisconsin

however, an eroding, formerly painted concrete pier that resembles the wooden porch pier flanks each side at the mid-section of this series of eight steps. The steps appear to b centered on a slightly raised, concrete foundation. This rectangular base extends severa feet beyond each side of the entry porch and adjoins the east facade of the house at th basement level. Each half of the base to either side of the steps is divided horizontall into two sections; the rear portions individually consist of a solid concrete slab, whil the front sections are dug out to serve as flowerbeds. Both the northeast and southeas corners of the concrete base (the corners of each flowerbed) are decorated with a squaris concrete pier with a smooth cap. Initially, these piers--as well as those flanking the steps--served as pedestals for displaying Albert Zahn's sculpted artwork. His carvings wer undoubtedly the highlight of this otherwise plain front facade.

The south end wall is distinguished by a centered, three-sided, squarish bay that rise the height of the basement and main levels. The bay has a gabled roof; however, the gabl is obscured by a stepped, false-front, clapboard-sheathed parapet located above th central bay section. The bay parapet resembles the larger, parallel parapet that outline the entire south end wall. At the main level, the bay itself features wooden corner board around a series of four large, replacement, single-pane windows; the latter effectivel constitute the walls of each of the three sides, although some concrete is visible abov and below the windows. The basement level of the bay includes a similar series of fou windows on only the west and east sections. The openings are set within wooden surrounds which occupy the entire wall. The surrounds include projecting window heads that serve a a belt course, separating the basement and main levels. The remaining south section at th basement level is defined by a screen-enclosed, original wooden panel/glass door. The doc is encased within a wooden surround with sidelights and a vertically divided transom Aside from the bay, the only notable features along the south end wall include fou identical, symmetrically arranged windows; a single, one-over-one, double-hung sash flank each side of the bay at both the basement and main levels.

The rear (west) facade largely echoes the primary (east) facade; however, the rear porch which rests on an extended portion of the raised basement, is enclosed. The north an south sides of the enclosure consist of low, concrete walls topped with one-over-one double-hung sashes. Two wooden posts on wooden piers define the corners of the east side a screen-enclosed door surrounded by sidelights and a vertically divided transom occup the remaining space and shelter an original, wooden panel/glass door set within the wes wall of the house. Similar to the front porch, a stepped, false-front parapet outlines th flat-roof portion between the post supports. A series of approximately eight concret steps leads to the porch. A pair of concrete, pedestal-like piers flanks the base of th steps; the northern pier is almost completely destroyed. The more intact, southern pie adjoins a curved, concrete border that wraps around the house to the west side of th aforementioned south bay. The edging, which is approximately six-inches high, encloses garden area. The only remaining details regarding the rear porch include a single-pan window located at the basement level along the north and south sides.

The north end wall is identical to the south end wall, except the subject facade does no

NPS Form 10-900-a (8-86)

United States Department of the Interior National Park Service

NATIONAL REGISTER OF HISTORIC PLACES CONTINUATION SHEET

Section <u>7</u> Page 3_

Zahn, Albert, House/Bird's Park Door County, Wisconsin

feature a central bay.

The flat-roofed, cupola-like upper level is visible from all sides of the residence. The north, east and west facades of the block each feature a centered, one-over-one, double hung sash; the south facade has a wooden panel/glass door enclosed by a pair of ver narrow double doors. The doors lead to a small landing on the roof. As mentioned, a carve wooden bird resembling an eagle is centered above each facade's opening.

The interior is as modest as the exterior. An east/west staircase effectively divides the house in half. The south half of the raised basement level includes a living room with outside access provided by the door in the south bay; the north half features a kitche to the east and a bathroom to the west. The space under the front (east) porch is used for storage, while a laundry room occupies the rear porch area. Regarding the main level, hall surrounds the central staircase and accesses the enclosed rear porch. A sunroom : located in the south bay, with an adjacent bedroom occupying the south half of the house another bedroom and a bathroom define the north half. Lastly, steep steps lead to the cupola-like upper block, which consists of a small office.

As for modifications, exterior alterations are largely limited to window replacements while interior changes are more numerous. These include complete remodeling of the kitchen/bathrooms/laundry room, the resurfacing of all interior walls with what appear to be drywall and the installation of new tile flooring in the basement level ar carpeting throughout the main level/cupola-like upper block. These modification notwithstanding, the residence retains a significant amount of interior woodwork including the following: original doors; built-in cabinetry; wainscoting; the staircas and banister leading to the upper level; window and door surrounds; and narrow, panele ceilings. In addition, one of Zahn's whitewashed carvings (resembling the sculpted birc on the exterior of the upper block) remains on display in the main level hall.

<u>Concrete Piers</u> (contributing, ca. 1924):

Eight seemingly identical concrete piers parallel STH 57. Groupings of three of thes equidistant piers are located toward both the south and north ends of the property; th remaining two piers constitute a centrally positioned pair. The piers are similar to thos flanking the front entry steps. That is, the squarish objects each consists of a aggregate core that rises from a concrete slab plinth and features a smooth concrete top Observation suggests these piers were built when the house was erected and were likel once used as pedestals to display Zahn's artwork. Faded paint is apparent on the piers which are in various states of disrepair.

NPS Form 10-900-a (8-86)

United States Department of the Interior National Park Service

NATIONAL REGISTER OF HISTORIC PLACES CONTINUATION SHEET

Section <u>7</u> Page <u>4</u>

Zahn, Albert, House/Bird's Park Door County, Wisconsin

Concrete Display Stands (contributing, ca. 1924):

These two diagonally positioned objects are located near the southeast corner pier off the front entry porch. Although one of them lies in disrepair on the ground, the other remain standing. It consists of a battered concrete base that supports a rectangular, hollowe box, which is also constructed of concrete. A projecting concrete band envelops the boy however, most of the band is deteriorating. Similar to the concrete piers, it is though these display stands were built around the same time the house was erected, presumably for the purpose of exhibiting Zahn's sculptures.

<u>Fieldstone Landscape Foundations</u> (contributing, ca. 1924):

Three circular bases are located toward the northeast corner of the residence. Thes consist of fieldstone set in an aggregate mortar. The rings are less than one foot i height and each is wide enough to accommodate several mature coniferous trees. Thes landscape elements complement the concrete piers throughout the yard and are believed t date to the construction of the residence.

Albert Zahn House/Bird's Park

Name of Property

Door

Wisconsin

County and State

8. Statement of Significance

Applicable National Register Criteria

(Mark "x" in one or more boxes for the criteria qualifying the property for the National Register listing.)

- A Property is associated with events that have made a significant contribution to the broad patterns of our history.
- \underline{X} B Property is associated with the lives of persons significant in our past.
- \underline{X} C Property embodies the distinctive characteristics of a type, period, or method of construction or represents the work of a master, or possesses high artistic values, or represents a significant and distinguishable entity whose components lack individual distinction.
- ____ D Property has yielded, or is likely to yield, information important in prehistory or history.

Criteria Considerations

(Mark "x" in all the boxes that apply.)

Property is:

- ____A owned by a religious institution or used for religious purposes.
- ___B removed from its original location.
- <u>C</u> a birthplace or grave.
- ___D a cemetery.
- ___F a commemorative property.
- ___ G less than 50 years of age or achieved significance within the past 50 years.

Areas of Significance (Enter categories from instructions)

ART

ARCHITECTURE

Period of Significance

1924-1950 (2)

Significant Dates

N/A

Significant Person (Complete if Criterion B is marked)

Zahn, Albert

Cultural Affiliation

N/A

Architect/Builder

Zahn, Albert (b)

Narrative Statement of Significance

(Explain the significance of the property on one or more continuation sheets.)

² The period of significance begins with the date of construction of the residence, and concludes with the year Albert Zahn vacated the property.

United States Department of the Interior National Park Service

NATIONAL REGISTER OF HISTORIC PLACES CONTINUATION SHEET

Section <u>8</u> Page 1

Zahn, Albert, House/Bird's Park Door County, Wisconsin

Explain the significance of the property.

Statement of Significance:

The Albert Zahn Residence/Bird's Park was evaluated for the National Register unde Criteria A, B and C. No evidence was found to support eligibility under Criterion A. Wit regard to Criterion B, the subject property is locally significant due to its associatie with Albert Zahn, a primitive artist whose work dates from the early- to mid-twentiet century. Additionally, the poured concrete method of construction offers a potential unique, vernacular interpretation of design using a modern building material, thu suggesting eligibility under Criterion C.

Historical Background:

Baileys Harbor was the first village site white settlers chose on the Door peninsula. The village was the nucleus of Baileys Harbor Township, which was officially organized in 180 and enlarged in 1871. But the creation of the township occurred over a dozen years after the namesake of both the township and village initially discovered the area's exceller harbor off Lake Michigan.³

Captain Justice Bailey navigated a schooner owned by Milwaukee industrialist Alansc Sweet. The cargo typically included stone and lumber, while the destination commonly we Detroit. In 1848, Bailey was returning to Milwaukee after shipping goods to either Detro: or Buffalo--sources are conflicting. Regardless, it is known that Bailey encountered storm on Lake Michigan while he was off the shore of present-day Door County. The situation compelled him to consider seeking shelter in a large harbor he noticed on the east coast of the peninsula. Although navigation charts were sketchy regarding the harbor depth and accessibility, Bailey risked piloting the vessel toward that point. Not only we the harbor deep enough to lay anchor, but pine trees along the shoreline provide protection from the treacherous weather. Waiting out the storm for several days, Baile discovered that his safe haven consisted of abundant timber stands and stone ridgesresources he knew would interest his employer. Thus, along with favorable stories of the harbor--a harbor that fellow navigators quickly dubbed after Bailey--the captain brough samples of the area's resources to Mr. Sweet in Milwaukee.⁴

An ambitious entrepreneur, Sweet recognized the potential profit these natural resource represented in the building industry. Therefore, in 1849, he bought a 125-acre tract near the building industry.

³Hjalmar Rued Holand, Old Peninsula Days: Tales and Sketches of the Door County Peninsula, 3d e (Ephraim, WI: Pioneer Publishing Co., 1925), 232; History of Northern Wisconsin (Chicago: Western Historic, Co., 1881), 266.

⁴Holand, Old Peninsula Days, 232-33; Mary Ann Johnson, A Mini Historical Walk of Downtown Baileys Harb (Baileys Harbor, WI[?]: Baileys Harbor Historical Research Foundation, 1995), 1; James B. Hale, Going for t. Mail: A History of Door County Post Offices (Green Bay, WI: Brown County Historical Society, 1996), 8.

United States Department of the Interior National Park Service

NATIONAL REGISTER OF HISTORIC PLACES CONTINUATION SHEET

Section <u>8</u> Page 2

Zahn, Albert, House/Bird's Park Door County, Wisconsin

the harbor Bailey discovered. Sweet wasted no time tapping the resources, sending men t build a sawmill and a stone quarry; they also constructed a pier, from which 2,500 corc of wood were shipped to Milwaukee in 1850. At this time, workers built six log houses ar created the first road on the peninsula, which extended from the harbor to the Green Ba shore. These developments boded well for the fledgling village; moreover, they were trul significant for Door County, which had not been officially organized up to this point Indeed, to bolster the success of his village, Sweet not only initiated the separation c Door County from Brown County in 1851, but had his village established as the new county seat, complete with a lighthouse erected with the aid of a government contract. Swee originally named the village "Gibraltar," symbolic of the area's rocky ledges; however "Baileys Harbor" already had been a formal moniker, which served as the ultimat designation.⁵

As quickly as the fortunes of the village soared, they slid. Sweet's interest inexplicabl vanished; fire destroyed the sawmill, while the pier and log houses deteriorated. In th throes of this downturn, Sturgeon Bay replaced Baileys Harbor as the county seat in 1857 Still, the natural advantages of the area attracted subsequent stone and lumbe entrepreneurs, respectively including A. K. Sea and Joseph Smith ("Cedar King of Doc County"). In particular, a lively lumber/shipping trade emerged by the 1870s. Woodcutter lived alongside fishermen, who plied the harbor's coast, and among farmers, who bega settling inland. With a population of four hundred in 1879, the Village of Baileys Harbo featured a flour- and sawmill, two general stores, two hotels, and two piers; carpenters blacksmiths and shoemakers offered services in the village, which had been established a a post office as early as 1860. In addition to many of the latter services and shops, th village included several saloons and a shingle mill by 1895.⁶

Despite this growth, market gluts and nationwide financial panics continually plagued th village's lumber/shipping industry; timber depletion effectively destroyed it. A population figures fluctuated between 150 and 300 from 1895 to 1927, the village becam more of an agricultural support center as the township increasingly relied on farming Furthermore, the village began to reflect Door County's evolution as a vacatio destination, featuring the Evergreen Camp Summer Resort, the Old Homestead Inn and th Scenic Grove Resort, all by 1917. By mid-century, there were at least twice as man accommodations--not including trailer camps and Camp Henry Graas for Boy Scouts--whil popular tourist attractions included an eighteen-hole golf course as well as the subjec property, popularly known as Bird's Park. The recreation/resort industry remains

⁵Holand, Old Peninsula Days, 234-36; Johnson, Downtown Baileys Harbor, 1; Hale, Going for the Mail, 8 History of Northern Wisconsin, 255.

⁶Holand, Old Peninsula Days, 237-41; Johnson, Downtown Baileys Harbor, 1; Hale, Going for the Mail, 8 Barbara Wyatt, ed., Cultural Resource Management in Wisconsin (Madison, WI: Historic Preservation Division, Stat Historical Society of Wisconsin, 1986), vol. 2, Industry, 18/2; Wisconsin State Gazetteer and Business Directory 1879 (Milwaukee: William Hogg, 1879), 83-84; Wisconsin State Gazetteer and Business Directory, 1895-185 (Chicago: R. L. Polk & Co., 1895), 162.

United States Department of the Interior National Park Service

NATIONAL REGISTER OF HISTORIC PLACES CONTINUATION SHEET

Section	8	Page _3	

Zahn, Albert, House/Bird's Park Door County, Wisconsin

significant aspect of the village's economy. For instance, as recently as 1996, the village offered charter fishing boats, a wildflower preserve known as The Ridges, a hiking an birding facility called Ridge's Sanctuary and numerous galleries, shops, restaurants an lodges. In addition, the village serves an important municipal function, housing the tow hall for the civil town of Baileys Harbor, which had a population of approximately eigh hundred in 1996.⁷

Resource-Specific History:

Perhaps the most intriguing aspect of the residence is the history of its builder ar owner, Albert Zahn. A German immigrant, he arrived in Door County when he was twelve year old. He spent much of his adult life dairy farming and, after retiring at the age (sixty, Zahn moved to Baileys Harbor. Along with his wife, Louise, he began to build the extant concrete house in 1924. The relatively odd appearance of the residence in an are of vernacular farmhouses was an indication of Zahn's ingenuity. This trait was furthe illustrated when Zahn, displeased with the cost of electricity, opted to install a wir charger on the roof. He used a gasoline engine for alternative power on windles occasions. Yet, the extent of his creative spirit was most evident through his hobby a a wood carver.⁸

Zahn was a skilled woodworker. Indeed, he had had experience as a carpenter and helped hi nephew, August Zahn, erect a blacksmith shop and half-timber/stovewood house in Bailey Harbor. But Albert's first experience in woodworking occurred in Germany, where he care for geese. This occupation undoubtedly inspired many of the bird carvings he began to mal as he whiled away cold Wisconsin nights. Other subjects included fish, deer, totem poles angels and Biblical characters. Louise generally painted his carvings, which ultimatel represented part of his image of an ethereal afterlife. Zahn dubbed his concrete hon "Bird's Park," which served as the backdrop for this vision and all of his carvings; H displayed his small birds on the vertical posts that are still extant in the front yar of the property. Historic photographs illustrate the profusion of carvings that he place

⁸Johnson, "Carvings of Albert Zahn;" Madeline Tourtelot, "Artists Around," The Door County Advocate, August 1968, Newspaper clipping in "Baileys Harbor History" Vertical File, located at the Baileys Harbor Branch Door County Public Library, Baileys Harbor, WI.

⁷Holand, Old Peninsula Days, 237-41; History of Northern Wisconsin, 266-67; Wisconsin State Gazettee. 1895-1896, 162; Polk's Wisconsin State Gazetteer and Business Directory, 1903-1904 (Chicago: R. L. Polk & Co 1901), 192; R. L. Polk & Co.'s Wisconsin State Gazetteer and Business Directory, 1907-1908 (Chicago: R. L. Pol & Co., 1907), 201; Polk's Wisconsin State Gazetteer and Business Directory, 1917-1918 (Detroit: R. L. Polk & Co 1917), 168; Polk's Wisconsin State Gazetteer and Business Directory, 1919-1920 (Detroit: R. L. Polk & Co., 1919 172; Polk's Wisconsin State Gazetteer and Business Directory, 1927-1928 (Detroit: R. L. Polk & Co., 1927), 13 35; Hjalmar Rued Holand, History of Door County Wisconsin: The County Beautiful, 2 vols. (Chicago: S. J. Clar) Publishing Co., 1917), 1:173; Tourist Map of Door County, Wisconsin, with Directory of Summer Resorts (n.p Door County Chamber of Commerce, ca. 1950[?]); Mary Ann Johnson, "Carvings of Albert Zahn found in maje museums," The Door County Advocate, 15 October 1993; State of Wisconsin 1997-1998 Blue Book (Madison, WI: Stat "Door of Wisconsin, 1979), 729; County's Bailey's Harbor," Website at http:/ doorcountyvacations.com/Communities/BH.html, accessed 13 February 1998.

United States Department of the Interior National Park Service

NATIONAL REGISTER OF HISTORIC PLACES CONTINUATION SHEET

Section <u>8</u> Page 4

Zahn, Albert, House/Bird's Park Door County, Wisconsin

around the yard and on the building itself, creating a unique, visionary spectacle. At of time, Zahn sold his bird carvings for thirty-five cents each, a price based on the amoun of time it had taken him to whittle them. However, his folk carvings eventually receive far more than local recognition. Long after Zahn died in 1953, a newspaper account wa written, describing how his "mystical figures were all sold to the Merchandise Mart : Chicago. The power of his art was its ability to document, describe and reflect on the form and meaning of human experience and visions." A greater national stage for Zahn's wor was set as some of his carvings have been displayed at the Art Institute of Chicago an New York's Guggenheim Museum. The Art Institute retains in its permanent collection or of Zahn's pieces, titled "Figure with Birds" (circa 1940-1950); the artwork consists of woman and four birds, carved from white pine and painted.⁹

Zahn's work differs somewhat from the well-known folk art in Wisconsin of the period Unlike the larger scale religiously inspired grottoes and patriotic figures erected aroun Wisconsin, Zahn's creations were smaller and not permanently installed. However, Zah shared with these artists the creation of a mythic vision at his residence. And, i contrast to his house, built of the concrete material favored by many folk artists, Zah used wood for many of his carvings. However, he is similar in other respects to Wiscons: folk artists. Like many of them, Zahn came to art later in life after pursuing an earlie profession and he created his art out of found materials. He was also an immigrant perhaps recalling in his life and work the northern European folk decorative traditior

As for the concrete house that served as the original showcase for Zahn's craft, Alber left it vacant after Louise died in 1950. Vandals lifted some of the remaining carvings In more recent times, Bobby McCullough purchased the property, attempting to return it t its visionary appearance. This would entail tracking down and acquiring original carvings which reportedly have been auctioned for as much as \$1,200 each.¹⁰ At present, the hous is in good condition and still carries Zahn's sign denoting the site as "Bird's Park Baileys Harbor, Wis." Furthermore, several bird carvings remain. Despite the loss of son of Zahn's carvings as a result of vandalism, the property's lengthy association with th artist meets the requirements for eligibility under Criterion B. This is the property mos closely associated with Zahn's artistic career.

Architecture:

The subject dwelling illustrates poured concrete construction, also called monolithi concrete construction. The poured concrete walls of the residence take on the appearanc of the formwork Zahn constructed. The imprint of the formwork provides the walls wit

⁹Johnson, "Carvings of Albert Zahn"; Reference staff at the Art Institute of Chicago, Telepho conversation with Lena L. Sweeten, 17 February 1999, Notes on file at Heritage Research, Ltd, Menomonee Fall: WI; Tourtelot, "Artists Around."

¹⁰Johnson, "Carvings of Albert Zahn"; Tourtelot, "Artists Around."

United States Department of the Interior National Park Service

NATIONAL REGISTER OF HISTORIC PLACES CONTINUATION SHEET

Section _	8	Page _5	Zahn,	Albert,	House	e/Bird's Park
				Door Cou	inty,	Wisconsin

texture and with visible horizontal markings. While other examples of the period usin this technique were often coated with stucco, Zahn's home provides a clear display of it construction method. One of the problems of the poured concrete wall was making th building or structure frost proof. Zahn addressed this issue by adding cedar blocks with: the walls.

The subject property is notable both for its use of concrete construction, as well as th vernacular nature of the dwelling's design. By the early decades of the twentieth century mass production had increasingly diminished the need for vernacular constructic techniques and building design. Nevertheless, Zahn's homemade concrete walls render hi residence a locally significant, vernacular interpretation of a modern constructic material. As a result, it is eligible for listing under Criterion C.¹¹

<u>Summary</u>:

"Bird's Park" is eligible for the Register under Criterion C as an example of poure concrete construction. Even more significant, the house is clearly the best extar resource directly associated with the nationally recognized artwork of Albert Zahn, thu meeting the requirements of Criterion B.

1950 marks the year that Zahn left the house after the death of his wife Louise. Becaus of the close proximity of the 50 year mark, the property is being nominated for the spa of years that Zahn built and occupied the house, 1924-1950.

¹¹Wyatt, Cultural Resource Management, Vol. 2, Architecture, 4/8-9.

Name of Property

9. Major Bibliographic References

(Cite the books, articles, and other sources used in preparing this form on one or more continuation sheets.)

Previous Documentation on File (National Park Service): Primary location of additional data: preliminary determination of individual X State Historic Preservation Office Other State Agency listing (36 CFR 67) has been requested _ previously listed in the National Federal Agency Register Local government previously determined eligible by University the National Register Other designated a National Historic Name of repository: landmark _ _ _ _ _ recorded by Historic American Buildings Survey #_____ recorded by Historic American Engineering Record # 10. Geographical Data Acreage of Property less than one acre UTM References (Place additional UTM references on a continuation sheet.) 3 1 1/6 4/9/0/3/0/0 4/9/9/0/6/2/0 Zone Northing Easting Zone Easting Northing 2 4 Zone Zone Easting Northing Easting Northing

Verbal Boundary Description (Describe the boundaries of the property on a continuation sheet)

Boundary Justification (Explain why the boundaries were selected on a continuation sheet)

11. Form Prepared By								
name/title	Lena L. Sweeten, Laura Abing, Traci E.	Schnel						
organization	Heritage Research, LTD.			date	9/27/99			
street & number	N89 W16785 Appleton Avenue			telephone	414 251-7792			
city or town	Menomonee Falls	state	Wisconsin	zip code	53051			

Wisconsin

County and State

See Continuation Sheet

Door

United States Department of the Interior National Park Service

NATIONAL REGISTER OF HISTORIC PLACES CONTINUATION SHEET

Section 9 Page 1

Zahn, Albert, House/Bird's Park Door County, Wisconsin

Major Bibliographical References:

- "Door County's Bailey's Harbor." Website at http://doorcountyvacations.com/Communitie. BH.html. Accessed 13 February 1998.
- Hale, James B. Going for the Mail: A History of Door County Post Offices. Green Bay, W Brown County Historical Society, 1996.
- History of Northern Wisconsin. Chicago: Western Historical Co., 1881.
- Holand, Hjalmar Rued. History of Door County Wisconsin: The County Beautiful. 2 vol. Chicago: S.J. Clarke Publishing Co., 1917.

_____. Old Peninsula Days: Tales and Sketches of the Door County Peninsula. 3d e Ephraim, WI: Pioneer Publishing Co., 1925.

Johnson, Mary Ann. "Carvings of Albert Zahn found in major museums." The Door Coun Advocate, 15 October 1993.

. A Mini Historical Walk of Downtown Baileys Harbor. Baileys Harbor, (WI): Bailey Harbor Historical Research Foundation, 1995.

- Radford, William A. <u>Radford's Cement Houses and How to Build Them</u>. Chicago: Radfo: Architectural Company, 1909.
- Reference staff at the Art Institute of Chicago. Telephone conversation with Lena J Sweeten, 17 February 1999. Notes on file at Heritage Research, Ltd., Menomone Falls, WI.
- State of Wisconsin 1997-1998 Blue Book. Madison, WI: State of Wisconsin, 1997.
- Tourist Map of Door County, Wisconsin, with Directory of Summer Resorts. n.p.: Door Count Chamber of Commerce, ca. 1950(?).
- Tourtelot, Madeline. "Artists Around." The Door County Advocate. 1 August 1968. Newspape clipping in "Baileys Harbor History" Vertical File, located at the Baileys Harbo Branch, Door County Public Library, Baileys Harbor, WI.
- Wisconsin State Gazetteer and Business Directory. Variously published volumes from 187 to 1928 cited in report. See individual footnotes for specific citations.
- Wyatt, Barbara, ed. Cultural Resource Management in Wisconsin. 3 vols. Madison, WJ Historic Preservation Division, State Historical Society of Wisconsin, 1986.

NPS Form 10-900-a (8-86)

United States Department of the Interior National Park Service

NATIONAL REGISTER OF HISTORIC PLACES CONTINUATION SHEET

Section 10 Page 1

Zahn, Albert, House/Bird's Park Door County, Wisconsin

Verbal Boundary Description

Beginning at the east corner of the south, property line, proceed in a generally nort northeast direction 233.09 ft, thence west 181.3 ft, thence in a generally south/southea direction 230.42 ft, thence 181.75 ft to the point of beginning.

Boundary Justification

The boundary lines coincide with the existing property lines and encompass an appropria historical setting.

Albert Zahn House/Bird's Park	Door	Wisconsin	
Name of Property	County and State		

Additional Documentation

Submit the following items with the completed form:

Continuation Sheets

MapsA USGS map (7.5 or 15 minute series) indicating the property's location.A sketch map for historic districts and properties having large acreage or numerous resources.

Photographs Representative black and white photographs of the property.

Additional Items (Check with the SHPO or FPO for any additional items)

Property Owner								
Complete this item	at the request of SHPO or FPO.)							
name/title	Robert McCullough	•						
organization				date	10/9/98			
street&number	6123 SE Reed College Place			telephone	(503) 771-5090			
city or town	Portland	state	OR	zip code	97202			

Paperwork Reduction Act Statement: This information is being collected for applications to the National Register of Historic Places to nominate properties for listing or determine eligibility for listing, to list properties, and to amend existing listings. Response to this request is required to obtain a benefit in accordance with the National Historic Preservation Act, as amended (16 U.S.C. 470 et seq.).

Estimated Burden Statement: Public reporting burden for this form is estimated to average 18.1 hours per response including time for reviewing instructions, gathering and maintaining data, and completing and reviewing the form. Direct comments regarding this burden estimate or any aspect of this form to the Chief, Administrative Services Division, National Park Service, P.O. Box 37127, Washington, DC 20013-7127; and the Office of Management and Budget, Paperwork Reductions Projects, (1024-0018), Washington, DC 20503.

United States Department of the Interior National Park Service

NATIONAL REGISTER OF HISTORIC PLACES CONTINUATION SHEET

Section Photos Page 1

Zahn, Albert, House/Bird's Park Door County, Wisconsin

ALBERT ZAHN RESIDENCE/BIRD'S PARK (Perspective view) 8223 STH 57 BAILEYS HARBOR, Door County, WI Photo by Lena L. Sweeten February 1999 Negative at SHSW View to Northwest Photo #1 of 8 ALBERT ZAHN RESIDENCE/BIRD'S PARK (South and east facades) 8223 STH 57 BAILEYS HARBOR, Door County, WI Photo by Lena L. Sweeten February 1999 Negative at SHSW View to West/Northwest Photo #2 of 8 ALBERT ZAHN RESIDENCE/BIRD'S PARK (South and west facades) 8223 STH 57 BAILEYS HARBOR, Door County, WI Photo by Lena L. Sweeten February 1999 Negative at SHSW View to North/Northeast Photo #3 of 8 ALBERT ZAHN RESIDENCE/BIRD'S PARK (North and west facades) 8223 STH 57 BAILEYS HARBOR, Door County, WI Photo by Lena L. Sweeten February 1999 Negative at SHSW View to South/Southeast Photo #4 of 8 ALBERT ZAHN RESIDENCE/BIRD'S PARK (Porch detail) 8223 STH 57 BAILEYS HARBOR, Door County, WI Photo by Lena L. Sweeten February 1999 Negative at SHSW View to West Photo #5 of 8

OMB No. 1024-0018

NPS Form 10-900-a (8-86)

United States Department of the Interior National Park Service

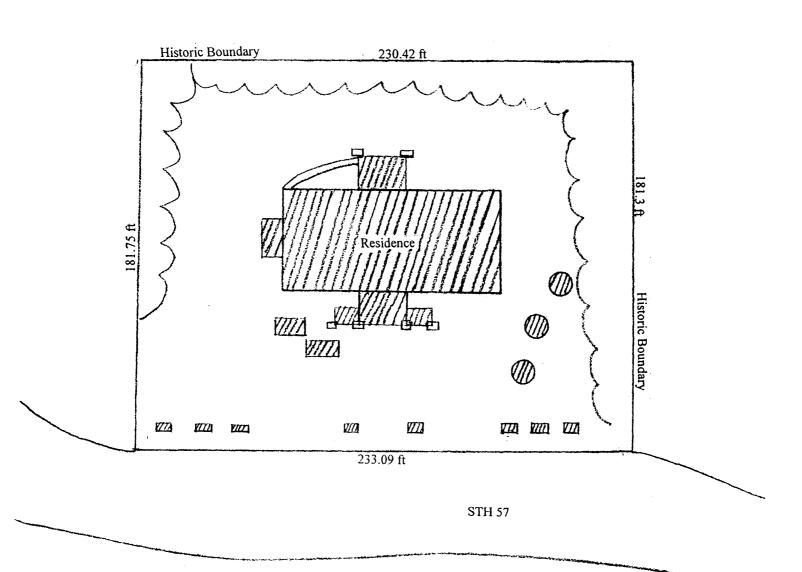
NATIONAL REGISTER OF HISTORIC PLACES CONTINUATION SHEET

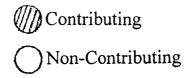
Section Photos Page 2

Zahn, Albert, House/Bird's Park Door County, Wisconsin

ALBERT ZAHN RESIDENCE/BIRD'S PARK (Interior: rear entry) 8223 STH 57 BAILEYS HARBOR, Door County, WI Photo by Lena L. Sweeten February 1999 Negative at SHSW View of Rear entry Photo #6 of 8 ALBERT ZAHN RESIDENCE/BIRD'S PARK (Interior: bird carving) 8223 STH 57 BAILEYS HARBOR, Door County, WI Photo by Lena L. Sweeten February 1999 Negative at SHSW View of Bird carving Photo #7 of 8 ALBERT ZAHN RESIDENCE/BIRD'S PARK (Interior: door, upper level) 8223 STH 57 BAILEYS HARBOR, Door County, WI Photo by Lena L. Sweeten February 1999 Negative at SHSW View of Door Photo #8 of 8

Albert Zahn House Bird's Park Town of Baileys Harbor Door County, WI





Key

Concrete Pier

Concrete Display Stand


Fieldstone Landscape Foundation

4**5** ft Ō (Approximate)

V

"Carvings of Albert Zahn found in major museums" The Door County Advocate, n.d., p.2


HISTORIC PHOTOGRAPH #1 Albert Zahn House/Birds Park Baileys Harbor, Door Co., WI



"Door County tis of Thee", Green Bay Press Gazette, special insert, n.p., n.d.

HISTORIC PHOTOGRAPHS #2 Albert Zahn House/Birds Park Baileys Harbor, Door Co., WI

.



"Artists Around" The Door County Advocate 1 Aug. 1968, n.p.

HISTORIC PHOTOGRAPH #3 Albert Zahn House/Birds Park Baileys Harbor, Door Co., WI

