


Form No. 10-301a (Rev. 10-74)

> UNITED STATES DEPARTMENT OF THE INTERIOR NATIONAL PARK SERVICE

# NATIONAL REGISTER OF HISTORIC PLACES PROPERTY PHOTOGRAPH FORM



### SEE INSTRUCTIONS IN HOW TO COMPLETE NATIONAL REGISTER FORMS TYPE ALL ENTRIES -- ENCLOSE WITH PHOTOGRAPH

1	NAME		
	HISTORIC	Palmer-Marsh	House
	AND/OR COMMON	Palmer-Marsh	House
2	LOCATIO	N	
	CITY, TOWN	Bath	VICINITY OF Beaufort COUNTY North Carolina
3	PHOTO R	EFERENCE	
	PHOTO CREDIT PO	lly M. Rettig	, Landmark Review Project DATE OF PHOTO February, 1975
	NEGATIVE FILED AT	Historic Sites	s Survey, NPS, 1100 L Street NW, Washington, D.C.
4	IDENTIFI	CATION	
4	PO NEGATIVE FILED AT	Historic Sites	, Landmark Review Project February, 1975

DESCRIBE VIEW, DIRECTION, ETC. IF DISTRICT, GIVE BUILDING NAME & STREET

PHOTO NO.

1

west end and south (front) elevation




Form No. 10-301a (Rev. 10-74)

> UNITED STATES DEPARTMENT OF THE INTERIOR NATIONAL PARK SERVICE

# NATIONAL REGISTER OF HISTORIC PLACES PROPERTY PHOTOGRAPH FORM

east end and north (rear) elevation



### SEE INSTRUCTIONS IN HOW TO COMPLETE NATIONAL REGISTER FORMS TYPE ALL ENTRIES -- ENCLOSE WITH PHOTOGRAPH


нізто	RIC	Palmer-Marsh House
AND/0	OR COMMO	Palmer-Marsh House
LO	CATIO	ON
CITY, 1	rown	BathVICINITY OF Beaufort COUNTY North Carolina
PH	ΟΤΟΙ	REFERENCE
РНОТ	CREDIT	Polly M. Rettig, Landmark Review Project DATE OF PHOTO February, 1975
NEGA	TIVE FILED	AT Historic Sites Survey, NPS, 1100 L Street NW, Washington, D.C.



Form No. 10-301a (Rev. 10-74)

> UNITED STATES DEPARTMENT OF THE INTERIOR NATIONAL PARK SERVICE

# NATIONAL REGISTER OF HISTORIC PLACES PROPERTY PHOTOGRAPH FORM



		SEE INSTRUCTI	ONS IN <i>HOW TO CO</i> TYPE ALL ENTRIES -	MPLETE NA	<i>TIONAL REGISTER FORMS</i> WITH PHOTOGRAPH	
1	NAME					
	HISTORIC	Palmer-Marsh	House			
	AND/OR COMM	on Palmer-Marsh	Nouse			
24 A			nouse			
•2	LOCATI	ON				
	CITY, TOWN	Bath	VICINITY OF	Beaufort	COUNTY STATE North Carolina	
3	РНОТО	REFERENCI	E			
	PHOTO CREDIT	Polly M. Retti	g, Landmark Revi	ew Project	DATE OF PHOTO February, 1975	
	NEGATIVE FILED	AT Historic Si	tes Survey, NPS,	1100 L Str	reet NW, Washington, D.C.	
4	IDENTI	FICATION				

DESCRIBE VIEW, DIRECTION, ETC. IF DISTRICT, GIVE BUILDING NAME & STREET

#### PHOTO NO. 3

rear yard from east showing reconstructed well house and smokehouse with former blacksmith shop beyond

INT: 2983-75



	UNITED STATES DEPARTMENT OF THE INTERIOR NATIONAL PARK SERVICE	state North Carolina		
	NATIONAL REGISTER OF HISTORIC PLACES			
	PROPERTY PHOTOGRAPH FORM	Beaufort FOR NPS USE ONLY		
S	(Type all entries - attach to or enclose with photograph)	ENTRY NUMBER DATE		
z	1. NAME	10,2.32.0006 R/26/70		
0	COMMON: Palmer-Marsh House			
-	AND/OR HISTORIC:			
L U	2. LOCATION STREET AND NUMBER:			
D D	Main Street			
R	Bath			
F	STATE: CODE COUNTY:	CODE		
S	North Carolina 37 Beauf 3. PHOTO REFERENCE	ort 013		
Z	PHOTO CREDIT: Madlin Futrell			
-	DATE OF PHOTO: March, 1964			
ш	NEGATIVE FILED AT: State Department of Archives and History			
S	4 IDENTIFICATION	A WERE		
	Describe view, Direction, etc. The north side of the Palmer-Marsh House 0161 97, d35 DIALANH			



Bath,	North	1 Caro	lina	1		
Palmer	-Mars	sh Hous	se			
Conder	nsing	units	in	relation	to	house

~

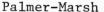






s	e
t	t

п.
тı



**				
н	$\sim$	1	ъ	0
11	υ	τ	1	-

Bath,	North
-------	-------

<b>^</b>	1.
Caro	lina



Bath,	North	Caro!	lina	
Palmer-Marsh House				
Inters	torsho	wing	supply	gril
hoard		0		0

le in base-