S Z Z ш

Form 10-300 (Dec. 1968)

UNITED STATES DEPARTMENT OF THE INTERIOR NATIONAL PARK SERVICE

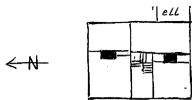
NATIONAL REGISTER OF HISTORIC PLACES INVENTORY - NOMINATION FORM

STATE:	
Rhode Island	
COUNTY:	_
Bristol	
FOR NPS USE ONLY	

(Type all entries - complete applicable section	ıs)	MAY 3 1 19	7 Z	- -					
1. NAME		1	1						
COMMON: Reynolds (Joseph) House		61711	8/						
AND/OR HISTORIC:	(6)	7 2 /	2 (0)						
75 (g. 100 and	/4°.	7 7 7 8	2.						
2. LOCATION		27. 4	2 6						
STREET AND NUMBER:	4	66	,沙门						
956, Hope Street									
CITY OR TOWN: Bristol									
Rhode Island, 02809	COUNTY: Bristol	SILLI	00						
3. CLASSIFICATION			'						
CATEGORY (Check One) OWNERSHIP		STATUS .	ACCESSIBLE						
District Building K Public Public Acquisition	on: Occu	pied X	res:						
Site Structure Private I In Process	1	cupied 🔲	Restricted						
Both Being Consid	lered 🗌 Prese	rvation work	Unrestricted						
Object Object	i	n progress 🗖 ∫ N	١٥:	X					
PRESENT USE (Check One or More as Appropriate)									
Agricultural Government Park	Transport	ation [] C	Comments						
Commercial Industrial Private Residence	Other (Sp		Johnnelitz						
Educational Military Religious	Other (st	recity)		-					
Entertainment Museum Scientific		-							
4. OWNER OF PROPERTY OWNERS NAME:									
Robert H. Zexter and Nancy Zexter									
STREET AND NUMBER:									
956, Hope Street			• •	Ì					
CITY OR TOWN:	STATE:		CODE	(5)					
Bristol,	Rhode I	[sland	111	TAT					
5. LOCATION OF LEGAL DESCRIPTION				ı,					
COURTHOUSE, REGISTRY OF DEEDS, ETC:				1					
Town Hall		•	4						
STREET AND NUMBER:				1					
Court Street									
CITY OR TOWN:	STATE		CODE	C					
Bristol	Rhode I	sland	44	COUNTY					
APPROXIMATE ACREAGE OF NOMINATED PROPERTY: less th	an one acre			17:					
6. REPRESENTATION IN EXISTING SURVEYS									
TITLE OF SURVEY:									
Not yet so represented				3					
DATE OF SURVEY: Federal	State Co	ounty 🗌 Loc	al 🗌	MAY ENT					
DEPOSITORY FOR SURVEY RECORDS:				ယ္ကြ					
STREET AND NUMBER:				197					
CATA AS TOWN	ISTATE.			3 5					
CITÝ OR TOWN:	STATE:		CODE						

CONDITION					(Chec	k One)			
Ex	xcellent 🔲	Good	▼ Fo	sir 🔲.	Deterior	ated 📋	Ruins [Unexposed	ı 🗀
WITECDITY		(Che	ck One)				(0	Check One)	
INTEGRITY	Altered	K	Unal	tered [ן ו	Мо	ved 🗌	Original :	Site 🔀

This house, begun in 1698 by Joseph Reynolds, is a timber and clapboard structure, five bays wide, on a stone for ndation. The main portion of the house has a salt-box side silhouette, for the gable roof, which is above three full storeys at the front, slopes down to a point less than two storeys above ground at the rear of the house. Across the front of the house the eaves cornice projects above a plaster cove, following English XVII Century examples. It is built on a centre-hall, four-room plan with two interior chimneys: Ethind the first floor's two front rooms and hall the original kitchen and store-roomrun across the back of the house in the low portion of the salt-box." A wooden two-storey ell-perhaps as old as the main house-extends from the rear of the house and was originally entered from the kitchen.



Over two-and-a-half centuries the house has had various minor modernisations or modifications (a pedimented, fanlighted front door, enlarged windows with six-over-six-pane sashes, some new interior doors etc.) and some enlargement and minor changes in plan (a brick extension to the ell, the introduction of bathrooms, a passageway etc.), but its basic form and fabric--in particular its interior trim--remain intact to an exceptional degree. Bristol was part of Massachusetts when the house was built, and the plan is typical of early ones in that state. The house more than meets the specifications laid down for Bristol building: i. e., all buildings in the new town to be at least two storeys high.

The entrance hall contains the stairway to the second floor, rising in three runs with platform rests at each turn. The stair-rail has turned, rather stocky, balusters fitted into a hand-rail moulded on its outer side only. Half-balusters butt against the angle-posts of the rail. These posts and newel are topped by turned ball-like ornaments on short necks, and at the turns of the stairs have pendants of acorn shape. The string-course of the stair is ornamented with a huge and primitive torus moulding.

The structure of the house is revealed internally: corner-posts, summer-beams (in two rooms there are crossed summer-beams); but these members were mostly encased, and in some rooms their encasement marble-fised to correspond with other trim. In the large (17 by 21 feet) par-

(See Continuation Sheet)

Form 10-300a (July 1969)

UNITED STATES DEPARTMENT OF THE INTERIOR NATIONAL PARK SERVICE

NATIONAL REGISTER OF HISTORIC PLACES INVENTORY - NOMINATION FORM

(Continuation Sheet)--1.

Rhode Island	
COUNTY	
Bristol	
FOR NPS USE ONL	Υ .
ENTRY NUMBER	DATE
MAY 0 1 1079	

(Number all entries)

7. Description.

lour on the first floor very large early bolection-moulding panelling originally extended across the entire fireplace wall (the end sections of this panelling were removed some years ago but are now being restored. All woodwork in this room and the room above was marbleised, and the combination of the very heavy bolection panelling together with the fine marbleising (that never had been painted over until the 1950's) makes these rooms the most important examples of such early finish in the state. Other downstairs rooms retain much of their original trim in the way of door-casings, window-surrounds etc., and much of their original hardware, though otherwise having doors hung and mantels installed in the XIX Century. The kitchen and storage area across the rear of the first floor were, and are, of good size--though they have now been partially subdivided and put to new uses.

The second floor contains four chambers—largely with original plaster and trim, as below, and the north—wast room is the most notable. This room also has the massively—scaled bolection panellingused in the parlour below. Here it is restricted to the area above the fireplace and to two flanking doors. In this room, too, all woodwork was marbleised; it was also painted over about 1955 (for the first time) but is to be restored.

The third floor was some years ago altered to contain five rooms and one bathroom, but still retains its original wide floor-boards and visible corner-posts. The woodn rear ell was constructed on a stone foundation like that of the main house, which it may, however, slightly postdate. This ell was in turn extended by a brick section which contains five rooms on two floors. There still remains much old trim in both sections of the ell.

The grounds of the Reynolds house once comprised ten acres, with numerous outbuildings. This property in time has been reduced to less than one acre; and no outbuildings remain although some wells and mill-stones of former use do. The house remained in the ownership of Reynolds descendants until 1930. Under subsequent ownership it was divided into four apartments and so used until recently. The current owners are undertaking restoration of the house—as far as practically possible and desirable—to its original or XVIII—Century appearance, and they have a still sound and more than usually intact structure to work upon.

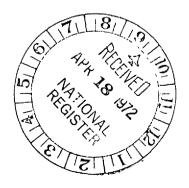
PERIOD (Check One	ot More as .	Appropriate)						
'Pre-Columb	'Pre-Columbian 🔲		16th Century 🔲		у 🛣	20th Century 🔲		
15th Centur	' [']	17th Centu	ry 💢	19th Centur	у 🗆	•		
SPECIFIC DATE(S)	f Applicabl	e and Known)	.698 ff					
AREAS OF SIGNIFICA	NCE (Che	ck One or More as	Approprie	ite)				
Abor iginal		Education		Political		Urban Planning		
Prehistorio	□·	Engineering		Religion/Phi-		Other (Specify)		
Historic		Industry		losophy	<u></u>	· ·		
Agriculture		Invention		Science -	ά.			
Art	CZ)	DENGAL SECTION		Sculpture				
Commerce		Architecture	X	Social/Human-	.• -			
Communicatio	ns 🗌	Literature		itarian				
Conservation		Military	D X I	Theater				
		Music	П	Transportation		·		

STATEMENT OF SIGNIFICANCE (Include Personages, Dates, Events, Etc.)

The Reynolds house takes importance from its early date, its size (exceeding even the town founders' requirement of two storeys and four rooms) and its important marbleised interior trim as described in Section 7. Due to the standing in Bristol of the family which built it and lived in it, it must in its first century have been a noticeable and well-known structure in the town.

In 1778 this residence and its staff were put at the disposal of General the Marquis de Lafayette as his Bristol headquarters during the Rhode Island campaign in the Revolutionary War. The Mrs. Reynolds of that day was his hostess, and he occupied the north-west second-floor room described above. A brass marker commemorating his stay was placed on the house by the State of Rhode Island in 1907.

Architecturally, the Reynolds house is the best example of the transitional (XVII Century-XVIII Century) period known in Rhode Island. Few remaining buildings have a cove cornice, and the interiors are very fine: the parlour and chamber above it, with their heavy bolection, marbleised panelling, are spectacturar surviving examples of their type.



9.	MAJOR	BIBLIOG	RAPHICAL RI	EFERENCES								
	Downing, Antoinette F.: Early Homes of Rhode Island (Richmond, Va., 1937),											
	pp. 69, 71-77, 79, 129, 152, 165, 167, 169, 171, 205.											
	Burleigh, William J.: The Houses of Bristol, Rhode Island (in Pencil											
	Points, Volume 17, No. 6, pp. 335-350. June, 1936). Beautiful Bristol. Bristol Phoenix Souvenir Supplement (Bristol, R. I.,											
	1903).											
	Arnold, James N.: Vital Records of Rhode Island (Providence, R. I., 1894),											
	Vol. 6, Part 1, pp. 45-46, 100-101, 159.											
	Parc			: Archite	ctural		and His					
300000		THE RESIDENCE OF THE PARTY.	ol, R. I.	, 1960).		200000		(Se	<u>e Conti</u>	<u>lnuatio</u>	n Shee	et)
		RAPHICAL		DE COORDINATE	· ë		- 	ATITUDE	AND LON	SITUDE CO	ORDINA	TFS
				ATING THE PROP		0 R	DEFI	NING THE	E CENTER	POINT OF	A PROP	
	CORNER	LA	TITUDE	LONGITUD	E	-•	· }	.ATITUDE	:	L	ONGITUD	E
		Degrees Mi	inutes Seconds	Degrees Minutes	Seconds				Seconds		Minutes	
	NW NE		, ,	· ,	.,	٠.	710	41'	Ol "N	71 °	16,	l ₁ 6 "W
	SE		"	٠,	· "			•				
	sw	2	11/18/1/20									
	LIST ALI	STATES	AND CONNTIE	POR PROPERTI		L A	PPING ST	ATE OR C	OUNTY BO	UNDARIE	s	•
	STATE:	17	THE CON		CODE	4	COUNTY					CODE
	STATE:	100	1/2 1/2	2 Innel	CODE	+	COUNTY:					CODE
		日冬	6,0,00	, Emil		1						
. [STATE:	124	10 / S	ASI	CODE]	COUNTY:					CODE
			· ·	<u> </u>		4						
	STATE:	/ 60	TELL TO		CODE	┨	COUNTY:	•				CODE
m	FORM	PREPARE	ED BY		<u> </u>	•						1
-	NAME AN	ID TITLE:				20000						
-	Ric		. Har ringt	on, Consult	ant					DATE		
	•		and Histor	ical Preser	wati o	n	Commiss	sion		i	ember	3, 1970
		AND NUMB		1001 110001	, v a 0 ±0.		OOMA	7,101,		Lopo		J, 1719
	- Sta	te Hous	se, 90, Sm	ith Street					•			`
	CITY OR					s	TATE					CODE
388		vidence		RTIFICATION		1		Island	d . REGIST	en venu	CATIO	44
	JIMIE	LIAISUN	OF FIGER 4	. N. I. ICATION		#	IN.	ATIONAL	_ KEGIJI	CA YEAD	ICATIO	
	Ac the	docianote	ad State I inje	on Officer for the	No.							
		_		ct of 1966 (Publi			I hereby	certify t	hat this pr	operty is	included	in the
				s property for inc			National	Registe	r.			
	in the	National I	Register and c	ertify that it has	been		. /	WI	0/	4.		
				teria and procedu			(Kore	1the	Utl	Us	
		-	ional Park Ser ance of this n	vice. The recom	mended		Chief, C	office of	Archeolog	y and His	ofic Pre	servation
	. •	ational [State		₫				1	(J	ļ
	-	1	\sim	_		1	-Date	3/31	172			ì
	Name	tre)	moil Oil	John		·pate		/			
	Hank		duren -		×V* -		ATTEST	• /	. 1	,,		ا ر
		C+n+^	11010-	Officar				//h/	[//		4	
	Title		Liaison	OTITCEL				WU	Man	// Llea	19	
				•				Keepe	r of The	ational R	egister	/
	Date April 7, 1972						Date	_5	/18/-	12		.

Form 10-300a (Dec. 1968)

UNITED STATES DEPARTMENT OF THE INTERIOR NATIONAL PARK SERVICE

NATIONAL REGISTER OF HISTORIC PLACES INVENTORY - NOMINATION FORM

TATE Rhode Islan	d
Bris tol	
FOR NPS USE O	NLY
ENTRY NUMBER	DATE
AAY 3 1 1972	

(Continuation Sheet) == 2.

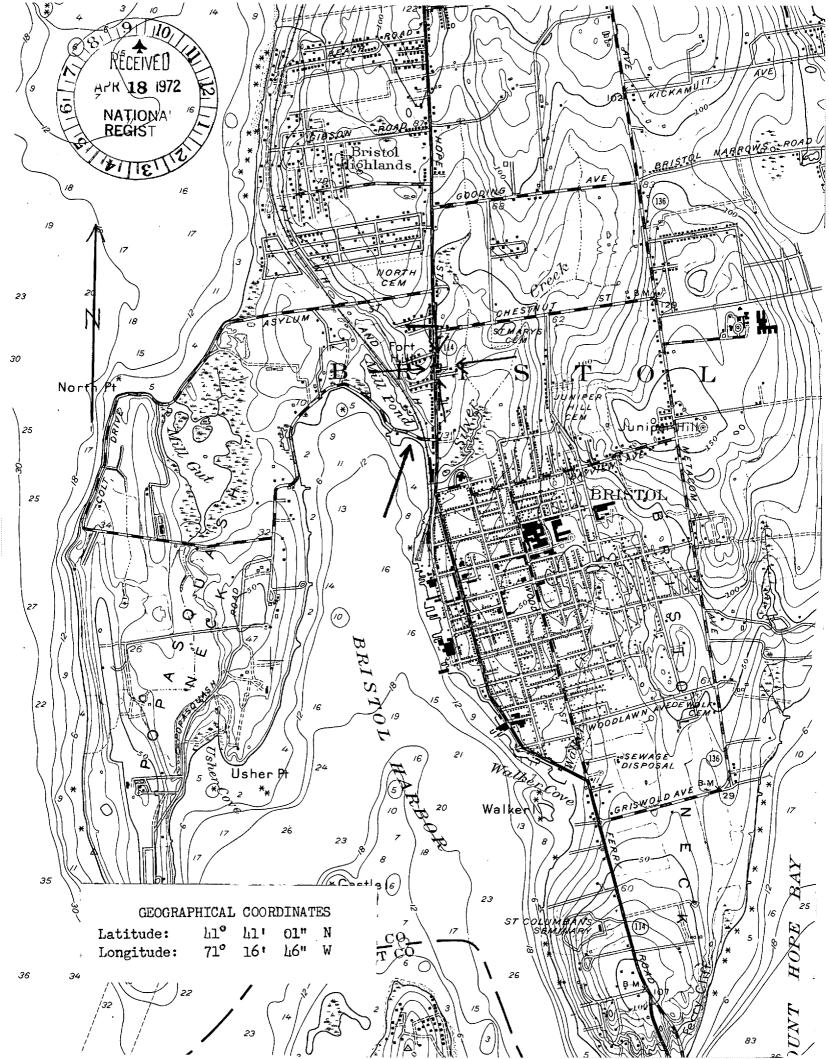
(Number all entries)

9. Major Bibliographical References.

Reynolds, Marion H. The History and Some of the Descendants of Robert and Mary Reynolds (1630?-1931) of Boston, Mass. (Brooklyn, N. Y., 1931).

De Wolf, K. H.: Souvenir Views of Bristol, R. I. (Bristol, R. I., 1902).





Form 10-301 (July 1969) UNITED STATES DEPARTMENT OF THE INTERIOR NATIONAL PARK SERVICE

NATIONAL REGISTER OF HISTORIC PLACES

STATE	
Rhode Island	:
COUNTY	
Bristol	
FOR NPS USE ON	ILY
ENTRY NUMBER	DATE
MAY 9 1 1079	
- MIAT - 0 1 1972	

	PROPERTY MAP FORM	FOR NPS USE ON	ILY						
^	(Type all entries - attach to or enclose	se with :	map)	ENTRY NUMBER	DATE				
			• ′	MAY 3 1 1972					
Z	1. NAME			V - 101E					
O	соммом: Reynolds (Joseph) House								
	AND/OR HISTORIC:								
_	2. LOCATION								
ر	STREET AND NUMBER:								
	956, Hope Street								
-	CITY OR TOWN:								
¥	Bristol								
_	STATE: Disale Televil	CODE	COUNTY:		CODE				
n	Rhode Island	44	В	ristol	001				
	3. MAP REFERENCE		25	iat t	'				
z _	source: U. S. Geological Survey		(9)						
			X P	JED XX					
ш	SCALE: 1: 21:000		RECE	12					
ш	DATE: 1955		1,1	8 5 -					
	4. REQUIREMENTS	7	164	R 1912					
^	TO BE INCLUDED ON ALL MAPS		/ ~1	TIONAL					
	 Property broundaries where required. 	\.	2 12 12 12 12 12 12 12 12 12 12 12 12 12	EGIS' N					
	2. North arrow.	1	$^{\prime}$	· · · · · ·					
	3. Latitude and longitude reference.		\$377	1+1(C)					
			1	· V					