

S
Z
0
-
\vdash
C
\supset
œ
-
S
Z
-
ш
ш

UNITED STATES DEPARTMENT OF THE INTERIOR NATIONAL PARK SERVICE

NATIONAL REGISTER OF HISTORIC PLACES PROPERTY PHOTOGRAPH FORM

(Type all entries - attach to or enclose with photograph)

STATE	
Cal	ifornia
COUNTY	

Kings

FOR NPS USE ONLY

ENTRY NUMBER DATE

			2 2011	10 10/2
1. NAME		/ × /	() ' (E) .	
COMMON: TAO		or OFCET	13/10	
AND/OR HISTORIC: Same	2	- 110		
2. LOCATION		- 00	.0% =	
STREET AND NUMBER:			S (6) /N/	
No.	12 China Alley	1	REGIS (
CITY OR TOWN:		(0)	, iii	
Hanf	ord	(191	11-4	
STATE:		CODE COUNTY:		CODE
	fornia	06	Kings	031
2 DUATA DECEDENCE				

3. PHOTO REFERENCE

PHOTO CREDIT: Kings County Planning Agency, Maurice E. Strauss


NEGATIVE FILED AT:

Kings County Planning Agency

4. IDENTIFICATION

DESCRIBE VIEW, DIRECTION, ETC.

Refer to "Photograph Reference" No. 2 on TAOIST TEMPLE MAP.



S
Z
0
_ _
U
\supset
œ
—
S
Z
_
ш
ш
S

UNITED STATES DEPARTMENT OF THE INTERIOR NATIONAL PARK SERVICE

NATIONAL REGISTER OF HISTORIC PLACES

PROPERTY PHOTOGRAPH FORM

California
county
Kings
FOR NPS USE ONLY

(Type all entries - attach to or enclose with photograph)

TRY NUMBER 1972 DATE

278888	_		/Qa\	JUN	10 101
•	NAME			RECEIVED <>>	
	COMMON:	TAOIST TEMPLE		14/2	
	AND/OR HIST	oricSame	+	EL	
2.	LOCATION			TIONA -	
	STREET AND	NUMBER:	(0)	NATIONA REGIST	
		No. 12 China Alley		REGIST	
	CITY OR TOW	N:	A.		
		Hanford		18	
	STATE:		CODE COUN	ITY:	CODE
_		California	06	Kings	031
3.	PHOTO REFE	RENCE			
-	L		7	Massacine D. Cl.	

PHOTO CREDIT: Kings County Planning Agency, Maurice E. Strauss
DATE OF PHOTO: October 29, 1971

NEGATIVE FILED AT:

Kings County Planning Agency

4. IDENTIFICATION


DESCRIBE VIEW, DIRECTION, ETC.

Refer to "Photograph Reference" No. 1 on TAOIST TEMPLE MAP.



S
Z
0
_
\vdash
O
\supset
œ
-
S
z
ш
ш
S

	INU	NATIONAL PARK SERVICE Californ	nia
	NATIO		
	PRO	OBERTY BUATAGRABU FABIL	ONLY
	(Type a l 1	entries - attach to or enclose with photograph) ENTRY NUMBER JUN 13 19	72 DATE
1.	NAME		
	COMMON:	TAOIST TEMPLE	
e constant	AND/OR HISTORIC:	Same	
NATIONAL PARK SERVICE NATIONAL REGISTER OF HISTORIC PLACES PROPERTY PHOTOGRAPH FORM (Type all entries - attach to or enclose with photograph) NAME COMMON: TAOIST TEMPLE AND/OR HISTORIC: Same 2. LOCATION STREET AND NUMBER: NO. 12 China Alley CITY OR TOWN: Hanford California COUNTY Kings FOR NPS USE ONLY ENTRY NUMBER JUN 13 1972 COMMON: TAOIST TEMPLE AND/OR HISTORIC: Same 2. LOCATION STREET AND NUMBER: California CODE COUNTY:			
	STREET AND NUMBE		
	CITY OR TOWN:	Hanford	
	STATE:	California	031
3.	PHOTO REFERENC	:E	
	PHOTO CREDIT:	Kings County Planning Agency, Maurice E. Strau	ıss
	DATE OF PHOTO:	October 29, 1971	
	NEGATIVE FILED A	T:	
		Kings County Planning Agency	
4.	IDENTIFICATION		
			MAD




UNITED STATES DEPARTMENT OF THE INTERIOR NATIONAL PARK SERVICE

NATIONAL REGISTER OF HISTORIC PLACES PROPERTY PHOTOGRAPH FORM

(Type all entries - attach to or enclose with photograph)

THE RESERVE THE PERSON NAMED IN COLUMN TWO IS NOT THE OWNER.					
STATE					
California					
COUNTY					
Kings					
FOR NPS USE ONLY					
ENTRY NUMBER DATE					

	,-,,			61/	3011111	MIN 13 197
1.	NAME				7	7.5
	COMMON:	TAOIST TEMPLE	***************************************		LI RUE 17	
	AND/OR HISTORI	c: Same			- OKCK, 131	James 1
2.	LOCATION				<u> </u>	(B)
	STREET AND NU	MBER:			(40 10	XV N
		No. 12 China Alley			IF NAG	5 E
	CITY OR TOWN:				1 PE	(c.)
		Hanford			(9)	
	STATE:		CODE	COUNTY:	CG T	CODE
		California	06	Kir	ngs	031
3.	PHOTO REFERE	NCE				1 ====
	PHOTO CREDIT:	Kings County Planni	ng Age	ency, Maur	ice E. Stra	uss
	DATE OF PHOTO: October 29, 1971					
	NEGATIVE FILE	AT:				
		Kings County Planni	ng Age	encv		
4.	IDENTIFICATION	v		_	-	
	DESCRIBE VIE	V, DIRECTION, ETC.				
	Refer t	to "Photograph Refere	nce" N	No. 3 on TA	OIST TEMPL	E MAP.



12-5 NATIO	TED STATES DEPARTMENT OF THE NATIONAL PARK SERVICE NAL REGISTER OF HISTOR OPERTY PHOTOGRAPH FOR the control of the control o	IC PLACES	Califor County Kings FOR NPS USI FOR NPS USI FOR NPS USI	E ONLY
1. NAME		100 KK 3	37 6	
COMMON:	TAOIST TEMPLE	7 00	N.S. E	
AND/OR HISTORIC:	Same	131	F.G (2)	*********
2. LOCATION		· · · · · · · · · · · · · · · · · · ·	(g. 7.a)	
STREET AND NUMB	No. 12 China Alley	9777	STIV	
CITY OR TOWN:	Hanford	7		
STATE:	California	CODE COUNTY:	Kings	031
PHOTO REFERENC	i E			
PHOTO CREDIT:	Kings County Plann	ing Agency,	Maurice E. Stra	uss
DATE OF PHOTO:	October 29, 1971			
NEGATIVE FILED A	Kings County Plann	ing Agency		
4. IDENTIFICATION			-	
DESCRIBE VIEW,	DIRECTION, ETC.			
Refer to	Photograph Referen	ce" No. 6 o	n TAOIST TEMPLE	MAP.
		•		

Z

_

œ

Z

SEE



UNITED STATES DEPARTMENT OF THE INTERIOR NATIONAL PARK SERVICE California COUNTY NATIONAL REGISTER OF HISTORIC PLACES Kings PROPERTY PHOTOGRAPH FORM FOR NPS USE ONLY ENTRY NUMBER (Type all entries - attach to or enclose with photograph) S Z 1. NAME 0 COMMON: TAOIST TEMPLE AND/OR HISTORIC: Same 2. LOCATION STREET AND NUMBER: C No. 12 China Alley \supset CITY OR TOWN: α Hanford COUNTY: CODE STATE: CODE 031 California 06 Kings S 3. PHOTO REFERENCE Z Kings County Planning Agency, Maurice E. Strauss PHOTO CREDIT: October 29, 1971 DATE OF PHOTO: ш NEGATIVE FILED AT: Kings County Planning Agency ш 4. IDENTIFICATION DESCRIBE VIEW, DIRECTION, ETC. Refer to "Photograph Reference" No. 5 on TAOIST TEMPLE MAP.

STATE