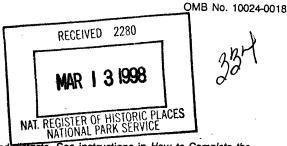
United States Department of the Interior. National Park Service

## National Register of Historic Places Registration Form



This form is for use in nominating or requesting determinations for individual properties and districts. See instructions in How to Complete the National Register of Historic Places Registration Form (National Register Bulletin 16A). Complete each item by marking "x" in the appropriate box or by entering the information requested. If an item does not apply to the property being documented, enter "N/A" for "not applicable." For functions, architectural classification, materials, and areas of significance, enter only categories and subcategories from the instructions. Place additional entries and narrative items on continuation sheets (NPS Form 10-900a). Use a typewriter, word processor, or computer, to complete all items.

1. Name of Property		
historic nameTank Pond Railro	ad Underpass	
other names/site number (BO-249)		
2. Location		
street & number Tank Pond Rd. @	S.R. 34	NA not for publication
city or town <u>Mitchellsburg</u>		🛚 vicinity
state <u>Kentucky</u> code <u>K</u>	Y county <u>Boyle</u>	code <u>021</u> zip code <u>40 45</u> 2
3. State/Federal Agency Certification		
As the designated authority under the National H request for determination of eligibility meets the Historic Places and meets the procedural and property meets does not meet the National Register of David L. More Executive Discontinuous Heritage Council and State State of Federal agency and bureau  In my opinion, the property meets does not comments.)	he documentation standards for registeric plessional requirements set forth in 36 Cer criteria. I recommend that this property ontinuation sheet for additional comment regan, SHPO and irrector S-9-92 Date the Historic Preservation Office	ng properties in the National Register of FR Part 60. In my opinion, the property be considered significant s.)
Signature of commenting official/Title	Date	_
State or Federal agency and bureau	A	
4. National Park Service Certification	Lory	
I hereby certify that the property is:  the entered in the National Register.  The secont invariant is a second in the second in the second invariant is a second invariant in the second invariant in the second invariant is a second invariant in the second in the second in the second invariant in the second in the secon	Signature of the Keeper	Date of Action 4.9.98
☐ determined eligible for the  National Register  ☐ See continuation sheet.		
determined not eligible for the National Register.		
removed from the National Register.		
other, (explain:)		
		·
The state of the s		<u> </u>

Boylo Co	V OP	tucky
County and State	· icen	cack y.

5. Classification		a gradient state of the state o
Ownership of Property (Check as many boxes as apply)	Category of Property (Check only one box)	Number of Resources within Property (Do not include previously listed resources in the count.)
☐ private ☑ public-local	☐ building(s) ☐ district	Contributing Noncontributing buildings
☐ public-State ☐ public-Federal	☐ site ☑ structure	0 sites
•	□ object	1 structures
		0 objects
		1
Name of related multiple pro (Enter "N/A" if property is not part of	f a multiple property listing.)	Number of contributing resources previously listed in the National Register
6. Function or Use	tural Resources of B	oyl <u>e Cty, Ky.</u>
Historic Functions (Enter categories from instructions)		Current Functions (Enter categories from instructions)
TRANSPORTATION/	rail related	VACANT/NOT IN USE
	· .	,
7. Description		
Architectural Classification (Enter categories from instructions)		Materials (Enter categories from instructions)
OTHER/ engineeri	ng structure	foundation STONE/ sandstone
		walls <u>STONE</u> / sandstone
		CONCRETE/ poured
		roof
		other

Narrative Description (Describe the historic and current condition of the property on one or more continuation sheets.)

see continuation sheet

Tank Pond Railroad Underpass Name of Property 8. Statement of Significance Areas of Significance **Applicable National Register Criteria** (Enter categories from instructions) (Mark "x" in one or more boxes for the criteria qualifying the property for National Register listing.) TRANSPORTATION A Property is associated with events that have made a significant contribution to the broad patterns of our history. ☐ B Property is associated with the lives of persons significant in our past. ☐ C Property embodies the distinctive characteristics of a type, period, or method of construction or represents the work of a master, or possesses high artistic values, or represents a significant and Period of Significance distinguishable entity whose components lack individual distinction. c. 1915 - 1917 D Property has yielded, or is likely to yield, information important in prehistory or history. Criteria Considerations Significant Dates (Mark "x" in all the boxes that apply.) 1915 Property is: ☐ A owned by a religious institution or used for religious purposes. Significant Person (Complete if Criterion B is marked above) ☐ B removed from its original location. C a birthplace or grave. **Cultural Affiliation** □ D a cemetery. ☐ E a reconstructed building, object, or structure. ☐ F a commemorative property. Architect/Builder ☐ G less than 50 years of age or achieved significance within the past 50 years. NA Narrative Statement of Significance (Explain the significance of the property on one or more continuation sheets.) 9. Major Bibliographical References Bibliography (Cite the books, articles, and other sources used in preparing this form on one or more continuation sheets.) Previous documentation on file (NPS): Primary location of additional data: preliminary determination of individual listing (36 ☐ State Historic Preservation Office CFR 67) has been requested ☐ Other State agency previously listed in the National Register □ Federal agency

previously determined eligible by the National

Register

☐ designated a National Historic Landmark ☐ recorded by Historic American Buildings Survey

☐ recorded by Historic American Engineering Record # \_\_

☐ Local government

□ University ☐ Other

Name of repository:

Boyle	County,	Kentucky
County and St	ate	

10. Geographical Data	
Acreage of Property less than 1 (one) acre	- AMTOLINE - APP (日本会社の企業) 中では、100円である。 中央大学 - APP (日本会社のでは、100円である。) - APP (APP APP APP APP APP APP APP APP AP
UTM References Parksville Quad (Place additional UTM references on a continuation sheet.)	and the state of t
1 1 16 6 8 4 4 4 2 1 1 8 2 1 7 1 9 1 2 2 2 2 2 2 2 2 2 2 2 2 2 2 2 2 2	3 Zone Easting Northing 4 Zone Continuation sheet
Verbal Boundary Description (Describe the boundaries of the property on a continuation sheet.)	
Boundary Justification (Explain why the boundaries were selected on a continuation sheet.)	
11. Form Prepared By	
name/title Christine Amos, Historian	•
organization Burry & Amos, Inc.	date <u>Nov. 25, 1997</u>
street & number 926 Main St.	telephone 502 633-5530
city or town <u>Shelbyville</u>	stateKy zip code40065
Additional Documentation	
Submit the following items with the completed form:	
Continuation Sheets	
Maps	
A USGS map (7.5 or 15 minute series) indicating the p	roperty's location.
A Sketch map for historic districts and properties havin	g large acreage or numerous resources.
Photographs	
Representative black and white photographs of the pr	operty.
Additional items (Check with the SHPO or FPO for any additional items)	
Property Owner	
(Complete this item at the request of SHPO or FPO.)	
name Boyle County Fiscal Court	
street & number	telephone
city or townDanville	state <u>KY</u> zip code <del>40422</del>
, inco	

Paperwork Reduction Act Statement: This information is being collected for applications to the National Register of Historic Places to nominate properties for listing or determine eligibility for listing, to list properties, and to amend existing listings. Response to this request is required to obtain a benefit in accordance with the National Historic Preservation Act, as amended (16 U.S.C. 470 et seq.).

Estimated Burden Statement: Public reporting burden for this form is estimated to average 18.1 hours per response including time for reviewing instructions, gathering and maintaining data, and completing and reviewing the form. Direct comments regarding this burden estimate or any aspect of this form to the Chief, Administrative Services Division, National Park Service, P.O. Box 37127, Washington, DC 20013-7127; and the Office of Management and Budget, Paperwork Reductions Projects (1024-0018), Washington, DC 20503.

MPE Form	18-900-4
(B-84)	

THE Approval No. 1824-0015

### United States Department of the Interior -National Park Service

### National Register of Historic Places Continuation Sheet

Section number 7,8,9 Page 1

Historic and Architectural Resources of Boyle County, KY Multiple Property Listing L&N Tank Pond Railroad Underpass (BO-249)

#### 7. Description

Tank Pond Railroad Underpass, built by the Louisville & Nashville Railroad in 1915, is the largest and one of the most aesthetically appealing of the rock masonry railroad structures documented in Boyle County. It is located beneath the Tank Pond Road near the intersection of State Route 34, between Mitchellsburg and Parksville, at the abandoned L&N point known as "Cozatt". The underpass is constructed of large blocks of quarried sandstone blocks, laid in a coursed, ashlar pattern with rusticated finish. The sandstone arch face features a large keystone that meets the projecting top coping of continuous, large stone blocks. Side abutments reach to the height of the arch wall and are uniformly stepped about 15' feet in either direction to the sides of the opening. The liner of the interior arch is of concrete. A date stone reading "1915" is located at the top of the arch beneath the keystone.

### 8. Statement of Significance

The L&N Railroad's Tank Pond Railroad Underpass (BO-249) is located between Mitchellsburg and Parksville in south-central Boyle County. The structure is nominated to the National Register of Historic Places as part of the Multiple Property Listing entitled "Historic and Architectural Resources of Boyle County, Kentucky." The culvert meets National Register Criterion A and is locally significant within the historic context "Transportation in Boyle County, 1866-1917", for its association with the Louisville and Nashville (L&N) Railroad and for its importance as a structure necessary to the workings of the Lebanon Branch line in the early twentieth century. The period of significance for the structure extends from 1915, the date of construction, to 1917, the end of the period of significance for railroad transportation in the MPL. The resource meets registration requirements by maintaining integrity of location, association, feeling, design and materials.

The Tank Pond Railroad Underpass is located at a point along the branch line known as "Cozatt". The point was not a station house location, but a place to fill steam engines with water between Mitchellsburg and Parksville. According the 1923 "L.& N.R.R. Lebanon Branch Condensed Profile", two elevated wood stave holding tanks were located at Cozatt and fed by a 6" gravity fed line bringing water from the Tank Pond reservoir built by the railroad. The reservoir was located up the drainage to the south. The stone structure is clearly marked as an "under grade crossing" at this location (L&N. 1923). Here, at this stopping place, it would be necessary to avoid halting trains at road crossings. The underpass allowed this often time consuming activity to take place. Although the Tank Pond Road underpass is the largest documented historic culvert/underpass structure of its type in Boyle County, it s construction was finely executed in monolithic ashlar limestone blocks, making it an aesthetically pleasing example of masonry construction of the early twentieth century.

#### 9. Bibliography:

Louisville & Nashville Railroad. "1923 Condensed Plan of the L&N Railroad", found at the University of Louisville Archives, L&N Railroad Collection.

Worsham, Gibson. Kentucky Historic Inventory Survey Form, 1990.

\_\_\_\_\_. "Boyle County Survey Summary Report," prepared for The Boyle County Landmark Trust and The Kentucky Heritage Council, 30 September, 1991.

### United States Department of the Interior - National Park Service

# National Register of Historic Places Continuation Sheet

Section number 10, phopage 1

Historic and Architectural Resources of Boyle County, KY Multiple Property Listing L&N Tank Pond Road Culvert (BO-249)

### 10. Geographical Data:

### **Verbal Boundary Description:**

The nominated structure is located beneath the old railroad grade north and parallell to Route 34 at the junction with Tank Pond Road, between Michellsburg and Parksville, Kentucky, at the old railroad point known as "Cozatt". The location of the structure is indicated on the Parksville, KY, U.S.G.S. Topographic Quad, included with this documentation (scale: 1'' = 24,000').

### **Boundary Justification:**

The boundary of the nominated structure includes a 100' rectangle centered on the underpass. This boundary is justified as including only the structure and the topographic setting that required its construction.

#### **PHOTOGRAPHS**

Tank Pond Road Underpass, Boyle County, KY

Photos By:

Christine Amos

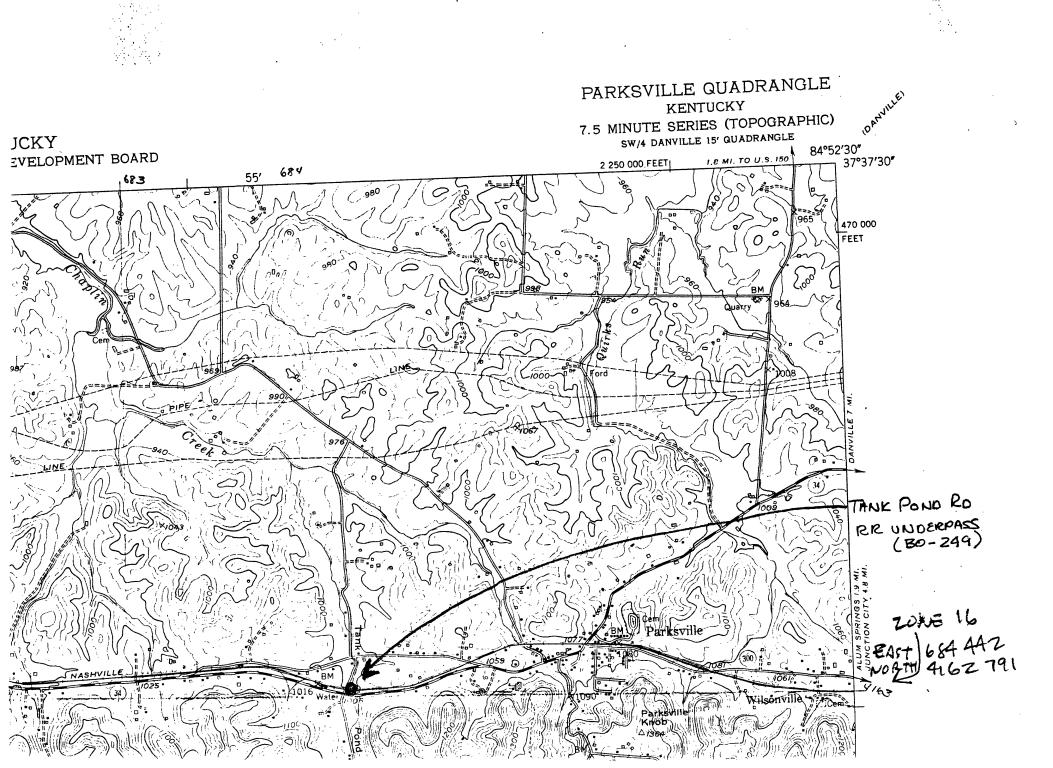
Burry & Amos, Inc.

926 Main Street

Shelbyville, KY 40065


Date: November, 1997

- 1. Looking north-northeast to southwest side of underpass.
- 2. Looking north-northeast to underpass fro Tank Pond Road at crossing of KY 34



United States Department of the Interior. National Park Service

## National Register of Historic Places Registration Form



This form is for use in nominating or requesting determinations for individual properties and districts. See instructions in How to Complete the National Register of Historic Places Registration Form (National Register Bulletin 16A). Complete each item by marking "x" in the appropriate box or by entering the information requested. If an item does not apply to the property being documented, enter "N/A" for "not applicable." For functions, architectural classification, materials, and areas of significance, enter only categories and subcategories from the instructions. Place additional entries and narrative items on continuation sheets (NPS Form 10-900a). Use a typewriter, word processor, or computer, to complete all items.

1. Name of Property		
historic nameTank Pond Railro	ad Underpass	
other names/site number (BO-249)		
2. Location		
street & number Tank Pond Rd. @	S.R. 34	NA not for publication
city or town <u>Mitchellsburg</u>		🛚 vicinity
state <u>Kentucky</u> code <u>K</u>	Y county <u>Boyle</u>	code <u>021</u> zip code <u>40 45</u> 2
3. State/Federal Agency Certification		
As the designated authority under the National H request for determination of eligibility meets the Historic Places and meets the procedural and property meets does not meet the National Register of David L. More Executive Discontinuous Heritage Council and State State of Federal agency and bureau  In my opinion, the property meets does not comments.)	he documentation standards for registeric plessional requirements set forth in 36 Cer criteria. I recommend that this property ontinuation sheet for additional comment regan, SHPO and irrector S-9-92 Date the Historic Preservation Office	ng properties in the National Register of FR Part 60. In my opinion, the property be considered significant s.)
Signature of commenting official/Title	Date	_
State or Federal agency and bureau	A	
4. National Park Service Certification	Lory	
I hereby certify that the property is:  the entered in the National Register.  The secont invariant is a second in the second in the second invariant is a second invariant in the second invariant in the second invariant is a second invariant in the second in the second in the second invariant in the second in the secon	Signature of the Keeper	Date of Action 4.9.98
☐ determined eligible for the  National Register  ☐ See continuation sheet.		
determined not eligible for the National Register.		
removed from the National Register.		
other, (explain:)		
		·
The state of the s		<u> </u>

Boylo Co	V OP	tucky
County and State	· icen	cack y.

5. Classification		a gradient state of the state o
Ownership of Property (Check as many boxes as apply)	Category of Property (Check only one box)	Number of Resources within Property (Do not include previously listed resources in the count.)
☐ private ☑ public-local	☐ building(s) ☐ district	Contributing Noncontributing buildings
☐ public-State ☐ public-Federal	☐ site ☑ structure	0 sites
•	□ object	1 structures
		0 objects
		1
Name of related multiple pro (Enter "N/A" if property is not part of	f a multiple property listing.)	Number of contributing resources previously listed in the National Register
6. Function or Use	tural Resources of B	oyl <u>e Cty, Ky.</u>
Historic Functions (Enter categories from instructions)		Current Functions (Enter categories from instructions)
TRANSPORTATION/	rail related	VACANT/NOT IN USE
	· .	,
7. Description		
Architectural Classification (Enter categories from instructions)		Materials (Enter categories from instructions)
OTHER/ engineeri	ng structure	foundation STONE/ sandstone
		walls <u>STONE</u> / sandstone
		CONCRETE/ poured
		roof
		other

Narrative Description (Describe the historic and current condition of the property on one or more continuation sheets.)

see continuation sheet

Tank Pond Railroad Underpass Name of Property 8. Statement of Significance Areas of Significance **Applicable National Register Criteria** (Enter categories from instructions) (Mark "x" in one or more boxes for the criteria qualifying the property for National Register listing.) TRANSPORTATION A Property is associated with events that have made a significant contribution to the broad patterns of our history. ☐ B Property is associated with the lives of persons significant in our past. ☐ C Property embodies the distinctive characteristics of a type, period, or method of construction or represents the work of a master, or possesses high artistic values, or represents a significant and Period of Significance distinguishable entity whose components lack individual distinction. c. 1915 - 1917 D Property has yielded, or is likely to yield, information important in prehistory or history. Criteria Considerations Significant Dates (Mark "x" in all the boxes that apply.) 1915 Property is: ☐ A owned by a religious institution or used for religious purposes. Significant Person (Complete if Criterion B is marked above) ☐ B removed from its original location. C a birthplace or grave. **Cultural Affiliation** □ D a cemetery. ☐ E a reconstructed building, object, or structure. ☐ F a commemorative property. Architect/Builder ☐ G less than 50 years of age or achieved significance within the past 50 years. NA Narrative Statement of Significance (Explain the significance of the property on one or more continuation sheets.) 9. Major Bibliographical References Bibliography (Cite the books, articles, and other sources used in preparing this form on one or more continuation sheets.) Previous documentation on file (NPS): Primary location of additional data: preliminary determination of individual listing (36 ☐ State Historic Preservation Office CFR 67) has been requested ☐ Other State agency previously listed in the National Register □ Federal agency

previously determined eligible by the National

Register

☐ designated a National Historic Landmark ☐ recorded by Historic American Buildings Survey

☐ recorded by Historic American Engineering Record # \_\_

☐ Local government

□ University ☐ Other

Name of repository:

Boyle	County,	Kentucky
County and St	ate	

10. Geographical Data	
Acreage of Property less than 1 (one) acre	- AMTOLINE - APP (日本会社の企業) 中では、100円である。 中央大学 - APP (日本会社のでは、100円である。) - APP (APP APP APP APP APP APP APP APP AP
UTM References Parksville Quad (Place additional UTM references on a continuation sheet.)	and the state of t
1 1 16 6 8 4 4 4 2 1 1 8 2 1 7 1 9 1 2 2 2 2 2 2 2 2 2 2 2 2 2 2 2 2 2	3 Zone Easting Northing 4 Zone Continuation sheet
Verbal Boundary Description (Describe the boundaries of the property on a continuation sheet.)	
Boundary Justification (Explain why the boundaries were selected on a continuation sheet.)	
11. Form Prepared By	
name/title Christine Amos, Historian	•
organization Burry & Amos, Inc.	date <u>Nov. 25, 1997</u>
street & number 926 Main St.	telephone 502 633-5530
city or town <u>Shelbyville</u>	stateKy zip code40065
Additional Documentation	
Submit the following items with the completed form:	
Continuation Sheets	
Maps	
A USGS map (7.5 or 15 minute series) indicating the p	roperty's location.
A Sketch map for historic districts and properties havin	g large acreage or numerous resources.
Photographs	
Representative black and white photographs of the pr	operty.
Additional items (Check with the SHPO or FPO for any additional items)	
Property Owner	
(Complete this item at the request of SHPO or FPO.)	
name Boyle County Fiscal Court	
street & number	telephone
city or townDanville	state <u>KY</u> zip code <del>40422</del>
, inco	

Paperwork Reduction Act Statement: This information is being collected for applications to the National Register of Historic Places to nominate properties for listing or determine eligibility for listing, to list properties, and to amend existing listings. Response to this request is required to obtain a benefit in accordance with the National Historic Preservation Act, as amended (16 U.S.C. 470 et seq.).

Estimated Burden Statement: Public reporting burden for this form is estimated to average 18.1 hours per response including time for reviewing instructions, gathering and maintaining data, and completing and reviewing the form. Direct comments regarding this burden estimate or any aspect of this form to the Chief, Administrative Services Division, National Park Service, P.O. Box 37127, Washington, DC 20013-7127; and the Office of Management and Budget, Paperwork Reductions Projects (1024-0018), Washington, DC 20503.

MPE Form	18-900-4
(B-84)	

THE Approval No. 1824-0015

### United States Department of the Interior -National Park Service

### National Register of Historic Places Continuation Sheet

Section number 7,8,9 Page 1

Historic and Architectural Resources of Boyle County, KY Multiple Property Listing L&N Tank Pond Railroad Underpass (BO-249)

#### 7. Description

Tank Pond Railroad Underpass, built by the Louisville & Nashville Railroad in 1915, is the largest and one of the most aesthetically appealing of the rock masonry railroad structures documented in Boyle County. It is located beneath the Tank Pond Road near the intersection of State Route 34, between Mitchellsburg and Parksville, at the abandoned L&N point known as "Cozatt". The underpass is constructed of large blocks of quarried sandstone blocks, laid in a coursed, ashlar pattern with rusticated finish. The sandstone arch face features a large keystone that meets the projecting top coping of continuous, large stone blocks. Side abutments reach to the height of the arch wall and are uniformly stepped about 15' feet in either direction to the sides of the opening. The liner of the interior arch is of concrete. A date stone reading "1915" is located at the top of the arch beneath the keystone.

### 8. Statement of Significance

The L&N Railroad's Tank Pond Railroad Underpass (BO-249) is located between Mitchellsburg and Parksville in south-central Boyle County. The structure is nominated to the National Register of Historic Places as part of the Multiple Property Listing entitled "Historic and Architectural Resources of Boyle County, Kentucky." The culvert meets National Register Criterion A and is locally significant within the historic context "Transportation in Boyle County, 1866-1917", for its association with the Louisville and Nashville (L&N) Railroad and for its importance as a structure necessary to the workings of the Lebanon Branch line in the early twentieth century. The period of significance for the structure extends from 1915, the date of construction, to 1917, the end of the period of significance for railroad transportation in the MPL. The resource meets registration requirements by maintaining integrity of location, association, feeling, design and materials.

The Tank Pond Railroad Underpass is located at a point along the branch line known as "Cozatt". The point was not a station house location, but a place to fill steam engines with water between Mitchellsburg and Parksville. According the 1923 "L.& N.R.R. Lebanon Branch Condensed Profile", two elevated wood stave holding tanks were located at Cozatt and fed by a 6" gravity fed line bringing water from the Tank Pond reservoir built by the railroad. The reservoir was located up the drainage to the south. The stone structure is clearly marked as an "under grade crossing" at this location (L&N. 1923). Here, at this stopping place, it would be necessary to avoid halting trains at road crossings. The underpass allowed this often time consuming activity to take place. Although the Tank Pond Road underpass is the largest documented historic culvert/underpass structure of its type in Boyle County, it s construction was finely executed in monolithic ashlar limestone blocks, making it an aesthetically pleasing example of masonry construction of the early twentieth century.

#### 9. Bibliography:

Louisville & Nashville Railroad. "1923 Condensed Plan of the L&N Railroad", found at the University of Louisville Archives, L&N Railroad Collection.

Worsham, Gibson. Kentucky Historic Inventory Survey Form, 1990.

\_\_\_\_\_. "Boyle County Survey Summary Report," prepared for The Boyle County Landmark Trust and The Kentucky Heritage Council, 30 September, 1991.

### United States Department of the Interior - National Park Service

# National Register of Historic Places Continuation Sheet

Section	number	10,	phop age	٠	1
	114111001		ugu		

Historic and Architectural Resources of Boyle County, KY Multiple Property Listing L&N Tank Pond Road Culvert (BO-249)

### 10. Geographical Data:

### Verbal Boundary Description:

The nominated structure is located beneath the old railroad grade north and parallell to Route 34 at the junction with Tank Pond Road, between Michellsburg and Parksville, Kentucky, at the old railroad point known as "Cozatt". The location of the structure is indicated on the Parksville, KY, U.S.G.S. Topographic Quad, included with this documentation (scale: 1'' = 24,000').

### **Boundary Justification:**

The boundary of the nominated structure includes a 100' rectangle centered on the underpass. This boundary is justified as including only the structure and the topographic setting that required its construction.

#### **PHOTOGRAPHS**

Tank Pond Road Underpass, Boyle County, KY

Photos By:

Christine Amos

Burry & Amos, Inc.

926 Main Street

Shelbyville, KY 40065

Date: November, 1997

- 1. Looking north-northeast to southwest side of underpass.
- 2. Looking north-northeast to underpass fro Tank Pond Road at crossing of KY 34

