### **United States Department of the Interior** National Park Service

## National Register of Historic Places Inventory—Nomination Form

2

See instructions in *How to Complete National Register Forms* Type all entries—complete applicable sections

270 Washington Street,

SW

Atlanta

city, town

## 1. Name

historic Richland Baptist Church

matoric				
and/or common	-			
2. Loca	ation P. M.	1 PJ		
		nd Mai		
street & number	Richland Church R	oad south of Inters	state Highway 16 N	A not for publication
city, town Je:	ffersonville	X vicinity of	congressional_district	
state Georgia	code	013 county	Twiggs	code 289
3. Clas	sification			
Category district X building(s) structure site object	Ownership public private both Public Acquisition N/A in process being considered	Status occupied unoccupied work in progress Accessible yes: restricted yes: unrestricted no	Present Use agriculture commercial educational entertainment government industrial military	<pre> museum  park  private residence _X religious  scientific  transportation  other:</pre>
4. Own	ner of Proper	tv		
	· · · · · · · · · · · · · · · · · · ·	<u> </u>		<u></u>
name Richla	and Restoration Leag	ue, c/o Mrs. Nancy	Kitchens	
street & number	Route 1, Box 500			
city, town Dry	Branch	$\frac{N/A}{N}$ vicinity of	state	Georgia 31020
5. Loca	ation of Lega		on	
	Sup	erior Court	· · · · · · · · · · · · · · · · · · ·	
courthouse, regi	stry of deeds, etc.			
street & number	Twiggs County	y Courthouse		
city, town	Jeffersonville		state	Georgia
6. Rep	resentation	in Existing		
Historic	c Structure Field Sur			
title Twiggs	s County	has this pro	perty been determined el	igible? yes _X no
date 1976		·	federalX stat	e county local
depository for su	urvev records Histor	ic Preservation Se	ection, Georgia Depa	artment of Natural

state

Georgia

## 7. Description

Condition \_\_\_\_\_ excellent \_X\_\_ good \_\_\_\_\_ fair deteriorated \_\_\_\_\_ unaltered ruins \_\_\_\_\_ altered unexposed

Check one \_X\_ original site \_\_\_\_ moved date

#### Describe the present and original (if known) physical appearance

Richland Baptist Church is a small, mid-1840's, Greek Revival style church located in rural Twiggs County, Georgia. The nominated property contains a small historic cemetery associated with the church. The three and one half-acre site is cleared in the immediate vicinity of the church and cemetery and wooded elsewhere.

The church is rectangular in plan, two stories high and gable roofed. It is built with a heavy timber frame, resting on a brick foundation, sheathed with weatherboards. Corners are finished with pilasters. The front facade features a full width, Doric style pedimented portico with four square columns. The front, except in the pediment area, is sheathed with flush siding. Entrance to the sanctuary is gained through four front doors which are paired and located between the two outer columns on each side. The two outer doors provide access to onerun, closed stairways that lead to the balcony area; the inner doors open directly to the aisles of the church. Three small second-story windows are centered over the two inner doors. The five-panel doors and windows all have simple wood surrounds. The side elevations feature five windows covered by two-story louvered In each, twelve over twelve sash are separated vertically by a wooden shutters. panel. A door is located between the fourth and fifth windows on each side. The rear has two twelve-over-twelve triple hung sash.

The church interior is one open room, a variation on the simple meetinghouse type. Original hand-planed plank pews remain, arranged in three rows separated by two aisles. Interior walls are plastered and have horizontal plank wainscoting below. The pulpit is located on a raised dias in front of the central area of the rear wall which is framed by an entablature resting on pilasters. The pulpit, flanked on both sides by railings, is presently a dark Empire style table which contrasts dramatically with the white painted interior; the original is said to have been a simple marble-topped table. A balcony, built for slaves, runs along the two sides and across the rear. It was originally hung from iron rods that are suspended from the roof trusses. When the church was restored in 1948-1949, five columns were installed under the balcony because its weight had caused a serious sag in the roof. Other repair work undertaken in 1948-1949 included the replacement of one column and the porch floor, new full width steps, and, on the interior, the replacement of the original fixtures and the installation of electric wiring.

To the east of the church is located an historic cemetery with stones dating back to 1831. It contains a variety of monuments, family plots fenced with elaborate cast iron fences, and simple markers laid out in an informal way with little order. No interments have taken place in the cemetery for many years, but it is still considered to be active. Non-historic picnic tables to the southwest of the church and two 1960's wood-framed privies to the rear are the only other structures on the property.


(continued)

Continuation sheet

### United States Department of the Interior Heritage Conservation and Recreation Service

Description

### National Register of Historic Places Inventory—Nomination Form



7

The three and one half-acre church property lies to the northside of Richland Church Road. The grounds are flat within the church clearing but slope away steeply to the rear. The surrounding woods contain many varieties of hardwood and softwood. In the cemetery area are located white cedar, magnolia and white oak trees, often associated with cemetery landscaping. Spanish moss, found very infrequently in Twiggs County, has been introduced as a further landscaping element. The property is located in an isolated part of the countryside on a low ridge top between two creeks.

Item number

#### BOUNDARY

In the absence of historical and environmental boundaries, the boundaries of the nominated property coincide with the current legal description of the property. This property, consisting of 3.57 acres, was most recently described in a plat map accompanying a Continental Can Company Deed of Gift dated October 28, 1965. Unfortunately, even this plat does not clearly delineate the property lines, and surveyor's field markings cannot be readily identified. Therefore, the boundaries shown on the attached maps should be considered as approximations of the actual 3.57 acre tract.

#### PHOTOGRAPHS

The Historic Preservation Section has determined that the photographs taken in November, 1980 still represent the character and appearance of the property. No significant changes have been made since that date.

## 8. Significance

Period prehistoric 1400–1499 1500–1599 1600–1699 1700–1799 1800–1899 1900–	Areas of Significance—C archeology-prehistoric archeology-historic agriculture architecture art commerce communications	• •	Iaw Iiterature Iiteratury IIII music	e X religion science sculpture social/ humanitarian theater transportation other (specify)
Specific dates	Ca. 1844-1845	Builder/Architect A	Attributed to "Mr. Sea	ssions"

#### Statement of Significance (in one paragraph)

Richland Baptist Church is architecturally significant as a fine and virtually unaltered example of the Greek Revival style country church built in Georgia during the antebellum period. It is the only example of such a church in Twiggs County. In terms of religious history, the church is significant as the historic home of one of Twiggs County's earliest religious congregations. These areas of significance support property eligibility under National Register criteria A and C.

The church is an excellent example of the antebellum, Greek Revival style of architecture as interpreted by a carpenter-builder. The building, with its simple massing, Doric style portico, square columns, unembellished entranceways and plain entablature, lacks the refinement and elaboration of high style Greek Revival structures; nonetheless, it is a sensitively designed, finely proportioned structure. The church is of particular interest for two reasons: The architect's method of hanging the balcony from iron rods suspended from the roof trusses is an unusual engineering feature, and the church and its site exhibit an unusual degree of integrity. Very few alterations have been made to the interior or the exterior of the structure and there are absolutely no intrusions to the immediate site or surrounding area. The church and its cemetery lie undisturbed in the countryside much as they did when the church was built and the congregation was active.

The architect of Richland Baptist Church is said to be a "Mr. Sessions of Virginia", to whom nearly a dozen other buildings, mostly plantation houses, in Twiggs and the surrounding counties have been attributed. Among these are Gleesom Hall at Wimberly Plantation and Hollywood, both in Twiggs County. Extensive research has failed to turn up significant information about Mr. Sessions, but he clearly played an important role in the architectural history of the area.

As a religious organization, Richland Baptist Church dates back to 1811, just two years after the establishment of Twiggs County in 1809. The church is significant as the historic home of one of Twiggs County's earliest religious groups. The granting of a constitution to Richland Baptist Church in 1811 was followed, in 1813, by the construction of the first church on the property, believed to have been a simple log building. The present church is the third building to be located on the site. Constructed in Ca. 1844-1845, it was built in response to the rising prosperity of the Twiggs County plantation owners and the rapid influx

(continued)

# 9. Major Bibliographical References

TONEACE.

hi	H.	17 - E		 10]
V	L		له يه ا	 in all

UNCE IN

24. ιÌ

1

يكر ا

See attached sheet.


10. Geogra	phical Data				
Acreage of nominated prop Quadrangle_name <u>Mari</u> UMT References	perty <u>3.57 acres</u> on, GA		Quadrang	e scale <u>1:24000</u>	
A 1, 7 2 7, 4 7, 8 Zone Easting	0 3 6 1 2 7 2 0 Northing	B Zone		Northing	
		P F ده مه دی ۱۹۹ <u>اور به</u>			
erbal boundary descri ee Section 7 for ve	ption and justification erbal boundary desci	ription and ju	stification.		
. · ´ Ł	an Alexa			. a., a	
ist all states and coun	nties for properties over	rlapping state or	county boundaries	· · · · ·	e d
tate N/A	code	county	·····	code	
ate	code	county	af.	code	
1. Form Pi	repared By			÷ • .,	
ame/title <u>B) Carolyn</u> A) Middle rganization <u>B)</u> Histor	inn Hopkins, Histor <u>n Brooks, National 1</u> e Georgia APDC ric Preservation Se	<u>Register Resea</u>	rcher date Feb	cuary, 20, 1982	2
A) Ma	600 Grand Building 270 Washington Stre con		telephone and B)	912 744-6160 404 656-2840	<u>.</u> .
	istoric Pres		state Georgia	ortificati	
	^		VIIICEI	eruncau	UII
	of this property within the				
5), i hereby nominate this	I <u>X</u> state storic Preservation Officer s property for inclusion in t d procedures set forth by t	the National Registe	er and certify that it ha	s been evaluated	v 89–
ate Historic Preservation	Officer signature	Elisteth	Q. Lun	•	
		Elizabeth A.	Lyon		•
				11/2 . 100	
ie State Historic	Preservation Offic	er	date	41.30 182	
le <u>State Historic</u> For NPS use only			· · · · · · · · · · · · · · · · · · ·	7/.30/82	
le <u>State Historic</u> For NPS use only I hereby certify that th	his property is included in t		er alle alle alle alle alle alle alle al	7/.30/82	
le <u>State Historic</u> For NPS use only I hereby certify that th	nis property is included in t Brannary		· · · · · · · · · · · · · · · · · · ·	71.30 182 6.22.82	
tie <u>State Historic</u> For NPS use only I hereby certify that th William H. M	nis property is included in t Brannary		er alle alle alle alle alle alle alle al	71.30 182 6.22.82	

Continuation sheet

### United States Department of the Interior Heritage Conservation and Recreation Service

Significance

### National Register of Historic Places Inventory—Nomination Form

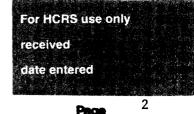


of new settlers into Twiggs County during the 1840's. The subsequent history of the congregation is significant as an example of the fate of many small, rural religious groups throughout Georgia. The church was active during the second half of the nineteenth century, but as the plantation economy withered after the Civil War and nearby Jeffersonville, the County Seat, gained prominence as a population, social and economic center, the church membership dwindled. In 1911 the last pastor resigned, and the church closed its doors. As with many old inactive churches, descendants of earlier members banded together to preserve the church. In 1928 an informal group made basic repairs to the abandoned church, and in 1948-1949, third and fourth generation families associated with the church formed the Richland Restoration League, a non-profit organization whose sole purpose was to "restore, repair, improve, rebuild, maintain and preserve" the historic church. This group is still active.

Item number

### United States Department of the Interior Heritage Conservation and Recreation Service

## National Register of Historic Places Inventory—Nomination Form



Continuation sheet	Bibliography	<b>Item number</b> 9	Page <sup>2</sup>

- Faulk, J. Lanette O. and Billy W. Jones, Comp. <u>History of Twiggs County</u> Georgia. Easley, S. C.: Georgia Genealogical Reprints, 1960.
- Faulk, J. Lanette O., Comp. <u>Historical Collections of Richland Baptist Church</u>. Macon: J. W. Burke and Co., 1950.
- Middle Georgia Area Planning and Development Commission. <u>Architectural Heritage</u> of Middle Georgia: The Nineteenth Century. Macon, Georgia, 1976.