

> UNITED STATES DEPARTMENT OF THE INTERIOR NATIONAL PARK SERVICE

NATIONAL REGISTER OF HISTORIC PLACES PROPERTY PHOTOGRAPH FORM

1975
101.0
IN 5 1975

SEE INSTRUCTIONS IN HOW TO COMPLETE NATIONAL REGISTER FORMS TYPE ALL ENTRIES -- ENCLOSE WITH PHOTOGRAPH

1 NAME

HISTORIC Aberdeen Highlands Historic District

AND/OR COMMON

2	CITY, TOWN Aberdeen	COUNTY Brown	STATE So. Dak.
-			
3	PHOTO REFERENCE		
	PHOTO CREDIT Edith French	DATE OF PHOTO M	ay 1974
		110	ay 1974
	NEGATIVE FILED AT Historical Preservation Center, Ve	rmillion, SD	
4	IDENTIFICATION		
	DESCRIBE VIEW, DIRECTION, ETC. IF DISTRICT, GIVE BUILDING NAME & STREET	1306 N. Main view from south	рното NO.
	# 8038		



> UNITED STATES DEPARTMENT OF THE INTERIOR NATIONAL PARK SERVICE

NATIONAL REGISTER OF HISTORIC PLACES PROPERTY PHOTOGRAPH FORM

FOR NF	S USE ONI	.Y		Ċ.
DEODU	(m 10)			
HECEIV	EDAPR 0	9 1975		
DATE E	NTERED	JUN 5	1975	

SEE INSTRUCTIONS IN HOW TO COMPLETE NATIONAL REGISTER FORMS TYPE ALL ENTRIES -- ENCLOSE WITH PHOTOGRAPH

1	N	A	N	1	E

HISTORIC Aberdeen Highlands Historic District

AND/OR COMMON

2	LOCAT	ION					
	CITY, TOWN	Aberdeen	VICINITY OF	COUNTY	Brown	STATE	So. Dak.
3	РНОТО	REFERENCE					
	PHOTO CREDIT	Edith French		DATE OI	_{Е РНОТО} Ма	ay 1974	

NEGATIVE FILED AT Historical Preservation Center, Vermillion, SD

IDENTIFICATION

DESCRIBE VIEW, DIRECTION, ETC. IF DISTRICT, GIVE BUILDING NAME & STREET

т 1216 North Main РНОТО NO 2 view from southwest

528



> UNITED STATES DEPARTMENT OF THE INTERIOR NATIONAL PARK SERVICE

NATIONAL REGISTER OF HISTORIC PLACES PROPERTY PHOTOGRAPH FORM

FOR NPS USE ON	ILY		
RECEIVEDAPR	0 9 1975		
	JUN 5	1975	
DATE ENTERED		~~~~	

SEE INSTRUCTIONS IN HOW TO COMPLETE NATIONAL REGISTER FORMS TYPE ALL ENTRIES -- ENCLOSE WITH PHOTOGRAPH

T AT TIALT				
HISTORIC	Aberdeen	Highlands	Historic	District

AND/OR COMMON

NAME

2 LOCAT	ION			
CITY, TOWN	Aberdeen	VICINITY OF	COUNTY Brown	STATE SO. Dak.
3 РНОТС	REFERENCE			
PHOTO CREDI	^T Edith French		ДАТЕ ОГ РНОТО Мау	1974

NEGATIVE FILED AT Historical Preservation Center, Vermillion, SD


IDENTIFICATION

DESCRIBE VIEW, DIRECTION, ETC. IF DISTRICT, GIVE BUILDING NAME & STREET 1300 block N. Main PHOTO NO 3 view from southeast



> UNITED STATES DEPARTMENT OF THE INTERIOR NATIONAL PARK SERVICE

NATIONAL REGISTER OF HISTORIC PLACES PROPERTY PHOTOGRAPH FORM



SEE INSTRUCTIONS IN HOW TO COMPLETE NATIONAL REGISTER FORMS TYPE ALL ENTRIES -- ENCLOSE WITH PHOTOGRAPH

N	A	N	1]	E

HISTORIC Aberdeen Highlands Historic District

AND/OR COMMON

2 LOCAT	ION			
CITY, TOWN	Aberdeen	VICINITY OF	COUNTY Brown	STATE SO. Dak.
3 PHOTO	REFERENCE			
PHOTO CREDI	T Edith French		ДАТЕ ОГ РНОТО Мау	1974

NEGATIVE FILED AT Historical Preservation Center, Vermillion, SD

IDENTIFICATION

DESCRIBE VIEW, DIRECTION, ETC. IF DISTRICT, GIVE BUILDING NAME & STREET 1404 North Main PHOTO NO 4 view from west

598



UNITED STATES DEPARTMENT OF THE INTERIOR NATIONAL PARK SERVICE

NATIONAL REGISTER OF HISTORIC PLACES PROPERTY PHOTOGRAPH FORM

FOR NPS USE O	NLY		
RECEIVEDAPR	0.0.1075		
In the second se	v a 1975		
	JUN 5	1975	•
DATE ENTERED			

SEE INSTRUCTIONS IN HOW TO COMPLETE NATIONAL REGISTER FORMS TYPE ALL ENTRIES -- ENCLOSE WITH PHOTOGRAPH

1	NAME
---	------

HISTORIC Aberdeen Highlands Historic District

AND/OR COMMON

LOCATION CITY, TOWN Aberdeen	VICINITY OF	COUNTY Brown	STATE SO. Dak.
PHOTO CREDIT Edith Fren		DATE OF PHOTO	May 1974
NEGATIVE FILED AT Histori	cal Preservation Center,	Vermillion, SD	• 0 · N · .



Aberdeen Highlands Historic District Abendeen, South Dakota Brown County Edie French May 1974 Historical Preservation Center 1300 block N. Main looking south



> UNITED STATES DEPARTMENT OF THE INTERIOR NATIONAL PARK SERVICE

NATIONAL REGISTER OF HISTORIC PLACES PROPERTY PHOTOGRAPH FORM

FOR NPS USE O	NLY		
RECEIVEDAPR	0 9 1975	i i	
			_
DATE ENTERED	JUN 5	1975	

SEE INSTRUCTIONS IN HOW TO COMPLETE NATIONAL REGISTER FORMS TYPE ALL ENTRIES -- ENCLOSE WITH PHOTOGRAPH

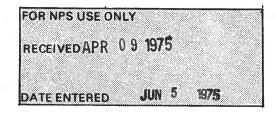
1	NAME HISTORIC Aberdeen Highlands Historic District					
	AND/OR COMM	MON				
2	LOCAT	ION				
	CITY, TOWN	Aberdeen	VICINITY OF	COUNTY Brown	state S. D.	
" 3	РНОТС	REFERENC	ĴE			
	PHOTO CREDIT	Edith French		рате оғ рното Ma	y 1974	
	NEGATIVE FILE	^{∎ AT} Historica]	Preservation Center, Ver	rmillion, SD		
4	IDENTI	FICATION			-	
	DESCRIBE VIEW	N, DIRECTION, ETC. IF D		1314 North Main view from west	рното NO 7	



> UNITED STATES DEPARTMENT OF THE INTERIOR NATIONAL PARK SERVICE

NATIONAL REGISTER OF HISTORIC PLACES **PROPERTY PHOTOGRAPH FORM**

= 202.8



SEE INSTRUCTIONS IN HOW TO COMPLETE NATIONAL REGISTER FORMS TYPE ALL ENTRIES -- ENCLOSE WITH PHOTOGRAPH

1	NAME						
	HISTORIC	Aberdeen Highl	ands Historic District				
	AND/OR COMM	ION					<u> </u>
2	LOCAT	ION					
	CITY, TOWN	Aberdeen	VICINITY OF	COUNTY BY	°own	STATE	So. Dak.
3	РНОТО	REFERENCE	r I				
×.	PHOTO CREDIT	Edith French	- (2011)	DATE OF PH	ото Мау 197	74	
	NEGATIVE FILE	DAT Historical	Preservation Center, V	ermillion, SD	1		
. 4	IDENTI	FICATION					
	DESCRIBE VIEV	V, DIRECTION, ETC. IF DIST	RICT, GIVE BUILDING NAME & STREET	1403 North Ma	in PF	HOTO NO	8

view from southeast

ABERDEEN HIGHLANDS HISTORIC DISTRICT


 1419
 1420

 1411
 1410

 1403
 1404

 1323
 1322



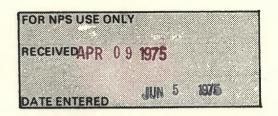


N

■ EXCEPTIONAL PERIOD
 ■ GOOD PERIOD
 □ BLENDING
 ∞ DISTRACTING
 ■ VERY DISTRACTING

UNITED STATES DEPARTMENT OF THE INTERIOR NATIONAL PARK SERVICE

NATIONAL REGISTER OF HISTORIC PLACES PROPERTY MAP FORM



SEE INSTRUCTIONS IN HOW TO COMPLETE NATIONAL REGISTER FORMS TYPE ALL ENTRIES -- ENCLOSE WITH MAP

							and the second sec		
1	NAME								
	AND/OR COM	AMON Same							
2	LOCA'	TION Aberdeen	VICINI	TY OF	COUNTY Brown	STATE	So. Dak.		
3	MAP R SOURCE	REFERENCE Sketch map							
	SCALE	none	DATE	May 1974					
4	4 REQUIREMENTS TO BE INCLUDED ON ALL MAPS 1. PROPERTY BOUNDARIES 2. NORTH ARROW 3. UTM REFERENCES		2	-	•	IN T :242	27-74		