

Pill Hill Historic District streetscape along 8th AVE / LEPT: 310 8th AVE., RIGHT: 314 8th AVE.
Rochester, MN
07824-7

Streetscope on 8th Avenue SW from 4th Street SW/LEFT: 310 8TH ANE, RIGHT: 314 8TH ANE 07824 FT PIU Hill Residential His toric District
Rochester, MN
Charles W. Nelson
May 1985
MN Hist. Soc. 690 Cedar St. St. Paul, MN 55101
Facing NE

From the Collection of the MINNESOTA HISTORICAL SOCIETY

DO NOT REPRODUCE
WITHOUT WRITTEN PERMISSION

NOTICE
This Material May Be
Protected By Copyright
(Law Title 17 U.S. Code)



Pill Hill Historic District streetsage/LEPT: 815 380 ST., CENTER: 801 380 ST., RIGHT: 799 380 ST.
Rochester, MN
07824-14

Streetscape or 3rd street SW from 8th Avenue SW/LEFT: 815 3825T., CENTER: 801 3825T.,

Pill Hill Residential Historic District

Rochester, MN

Charles W. Nelson

May 1985

MN Hist. Soc. 690 Cedar St. St. Paul, MN 55101

facing NW

From the Collection of the MINNESOTA HISTORICAL SOCIETY

DO NOT REPRODUCE WITHOUT WRITTEN PERMISSION NOTICE
This Material May Be
Protected By Copyright
(Law Title 17 U.S. Code)



Pill Hill Historic District streetscape along 4th St. /LEFT: 827 ATH ST. SW, RIGHT: 823 ATH ST., SW Rochester, MN 07824-10

Streetscope on 4th Street SW from 9th Number SW/LEFT: 827 4TH ST. SW, RIGHT. 823 4TH ST. SW

Pill Hill Residential Historic District

Rochester, MN

Charles W. Nelson

May 1985

MN Hist. Soc. 690 Cedar St. St. Paul, MN 55101

Facing NE

From the Collection of the MINNESOTA HISTORICAL SOCIETY

DO NOT REPRODUCE
WITHOUT WRITTEN PERMISSION

NOTICE

This Material May Be Protected By Copyright (Law Title 17 U.S. Code)



Pill Hill Historic District Streetscape along 4th St. / 932 4th ST. SW Rochester, MN
07824-15

Streetscape on 4th Street SW from 10th Avenue SW / 932 ATH ST. SW Pill Hill Residential Historic District
Rochester, MN
Charles W. Nelson
May 1985
MN Hist. Soc. 690 Cedar St. St. Paul, MN 55101

From the Collection of the MINNESOTA HISTORICAL SOCIETY

facing SE

DO NOT REPRODUCE
WITHOUT WRITTEN PERMISSION

This Material May Be Protected By Copyright (Law Title 17 U.S. Code)



Pill Hill Historic District streetsage along 8th St. / LEFT: 827 8th ST. SW, RIGHT: 815 8th ST.SW.
Rochester, MN
07825-12

8th Street SW from 9th Avenue SW streetscape /LEFT: 827 8HST.SW, RIGHT: 815 8HST.SW 07825 H2
Pill Hill Residential Historic District
Rochester, mn
Charles W. Nelson
May 1985
MN Hist. Soc. 690 Cedar St. St. Paul, MN 55101

facing NE

From the Collection of the MINNESOTA HISTORICAL SOCIETY

DO NOT REPRODUCE
WITHOUT WRITTEN PERMISSION

NOTICE

This Material May Be Protected By Copyright (Law Title 17 U.S. Code)



Pill Hill Historic District streetscope along 4th St/FARLEFT: 716 4th ST.SW, CENTER: 720 4th ST.SW,
Rochester, MN
07824-6

Streetscope on 4th Street SW from 8th Avenue SW FAR LEFT: 7164# 5T. SW, CENTER: 720 4TH ST. SW) 7824 # 6
PIN HIN Residential Historic District RIGHT: 724 4TH ST. SW

Rochestar, MN

Charles W. Nelson

May 1986
MN Hist. Soc. 690 Cedar St. St. Paul, MN 55101

facing SE

From the Collection of the MINNESOTA HISTORICAL SOCIETY

DO NOT REPRODUCE WITHOUT WRITTEN PERMISSION NOTICE
This Material May Be
Protected By Copyright
(Law Title 17 U.S. Code)



Pill Hill Historic District streetscape ALONG 9th AUE/LEFT: 709 9TH AVE., RIGHT: 701 9TH AVE.
Rochester, MN
07825-16

Streetscape on 9th Avenue SW from 7th Street SW/LEFT: 709 9TH AVE., RIGHT: 701 9TH AVE.

Pill Hill Residential Historic District

Rochester, MN

Charles W. Nelson

May 1985

MN Hist. Soc. 690 Cedar St. St. Pawl, MN 55101

Focing. SW

From the Collection of the MINNESOTA HISTORICAL SOCIETY

DO NOT REPRODUCE
WITHOUT WRITTEN PERMISSION

NOTICE
This Material May Be
Protected By Copyright
(Law Title 17 U.S. Code)



Pill Hill Historic District Street scape Along 8th St./LEFT: 919 BTH ST. SW, CANTER: 915 BTH ST. SW-NON CONTRIBUTING,
Rochester, MN
07825-11

Streetscope on 8th Street SW from 9th Avenue SW/LEFT: 919 8th ST.SW, CENTER: 915 8th ST.SW-PILL Hill Residential Historic District NONCONTRIBUTING, RIGHT: 909 8th ST.SW Rochester, MN
Charles W. Nelson
May 1985
MN Hist. Soc. 690 Cedar St. St. Paul, MN 55101
facing NW

From the Collection of the MINNESOTA HISTORICAL SOCIETY

DO NOT REPRODUCE
WITHOUT WRITTEN PERMISSION

NOTICE
This Material May Be
Protected By Copyright
(Law Title 17 U.S. Code)



WATER TOWERS IN ST. MARY'S PARK
PILL HILL RESIDENTIAL HISTORIC DISTRICT
ROCHESTER, OLMSTED CO., MINNESOTA
010543 #14

WATER TOWERS IN ST. MARY'S PARK
PILL HILL RESIDENTIAL HISTORIC DISTRICT
ROCHESTER, MINNESOTA
MICHAEL KOOP
APPIL 1990
AU DEPT-MINNESOTA HISTORICAL SOCIETY
690 CEDAR ST., ST. PAUL, MN 55101
NORTH WEST

From the Collection of the MINNESOTA HISTORICAL SOCIETY

DO NOT REPRODUCE WITHOUT WRITTEN PERMISSION NOTICE
This Material May Be
Protected By Copyright
(Law Title 17 U.S. Code)

010543=14



LEFT: 831 9TH AVE SW, RIGHT: 801 9TH AVE SW PILL HILL RESIDENTIAL HISTORIC DISTRICT POCHESTER, OLM STED CO., MINNESOTA 010543 410

801 (RIGHT) AND 831 (LEFT) 9TH AVE PILL HILL RESIDENTIAL HISTORIC DISTRICT ROCHESTER, MINNESOTA MICHAEL KOOP APRIL 1990 AV DEPT- MINNESOTA HISTORICAL SOCIETY 690 CEDAR ST., ST. PAUL, MN 3510/

From the Collection of the MINNESOTA HISTORICAL SOCIETY

DO NOT REPRODUCE WITHOUT WRITTEN PERMISSION NOTICE

This Material May Be Protected By Copyright (Law Title 17 U.S. Code)



PAR LEFT: 827-4TH ST. SW LEFT: 823-4TH ST. SW, CENTER: 819-4TH ST. SW, RIGHT: 807-4TH ST. SW, CENTER: 819-4TH ST. SW, RIGHT: 807-4TH ST. SW, RIGHT: 807-4TH ST. SW, RIGHT: 807-4TH ST. SW, RIGHT: 807-4TH ST. SW, CENTER: 819-4TH ST. SW, RIGHT: 807-4TH ST. SW, RIGHT: 807-4TH

FAR LEFT: 827 4TH ST. SW, LEFT: 82B 4TH ST. SW
CENTER; 819 4TH ST. SW, RIGHT: 807 4TH ST. SW
PILL HILL RESIDENTIAL HISTORIC DISTRICT
ROCHESTER, MINNESOTA
MICHAEL KOOP
APRIL 1990
AV DEPARTMENT-MINNESOTA HISTORICAL SOCIETY
690 CEDAR ST., ST. PAUL, MN 55101

From the Collection of the MINNESOTA HISTORICAL SOCIETY

DO NOT REPRODUCE WITHOUT WRITTEN PERMISSION NOTICE
This Material May Be
Protected By Copyright

010543#25

(Law Title 17 U.S. Code)



LEFT: 818-4TH ST.SW, CENTER: 822-ATHST.SW, RIGHT: 830-4TH ST.SW PILL HILL RESIDENTIAL HISTORIC DISTRICT ROCHESTER, OLMISTED CO., MINNESOTA

010543 4/6

LEFT: 818 4th ST. SW, CENTER: 822 4TH ST. SW, RIGHT: 830 4th ST. SW-010543#16
PILL HILL RESIDENTIAL HISTORIC DISTRICT
ROCHESTER, MINNESOTA
MICHAEL KOOP
APRIL 1990
AN DEPT- MINNESOTA HISTORICAL SOCIETY
690 CEDAR ST., ST. PAUL, MN 55101
SOUTH

From the Collection of the

MINNESOTA HISTORICAL SOCIETY

DO NOT REPRODUCE WITHOUT WRITTEN PERMISSION NOTICE
This Material May Be
Protected By Copyright
(Law Title 17 U.S. Code)



LEFT: 822. 4TH ST. SW, RIGHT: 830- 4TH ST. SW PILL HILL RESIDENTIAL HISTORIC DISTRICT ROCHESTER, OLMSTED CO., MINNESOTA

LEFT: 822 4TH ST. SW, RIGHT: 830 4TH ST. SW

PILL HILL RESIDENTIAL HISTORIC DISTRICT

ROCHESTER, MINNESOTA

CHARLES NELSON

MAY 1985

AV DEPT- MINNESOTA HISTORICAL SOCIETY

690 CEDAR ST., ST. PAUL, MN 5510)

SOUTHEAST

From the Collection of the MINNESOTA HISTORICAL SOCIETY

DO NOT REPRODUCE
WITHOUT WRITTEN PERMISSION

NOTICE

07824#11

This Material May Be Protected By Copyright (Law Title 17 U.S. Code)



904 4TH ST-SW PILL HILL RESIDENTIAL HISTORIC DISTRICT ROCHESTER, OLMSTED CO., MINNESOTA

010543 45

NON CONTRIBUTING

904 JH ST. SW
PILL HILL RESIDENTIAL HISTORIC DISTRICT
ROCHESTER, MINNESOTA
MICHAEL KOOP
APRIL 1990
AV DEPT-MINNESOTA HISTORICAL SOCIETY
690 CEDAR ST., ST. PAUL, MN 55101
SOUTHWEST

From the Collection of the

MINNESOTA HISTORICAL SOCIETY

NONCONTRIBUTING

DO NOT REPRODUCE
WITHOUT WRITTEN PERMISSION

NOTICE
This Material May Be
Protected By Copyright
(Law Title 17 U.S. Code)



PILL HILL RESIDENTIAL HISTORIC DISTRICT
ROCHESTER, OLMSTED CO., MINNESOTA

010543 420

RIGHT: 719 5TH ST. SW

PILL HILL RESIDENTIAL HISTORIC DISTRICT

ROCHESTER, MINNESOTA

MICHAEL KOOP

APRIL 1990

AV DEPT- MINNESOTA HISTORICAL SOCIETY

GOO CEDAR ST., ST. PAUL, MN 55101

MORTHEAST

From the Collection of the MINNESOTA HISTORICAL SOCIETY

DO NOT REPRODUCE
WITHOUT WRITTEN PERMISSION

NOTICE
This Material May Be
Protected By Copyright
(Law Title 17 U.S. Code)



NEAR RIGHT: 815 5TH ST.SW FAR RIGHT: 809-5TH ST.SW PILL HILL RESIDENTIAL HISTORIC DISTRICT ROCHESTER, OLMSTED CO., MINNESOTA

NEAR RIGHT: 815 5TH ST.SW, FAR RIGHT: 809 5TH ST SW 010545

PILL HILL RESIDENTIAL HISTORIC DISTRICT

POCHESTER, MINNESOTA

MICHAEL KOOP

APRIL 1990

AV DEPT- MINNESOTA HISTORICAL SOCIETY

690 CEDAR ST., ST. PAUL, MN 55101

NORTHWEST

From the Collection of the MINNESOTA HISTORICAL SOCIETY

DO NOT REPRODUCE WITHOUT WRITTEN PERMISSION NOTICE
This Material May Be
Protected By Copyright
(Law Title 17 U.S. Code)



925 GIHST. SW PILL HILL RESIDENTIAL HISTORIC DISTRICT ROCHESTER, OLMSTED CO., MINNESOTA 010543 #12

925 GTH ST. SW

PILL HILL RESIDENTIAL HISTORIC DISTRICT

ROCHESTER, MINNESOTA

MICHAEL KOOP

APPIL 1990

AV DEPT-MINNESOTA HISTORICAL SOCIETY

690 CEDAR ST., ST. PAUL, MN 55101

NORTHEAST

From the Collection of the MINNESOTA HISTORICAL SOCIETY

DO NOT REPRODUCE
WITHOUT WRITTEN PERMISSION

NOTICE
This Material May Be
Protected By Copyright
(Law Title 17 U.S. Code)



LEFT: 1014-714 ST-SW, CAVTER: 1104-714ST-SW, RIGHT: 1120-714 ST.SW (NC)
PILL HILL RESIDENTIAL HISTORIC DISTRICT
ROCHESTER, OLMSTED CO., MINNESOTA

LEFT: 1014 7th ST.SW, CENTER: 1104 7th ST.SW,

RIGHT: 1120 7th ST.SW (NONCONTRIBUTING)

PILL HILL RESIDENTIAL HISTORIC DISTRICT

ROCHESTER, MINNESOTA

CHARLES NELSON

MAY 1985

AV DEPT- MINNESOTA HISTORICAL SOCIETY

690 CEDAR ST., ST. PAUL, MN 5510)

SOUTHEAST

From the Collection of the MINNESOTA HISTORICAL SOCIETY

DO NOT REPRODUCE
WITHOUT WRITTEN PERMISSION

NOTICE
This Material May Be
Protected By Copyright
(Law Title 17 U.S. Code)



LEFT: 1115-7th ST.SW, RIGHT: 1103 7th ST.SW (NC)
PILL HILL RESIDENTIAL HISTORIC DISTRICT
ROCHESTER, OLMSTED CO., MINNESOTA
010543 #11

010543711 LEFT: 1115 TH ST. SW, RIGHT: 1103 TH ST. SW (NC) PILL HILL RESIDENTIAL HISTORIC DISTRICT ROCHESTER, MINNESOTA MICHAEL KOOP APRIL 1990 AV DEPT- MINNESOTA HISTORICAL SOCIETY 690 CEPAR ST., ST. PAUL, MN 55101 NORTHWEST

From the Collection of the MINNESOTA HISTORICAL SOCIETY

DO NOT REPRODUCE WITHOUT WRITTEN PERMISSION



115 JEH ST. SW PILL HILL RESIDENTIAL HISTORIC DISTRICT ROCHESTER, OLMSTED CO., MINNESOTA 07825 4

PILL HILL RESIDENTIAL HISTORIC DISTRICT
ROCHESTER, MINNESOTA
CHARLES NELSON
MAY 1985
AV DEPT- MINNESOTA HISTORICAL SOCIETY
690 CEDAR ST., ST. PAUL, MN 55101

From the Collection of the MINNESOTA HISTORICAL SOCIETY

DO NOT REPRODUCE
WITHOUT WRITTEN PERMISSION



803 8TH ST. SW PILL HILL RESIDENTIAL HISTORIC DISTRICT ROCHESTER, OLMSTED CO., MINNESOTA 010543 #8

BOB SH ST. SW

PILL HILL RESIDENTIAL HISTORIC DISTRICT

ROCHESTER, MINNESOTA

MICHAEL KOOP

APRIL 1990

AV DEPT- MINNESOTA HISTORICAL SOCIETY

690 CEDAR ST., ST. PAUL, MIN 55101

010543#8

From the Collection of the MINNESOTA HISTORICAL SOCIETY

DO NOT REPRODUCE WITHOUT WRITTEN PERMISSION



815 8TH ST. SW PILL HILL RESIDENTIAL HISTORIC DISTRICT POCHESTER, OLMSTED CO., MINNESOTA

0/0543 #7

815 8TH ST. SW PILL HILL RESIDENTIAL HISTORIC DISTRICT ROCHESTER, MINNESOTA MICHAEL LOOP APRIL 1990 AN DEPT- MINNESOTA HISTORICAL SOCIETY 690 CEDAR ST., ST. PAUL, MN 95101 NORTHWEST

From the Collection of the MINNESOTA HISTORICAL SOCIETY

DO NOT REPRODUCE
WITHOUT WRITTEN PERMISSION

NOTICE
This Material May Be
Protected By Copyright
(Law Title 17 U.S. Code)



828 8TH ST. SW PILL HILL RESIDENTIAL HISTORIC DISTRICT ROCHESTER, OLMSTED CO., MINNESOTA 07825 #10

818 8TH ST SW

PILL HILL RESIDENTIAL HISTORIC DISTRICT

ROCHESTER, MININESOTA

CHARLES NELSONI

MAY 1985

AV DEPT- MININESOTA HISTORICAL SOCIETY

690 CEDAR ST., ST. PAUL, MN 55/01

SOUTHEAST

From the Collection of the MINNESOTA HISTORICAL SOCIETY

DO NOT REPRODUCE
WITHOUT WRITTEN PERMISSION

NOTICE



LEFT: 310 8TH AVE SW, CENTER: 314 8TH AVESW, RIGHT: 512 8TH AVESWI PILL HILL RESIDENTIAL HISTORIC DISTRICT ROCHESTER, CLMSTED CO., MINNESOTA.

LEFT: 310 8th AVE SW, CENTER: 314 8TH AVE SW,
RIGHT: 322 8th AVE. SW
PILL HILL RESIDENTIAL HISTORIC DISTRICT
ROCHESTER, MINNESOTA
MICHAEL KOOP
APRIL 1990
AV DEPT- MINNESOTA HISTORICAL SOCIETY
690 CEDAR ST., ST. PAUL, MN 55101.
NORTHEAST

From the Collection of the MINNESOTA HISTORICAL SOCIETY

DO NOT REPRODUCE
WITHOUT WRITTEN PERMISSION

NOTICE
This Material May Be
Protected By Copyright
(Law Title 17 U.S. Code)



LEFT: 425 9TH AVESW, CONTER: 421 9TH AVE SW PILL HILL RESIDENTIAL HISTORIC DISTRICT ROCHESTER, OLMSTED CO., MINNESOTA 010543 #3

LEFT: 425 9TH AVE SW CENTER: 12/ 9TH AVE SW

PILL HILL RESIDENTIAL HISTORIC DISTRICT

POCHESTER, MINNESOTA

MICHAEL KOOP

APRIL 1990

AV DEPT- MINNESOTA HISTORICAL SOCIETY

630 CEDAR ST., ST. PAUL, MN 5510 |

NORTHWEST

From the Collection of the MINNESOTA HISTORICAL SOCIETY

DO NOT REPRODUCE
WITHOUT WRITTEN PERMISSION



LEFT: 508 9TH AVESW, RIGHT: 510 9TH AVE SW PILL HILL RESIDENTIAL HISTORIC DISTRICT ROCHESTER, OZMISTED CO., MINNESOTA 07825 #19

LEFT: 508 9TH AVE. SW, RIGHT: 510 9TH AVE. SW PILL HILL RESIDENTIAL HISTORIC DISTRICT POCHESTER, MINNESOTA CHAPLES NELSON MAY 1985 AV DEPT- MINNESOTA HISTORICAL SOCIETY 690 CEDAR ST., ST. PAUL, MN 55101

NORTHEAST

From the Collection of the MINNESOTA HISTORICAL SOCIETY

DO NOT REPRODUCE WITHOUT WRITTEN PERMISSION NOTICE

07825#19



525 9TH AVE SW PILL HILL RESIDENTIAL HISTORIC DISTRICT ROCHESTER, OLMSTED CO., MINNESOTAL 010543 # 22

525 9TH AVE. SW PILL HILL RESIDENTIAL HISTORIC DISTRICT ROCHESTER, MINNESOTA MICHAEL KOOP APRIL 1990 AV DEPT- MINNESOTA HISTORICAL SOCIETY 690 CEDAR ST., ST. PAUL, MN 55/01 NORTHWEST

From the Collection of the MINNESOTA HISTORICAL SOCIETY

DO NOT REPRODUCE WITHOUT WRITTEN PERMISSION NOTICE

010543#22



LEFT: 621 9TH AVE SW, GENTER: 617 9TH AVE.SW.
PILL HILL RESIDENTIAL HISTORIC DISTRICT
ROCHESTER, OLMSTED CO., MINNESOTA
010543 #23

LEFT: 611 9TH AVE SW CENTER: 617 9TH AVE, SW
PILL HILL RESIDENTIAL HISTORIC DISTRICT
ROCHESTER, MINNESOTA
MICHAEL KOOP
APRIL 1990
AV DEPT-MINNESOTA HISTORICAL SOCIETY
690 CEDAR ST., ST. PAUL, MN 55/01
NORTHWEST

From the Collection of the MINNESOTA HISTORICAL SOCIETY

DO NOT REPRODUCE
WITHOUT WRITTEN PERMISSION

NOTICE

010543#23



LEFT: 709 9TH AVE. SW, CENTER! 70/ 9TH AVE. SW PILL HILL RESIDENTIAL HISTORIC DISTRICT POCHESTER, OLMSTED CO., MINNESOTA

LEFT: 709 9th AVE. SW CENTER: 701 9th AVE SW
PILL HILL RESIDENTIAL HISTORIC DISTRICT
ROCHESTER, MINNESOTA
MICHAEL KOOP
APRIL 1990
AV DEPT-MINNESOTA HISTORICAL SOCIETY
690 CEDAR ST., ST. PAUL, MN 55/01

From the Collection of the MINNESOTA HISTORICAL SOCIETY

DO NOT REPRODUCE
WITHOUT WRITTEN PERMISSION

NOTICE
This Material May Be

010543424

Protected By Copyright (Law Title 17 U.S. Code)




LEFT: 709 STEP AVE SW, RIGHT: 701 STEP AVE. SW PILL HILL RESIDENTIAL HISTORIC DISTRICT ROCHESTER, OLMSTED CO., MINNESOTA

LEFT: 709 9TH AVE SW RIGHT: 701 9TH AVE SW PILL HILL RESIDENTIAL HISTORIC DISTRICT ROCHESTER, MINNESOTA MICHAEL KOOP APRIL 1990 DEPT- MINNESOTA HISTORICAL SOCIETY 690 CEDAR ST., ST. PAUL, MN 55/01 SOUTH WEST

From the Collection of the **MINNESOTA HISTORICAL SOCIETY**

DO NOT REPRODUCE WITHOUT WRITTEN PERMISSION NOTICE

010543 #4



523 9TH AVESW PILL HILL RESIDENTIAL HISTORIC DISTRICT ROCHESTER, CLINSTED CO., MINNESOTA

PILL HILL RESIDENTIAL HISTORIC DISTRICT
ROCHESTER, MINNESOTA
CHARLES NELSONI
MAY 1985
AN DEPT-MINNESOTA HISTORICAL SOCIETY
690 CEDAR ST., ST. PAUL, MN 55101
SOUTH WEST

From the Collection of the MINNESOTA HISTORICAL SOCIETY

DO NOT REPRODUCE
WITHOUT WRITTEN PERMISSION

NOTICE

This Material May Be Protected By Copyright (Law Title 17 U.S. Code)



CANTER: 436 10TH AVESN, RIGHT: 506 10TH AVESN
PILL HILL RESIDENTIAL HISTORIC DISTRICT
POCHESTER, OLMSTED CO., MINNESOTA
010543 #13

CENTER: 484 10TH AVE.SN, RIGHT 1506 10TH AVE. SW
PILL HILL RESIDENTIAL HISTORIC DISTRICT
ROCHESTER, MINNESOTA
MICHAEL KOOP
APRIL 1990
AV DEPT-MINNESOTA HISTORICAL SOCIETY
690 CEDAR ST., ST. PAUL, MN 5510/

From the Collection of the MINNESOTA HISTORICAL SOCIETY

DO NOT REPRODUCE
WITHOUT WRITTEN PERMISSION

NOTICE

010543#13



62 10TH AVESW PILL HILL RESIDENTIAL HISTORIC DISTRICT ROCHESTER, OLMSTED CO., MINNESOTA 07824 419

GIZ 10TH AVE SW PILL HILL RESIDENTIAL AISTORIC DISTRICT ROCHESTER, MINNESOTA CHARLES NELSON MAY 1985 AV DEPT-MINNESOTA HISTORICAL SOCIETY 690 CEDAR ST., ST. PAUL, MIN 55/01 SOUTHFART

From the Collection of the MINNESOTA HISTORICAL SOCIETY

DO NOT REPRODUCE
WITHOUT WRITTEN PERMISSION

NOTICE

This Material May Be Protected By Copyright (Law Title 17 U.S. Code)



615 10TH AVE SW PILL HILL RESIDENTIAL HISTORIC DISTRICT ROCHESTER, OLMSTED CO., MINNESOTA 07824 418

GIS IOTH AVE. SW

PILL HILL RESIDENTIAL HISTORIC DISTRICT

POCHESTER, MINNESOTA

CHAPLES NELSON

MAY 1985

AV DEPT-MINNESOTA HISTORICAL SOCIETY

BOO CEDAR ST., ST. PAUL, MN 55101

SOUTHWEST

NOTICE
This Material May Be
Protected By Copyright
(Law Title 17 U.S. Code)

07824#18

From the Collection of the MINNESOTA HISTORICAL SOCIETY

DO NOT REPRODUCE WITHOUT WRITTEN PERMISSION



LEFT: 725 10th AVE SW, CENTER: 123 10th AVE SW PILL HILL RESIDENTIAL HISTORIC DISTRICT POCHESTER, OLMSTED CO., MINNESOTA 010543 \$5

PILL HILL RESIDENTIAL HISTORIC DISTRICT
ROCHESTER, MINNESOTA
MICHAEL KOOP
APRIL 1990
AV DEPT- MINNESOTA HISTORICAL SOCIETY
690 CEDAR ST., ST. PAUL, MN 55/01

From the Collection of the MINNESOTA HISTORICAL SOCIETY

DO NOT REPRODUCE
WITHOUT WRITTEN PERMISSION

NOTICE
This Material May Be
Protected By Copyrigh

010543#5

Protected By Copyright (Law Title 17 U.S. Code)



1005 7TH ST. SW PILL HILL RESIDENTIAL HISTORIC DISTRICT POCHESTER, OLMSTED CO., MINNESOTA 07824 #20 NONCONTRIBUTING


1005 TH ST.SW
PILL HILL RESIDENTIAL HISTORIC DISTRICT
ROCHESTER, MINNESOTA
CHARLES NELSON
MAY 1985
AV DEPT- MINNESOTA HISTORICAL SOCIETY
690 CEDARST, ST. PAUL, MN 55/01
NORTHWEST
NONCONTRIBUTING

From the Collection of the MINNESOTA HISTORICAL SOCIETY

DO NOT REPRODUCE
WITHOUT WRITTEN PERMISSION

NOTICE

07824#20



MAYO FOUNDATION HOUSE
PILL HILL RESIDENTIAL HISTORIC DISTRICT
ROCHESTER, OLMSTED CO., MINNESOTA
07824 #4

MAYO FOUNDATION HOUSE
PILL HILL RESIDENTIAL HISTORIC DISTRICT

ROCHESTER, MINNESOTA

CHARLES NELSON

MAY 1985

AV DEPT-MINNESOTA HISTORICAL SOCIETY


690 CEDAR ST., ST. FAVL, MN 5570 /

NORTH WEST

From the Collection of the MINNESOTA HISTORICAL SOCIETY

DO NOT REPRODUCE
WITHOUT WRITTEN PERMISSION

NOTICE
This Material May Be
Protected By Copyright
(Law Title 17 U.S. Code)



MAYO POUNDATION HOUSE
PILL HILL RESIDENTIAL HISTORIC DISTRICT
ROCHESTER, OLMSTED CO., MINNESOTA
010543#19

MAYO FOUNDATION HOUSE
PILL HILL RESIDENTIAL HISTORIC DISTRICT
ROCHESTER, MINNESOTA
MICHAEL KOOP
APRIL 1990
AV DEPT-MINNESOTA HISTORICAL SOCIETY
690 CEDAR St., ST. PAUL, MN 55/0/

From the Collection of the MINNESOTA HISTORICAL SOCIETY

NORTH WEST

DO NOT REPRODUCE
WITHOUT WRITTEN PERMISSION

NOTICE

010543#19



LEFT: 815-320 ST. SW, CENTER: 801320 ST. SW, RIGHT: 199-320 ST. SW PILL HILL RESIDENTIAL HISTORIC DISTRICT ROCHESTER, OLMSTED CO., MINNESOTA

LEFT: 815 3º ST. SW, CENTER: 801 3º ST. SW, RIGHT: 799 3º ST.SW-010543 # 18
PILL HILL RESIDENTIAL HISTORIC DISTRICT
ROCHESTER, MININESOTA
MICHAEL KOOP
APRIL 1990
AV DEPT-MINNESOTA HISTORICAL SOCIETY
690 CEDAR ST., ST. PAUL, MN 55101
NORTHWEST

From the Collection of the MINNESOTA HISTORICAL SOCIETY

DO NOT REPRODUCE
WITHOUT WRITTEN PERMISSION