


East Skinner Butte Historic Landmark Area, Multave, Lande County, Photograph 1 of 19 Onkoon Housing & Community Conservation Department 777 Pearl Street Eugene OR 97401

Photographer unknown, 1855.

Portrait of Eugene F. Skinner, in 1855, at 46 years of age.



```
East Skinner Butte Historic
Landmark Area, Rubank, Lana (ounte,
Onaboni
```

```
Photograph 2 of 19
Housing & Community
Conservation Department
777 Pearl Street
Eugene OR 97401
```

Photographer unknown, 1875.

View from Skinner Butte, looking southeast. Deady Hall in background; Mims House (7), left of center, at original site on High Street at 4th Avenue. East Skinner Butte area primarily pasture land.




East Skinner Butte Historic Landmark Area, Rugana, Landmark Oura, Unkkon

```
Photograph 3 of 19
Housing & Community
Conservation Department
777 Pearl Street
Eugene OR 97401
```

Photographer unknown, ca 1895.

View from Skinner Butte, looking southeast. To left of center, Mims House (7), Gothic farmhouse (8), Watts House (16), and Cogswell-Miller House (25), on its original site on Pearl Street at 3rd Avenue. East Skinner Butte area during primary construction period.



- East Skinner Butte Historic Landmark Area, Rubawa, Lanve County, Onte Court
- Photograph 4 of 19 Housing & Community Conservation Department 777 Pearl Street Eugene OR 97401
- Photographer unknown, ca 1896.
- View from Skinner Butte, looking eastsoutheast. In foreground, roof tops of Ankeny House (11), Campbell House (13), and Koppe House and Barn (22); to right of center, Gothic farmhouse (8), Ham House (10) on its original site, Italianate cottage (26), on its original site, and structure (32). East Skinner Butte area during primary construction period.



East Skinner Butte Historic Landmark Area, Rucanna, Lank county OME court

Photograph 5 of 19 Lane County Museum 740 West 13th Ave. Eugene OR 97402

Photographer unknown, ca 1925.

View from Skinner Butte, looking southeast. East Skinner Butte area during secondary construction period.



East Skinner Butte Historic Landmark Area, Kulkank, LANK County, Photograph 6 of 19 Housing & Community Conservation Department 777 Pearl Street Eugene OR 97401

Judith Rees, 1980.

Henderson House(27), rear elevation, showing features of 1857 Heatherly and Bailey Tavern.



```
East Skinner Butte Historic
Landmark Area, KUGANA, GANECOUNT,
Photograph 7 of 19
Housing & Community
Conservation Department
777 Pearl Street
Eugene OR 97401
```

Mims House (32), front elevation with Gothic window at second story, original porch to be restored in 1981.



East Skinner Butte Historic Landmark Area, KUGRNG, LANK COUNTY OREGONY Photograph 8 of 19 Housing & Community Conservation Department 777 Pearl Street Eugene OR 97401

Judith Rees, 1980

Gothic farmhouse(33), view of front and northern side, exterior to be restored in 1981.



East Skinner Butte Historic Landmark Area, Kulk KN4, LANE Count Onte Count

Photograph 9 of 19 Housing & Community Conservation Department 777 Pearl Street Eugene OR 97401

Judith Rees, 1980.

Cogswell-Miller House (23), view of front and eastern side, rehabilitated in 1978.



```
East Skinner Butte Historic
Landmark Area, #ulanva, LANK County,
Onkcon
Photograph 10 of 19
Housing & Community
  Conservation Department
777 Pearl Street
Eugene OR 97401
```

Watts House (18), view of front and northern side, restored in 1978-79.



East Skinner Butte Historic Landmark Area, Zubanna, LANE County, ONTE GON

Photograph 11 of 19 Housing & Community Conservation Department 777 Pearl Street Eugene OR 97401

Judith Rees, 1980.

Koppe Barn with Koppe House (20) in background.




East Skinner Butte Historic Landmark Area, RUGRNA, LANG (OUNTY (2116(000))

Photograph 12 of 19 Housing & Community Conservation Department 777 Pearl Street Eugene OR 97401

Judith Rees, 1980.


McAlister House (26), view of front and southern side, ornamental rose plantings in foreground.



East Skinner Butte Historic Landmark Area, Rugana, LANE County. On4 GONG Photograph 13 of 19 Housing & Community Conservation Department 777 Pearl Street Eugene OR 97401

Judith Rees, 1980.

Wheeler House (13), front elevation with part of ornamental garden in view.



```
East Skinner Butte Historic
Landmark Area, KUGANK, LANG COUNTY
ONEGON
```

```
Photograph 14 of 19
Housing & Community
Conservation Department
777 Pearl Street
Eugene OR 97401
```

Looking west along alley south of Wheeler House (13), split elevation of Pearl Street visible in background.



East Skinner Butte Historic Landmark Area, #46 MMA, LANK COUNTY ONM CONT

Photograph 15 of 19 Housing & Community Conservation Department 777 Pearl Street Eugene OR 97401

Judith Rees, 1980

Pironi House (22), front elevation, with ornamental bench in foreground.



```
East Skinner Butte Historic
Landmark Area, AUGANA, LANA COUNTY
                        ONALOONE
Photograph 16 of 19
Housing & Community
  Conservation Department
777 Pearl Street
Eugene OR 97401
```

Transitional Box (34) with Ham House (35) in background.



East Skinner Butte Historic Landmark Area, RUGANA, GANK (OUNTH, ONKGON

Photograph 17 of 19 Housing & Community Conservation Department 777 Pearl Street Eugene OR 97401

Judith Rees, 1980.

Looking southwest along High Street at Henderson House(27), Queen Anne Victorian (3) and Victorian Cottage (2), from left to right.



East Skinner Butte Historic Landmark Area, *Kulanna*, *LANE(COUNTA,* ONKGCAP

Photograph 18 of 19 Housing & Community Conservation Department 777 Pearl Street Eugene OR 97401

Judith Rees, 1980.

Looking south from 3rd Avenue along Pearl Street, mature maple and walnut trees and split street elevation visible.



```
East Skinner Butte Historic
Landmark Area, Rucand, Landmark Orea, Rucand, Canada County,
Ontoch
```

```
Photograph 19 of 19
Housing & Community
Conservation Department
777 Pearl Street
Eugene OR 97401
```

View of rear of Watts House (18) and Ya-Po-Ah Terrace, in background, representative of high density residential development surrounding East Skinner Butte Historic Landmark Area.