


> UNITED STATES DEPARTMENT OF THE INTERIOR NATIONAL PARK SERVICE

NATIONAL REGISTER OF HISTORIC PLACES PROPERTY PHOTOGRAPH FORM



SEE INSTRUCTIONS IN HOW TO COMPLETE NATIONAL REGISTER FORMS TYPE ALL ENTRIES -- ENCLOSE WITH PHOTOGRAPH

NAME

HISTORIC

Monmouth Battlefield

AND/OR COMMON

Monmouth Battlefield

2 LOCATION

	CITY, TOWN Freehold	VICINITY OF	COUNTY Monmouth	state New Jersey	
3	PHOTO REFERENCE				
	PHOTO CREDIT R.E. Greenwood		DATE OF PHOTO	1975	
	NEGATIVE FILED AT Historic Sites	Survey Washington	DC 20240		

IDENTIFICATION

DESCRIBE VIEW, DIRECTION, ETC. IF DISTRICT, GIVE BUILDING NAME & STREET


Looking south at Combs Hill, near site of Wayne's second position.

PHOTO NO



> UNITED STATES DEPARTMENT OF THE INTERIOR NATIONAL PARK SERVICE

NATIONAL REGISTER OF HISTORIC PLACES PROPERTY PHOTOGRAPH FORM



SEE INSTRUCTIONS IN HOW TO COMPLETE NATIONAL REGISTER FORMS TYPE ALL ENTRIES -- IENCLOSE WITH PHOTOGRAPH

NAME HISTORIC Monmouth Battlefield			
AND/OR COMMON Monmouth B	attlefield		
LOCATION			
CITY, TOWN Freehold	VICINITY OF	COUNTY Monmouth	STATE New Jersey

PHOTO REFERENCE

PHOTO CREDIT R.E. Greenwood

DATE OF PHOTO 1975

NEGATIVE FILED AT Historic Sites Survey, Washington, D.C. 20240

IDENTIFICATION

DESCRIBE VIEW, DIRECTION, ETC. IF DISTRICT, GIVE BUILDING NAME & STREET PHOTO NO. Weamaconk Creek at the approximate site of the historic bridge, looking west.

INT: 2983-75



> UNITED STATES DEPARTMENT OF THE INTERIOR NATIONAL PARK SERVICE

NATIONAL REGISTER OF HISTORIC PLACES PROPERTY PHOTOGRAPH FORM

FOR NPS	USEONLY	
RECEIVE		
neccive		
DATE EN	ERED	

SEE INSTRUCTIONS IN HOW TO COMPLETE NATIONAL REGISTER FORMS TYPE ALL ENTRIES -- ENCLOSE WITH PHOTOGRAPH

NAME			
HISTORIC	Monmouth Battlefield		
AND/OR COMM	ON Monmouth Battlefield		
LOCATI	ON		
CITY, TOWN	FreeholdVICINITY OF	COUNTY Monmouth	STATE New Jersey
РНОТО	REFERENCE		
PHOTO CREDIT	R.E. Greenwood	DATE OF PHOTO	1975
NEGATIVE FILED	Historic Sites Survey, Washington,	D.C. 20240	

DESCRIBE VIEW, DIRECTION, ETC. IF DISTRICT, GIVE BUILDING NAME & STREET

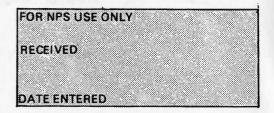
PHOTO NO

Looking north over Wemrock Brook and Weamaconk Creek from Combs Hill.



> UNITED STATES DEPARTMENT OF THE INTERIOR NATIONAL PARK SERVICE

NATIONAL REGISTER OF HISTORIC PLACES PROPERTY PHOTOGRAPH FORM



SEE INSTRUCTIONS IN HOW TO COMPLETE NATIONAL REGISTER FORMS TYPE ALL ENTRIES -- ENCLOSE WITH PHOTOGRAPH

.9

1	NAME			
	HISTORIC Monmouth Battlefield			
	AND/OR COMMON Monmouth Battlefield			
2	LOCATION			
	CITY. TOWNVICINITY OF	COUNTY Monmouth		state New Jersey
3	PHOTO REFERENCE			
	PHOTO CREDIT R.E. Greenwood	DATE OF PHOTO	1975	
	NEGATIVE FILED AT Historic Sites Survey, Washington,	D.C. 20240		

IDENTIFICATION

DESCRIBE VIEW, DIRECTION, ETC. IF DISTRICT, GIVE BUILDING NAME & STREET

PHOTO NO

Looking north from Wemrock Brook at the site of the hedgerow to Weamaconk Creek, marked by the treeline.

INT: 2983-75



> UNITED STATES DEPARTMENT OF THE INTERIOR NATIONAL PARK SERVICE

NATIONAL REGISTER OF HISTORIC PLACES PROPERTY PHOTOGRAPH FORM

FOR NPS L	JSE ONL	1	
RECEIVED			
DATE ENT			

SEE INSTRUCTIONS IN HOW TO COMPLETE NATIONAL REGISTER FORMS TYPE ALL ENTRIES -- ENCLOSE WITH PHOTOGRAPH

1 NAI	ME			
HISTOR	IC Monmouth Battlefie	Ld		
AND/O	COMMON			
	Monmouth Batt	Lefield		
2 LO0	CATION			
CITY, TO	Freehold	VICINITY OF	COUNTY Monmouth	state New Jersey
3 PHO	DTO REFERENCE			
РНОТО	CREDIT R.E. Greenwood		ДАТЕ ОГ РНОТО 1	975
NEGATI	VEFNEDAT Historic Sites :	Survey, Washington	. D.C. 20240	


IDENTIFICATION

DESCRIBE VIEW, DIRECTION, ETC. IF DISTRICT. GIVE BUILDING NAME & STREET Looking west at junction of Wemrock Brook and Weamaconk Creek, west ravine on the far right.



> UNITED STATES DEPARTMENT OF THE INTERIOR NATIONAL PARK SERVICE

NATIONAL REGISTER OF HISTORIC PLACES PROPERTY PHOTOGRAPH FORM



SEE INSTRUCTIONS IN HOW TO COMPLETE NATIONAL REGISTER FORMS TYPE ALL ENTRIES -- ENCLOSE WITH PHOTOGRAPH

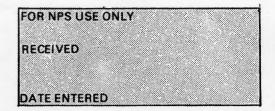
HISTORIC Monmouth Battlefield		
AND/OR COMMON Monmouth Battlefield		
LOCATION		
CITY, TOWN FreeholdVICINITY OF	COUNTY Monmouth	STATE New Jersey
PHOTO REFERENCE		
PHOTO CREDIT R.E. Greenwood	DATE OF PHOTO	1975
NEGATIVE FILED AT Historic Sites Survey, Washington	D.C. 20240	

South facade of the Craig barn.



> UNITED STATES DEPARTMENT OF THE INTERIOR NATIONAL PARK SERVICE

NATIONAL REGISTER OF HISTORIC PLACES PROPERTY PHOTOGRAPH FORM



SEE INSTRUCTIONS IN HOW TO COMPLETE NATIONAL REGISTER FORMS TYPE ALL ENTRIES -- ENCLOSE WITH PHOTOGRAPH

1 NAME				
HISTORIC Monmouth Battleft	eld			
AND/OR COMMON Monmouth Battlef	ield			
2 LOCATION				
CITY, TOWN Freehold	VICINITY OF	COUNTY Monmouth	state New Jersey	
3 PHOTO REFERENCE				
PHOTO CREDIT R.E. Greenwood		DATE OF PHOTO	L975	
NEGATIVE FILED AT Historic Sites	Survey, Washington	, D.C. 20240		
4 IDENTIFICATION				

DESCRIBE VIEW, DIRECTION, ETC. IF DISTRICT, GIVE BUILDING NAME & STREET

East (left) and north (right) elevations, the Craig House.

INT: 2983-75

PHOTO NO