
# National Register of Historic Places Registration Form



NATIONAL REGISTER

This form is for use in nominating or requesting determinations of eligibility for individual properties or districts. See instructions in *Guidelines* for Completing National Register Forms (National Register Bulletin 16). Complete each item by marking "x" in the appropriate box or by entering the requested information. If an item does not apply to the property being documented, enter "N/A" for "not applicable." For functions, styles, materials, and areas of significance, enter only the categories and subcategories listed in the instructions. For additional space use continuation sheets (Form 10-900a). Type all entries.

1. Name of Property Monarch	Milling	Company		
historic name				
other names/site number MM-MS-	262			
2. Location				
street & number Southeast co	rner of	South Maysville	and East	pot for publication na
city, town Mount Sterling				vicinity na
state Kentucky code K		county Montgmery	code 173	zip code 40353
3. Classification				
Ownership of Property	Category of	Property	Number of Reso	urces within Property
X private	X building(	s)	Contributing	Noncontributing
public-local	district	-,	3	buildings
public-State	site			sites
public-Federal	structure		<del></del>	structures
public 1 oddrai	object			objects
			3	0 Total
Name of related multiple property listing	<b>.</b> .			
Name of related multiple property listing Mt. Sterling, Ky. MRA	<b>3</b> .			ibuting resources previously onal Register0
3, 1, 1, 1, 1, 1, 1, 1, 1, 1, 1, 1, 1, 1,			iistea in the Nati	onal Register
4. State/Federal Agency Certification	tion			
X nomination request for determ National Register of Historic Places In my opinion, the property meets  Signature of certifying official State Historic Preservation Control State or Federal agency and bureau  In my opinion, the property meets  Signature of commenting or other official	does not be a do	e procedural and profession t meet the Nettonal Registe	al requirements s r criteria. See	et forth in 36 CFR Part 60.
State or Federal agency and bureau				
5. National Park Service Certification	tion		Entered	
I, hereby, certify that this property is:		<b>,</b>	National	Registar
entered in the National Register.  See continuation sheet.  determined eligible for the National Register.  See continuation sheet.  determined not eligible for the National Register.		Alous J. Ty	lu	
removed from the National Register. other, (explain:)				Date of Assign
		8ignature of the K	BADAL	Date of Action

6. Function or Use	
Historic Functions (enter categories from instructions)	Current Functions (enter categories from instructions)
INDUSTRY/ Manufacturing Facility	Industry/ Manufacturing Facility
7. Description	
Architectural Classification (enter categories from instructions)	Materials (enter categories from instructions)
	foundation <u>Stone</u>
Late 19th and 20th Century Revivals/	walls Brick
	roof <u>Asphalt</u>
	other

Describe present and historic physical appearance.

8. Statement of Significance		
Certifying official has considered the significance of this prope	erty in relation to other properties:  ] statewide	
Applicable National Register Criteria XA B C	□D	
Criteria Considerations (Exceptions)	□D □E □F □G	
Areas of Significance (enter categories from instructions)  Industry	Period of Significance 1880-1940	Significant Dates c. 1880, 1916, 1914-1929
	Cultural Affiliation	
Significant Person	Architect/Builder N / A	

State significance of property, and justify criteria, criteria considerations, and areas and periods of significance noted above.

Beers, D.G. and J. Lanagan. Map of Mo Philadelphia: Beers and Lanagan,	ontgomery County, Kentucky. 1879.
Boyd, Carl B. and Hazel M. Boyd. A H. Mt. Sterling: privately printed,	istory of Mt. Sterling, Ky
Deed Books Montgomery County Courthous	se.
Sanborn Insurance Maps for Mt. Sterlin	ng, Kentucky.
	See continuation sheet
Previous documentation on file (NPS):  preliminary determination of individual listing (36 CFR 67) has been requested  previously listed in the National Register  previously determined eligible by the National Register  designated a National Historic Landmark	Primary location of additional data:  X State historic preservation office Other State agency Federal agency Local government
recorded by Historic American Buildings	University
Survey # recorded by Historic American Engineering	Other Specify repository:
Record #	Kentucky Heritage Council
10. Geographical Data	
Acreage of property <u>.45 acre</u>	
UTM References  A	B
	X See continuation sheet
Verbal Boundary Description	
	X See continuation sheet
Boundary Justification	
	lander en
	X See continuation sheet
11. Form Prepared By	
name/title Helen Powell	data 12/1/00
organization H. Powell & Co., Inc. street & number 2230 Idle Hour Center	date _12/1/90 telephone _(606)
city or town Lexington	state Kentucky zip code 40502

9. Major Bibliographical References

## National Register of Historic Places Continuation Sheet

				Mona	arch	Millit	ng C	ompany
Section number .	7	Page	1	Mt.	Ste	cling,	Ку.	MRA

Monarch Milling Company is an industrial complex in Mt. Sterling consisting of the Hay and Feed Building, flour mill, and grain elevator/ storage building. Originally the site consisted of the flour mill which was built circa 1880-1886. Over time, changes have occurred including the addition of the grain elevator/storage building in 1916 and the hay and feed building between 1914 and 1929.

Hay and Feed Building: MM-MS-262 (circa 1914-1929)

The hay and feed building also serves as the office for the mill. It is a two-story, brick building with four bays facing South Maysville Street and seven bays facing East Locust Street. The second floors of both facades are divided into bays by brick pilasters and contain a single rectangular window and wood cornice. On the corner is a single angled bay contained in an arched doorway with spaces for sidelights and transom around the single door.

On the first floor facing South Maysville Street, one bay contains single window capped with a flat hood molding and brackets, two double windows capped with the same hood molding and one doorway containing double-leaf doors, with a transom, and the hood molding. The first floor facing East Locust Street has one single and one doubled window with the same treatment as found on South Maysville, two vehicular entrances, and three unornamented utilitarian windows.

Most of the changes to the building have occurred around the window and doorway. Part of the transom has been filled in on the entry at the corner of South Maysville and Locust and the 2/2 glazing in the doubled windows on the S. Maysville side have been replaced with multiple panes.

Although the shed roof of what was an open breezeway joining the hay and feed building to the flour mill has been in place since 1929, the brick walls enclosing it have been added since 1940. The modern building to the south of the hay and feed building is not associated with the mill and was built after 1929.

Flour Mill: MM-MS-262 A (circa 1880-1886)

The flour mill was the first building built by the milling company on the site. It is a three-story, brick, flat-roofed building. Prior to 1940 the brick walls on the south and west sides were stuccoed with unpainted cement. The main block of the building has three bays separated by brick pilasters. Windows are 6/6 and are segmentally arched.

The entrance to the flour mill contains a double leaf door with a segmentally arched transom. Attached to the flour mill on the south side is a one-story, two-bay building with a flat roof which was labeled "office" on the 1886 Sanborn map. This part of

## National Register of Historic Places Continuation Sheet

Section	number	7	Page	2
<b>Je</b> Cilon	HUIHDAL		rage	

Monarch Milling Company Mt. Sterling, Ky. MRA

the building became the engine room in 1908 after a new office was added to the Locust Street frontage. East of the original office is a three-bay, one-story brick building which is also shown on the 1886 Sanborn map and houses the 60 horsepower coal-fired engine which ran the mill. A wood platform which is no longer standing connected the flour mill with the office.

The first floor on the East Locust Street frontage has a projection on the east side which covers two bays of the main block of the building and has 2/2 windows capped by stone lintels. It was added between 1895 and 1901 and is labeled as the office on the 1901 Sanborn map. The former office on the south side of the building became an oil room and storage.

Grain Elevator and Warehouse: MM-MS-262 B (circa 1886-1890) South of the flour mill building is a metal clad building composed of a shed-roofed three story section and two-story gable-roofed section. The three-story section is labeled as grain elevator and the two story section as warehouse on the 1890 sanborn map.

#### Setting Evolution

In 1895, a metal covering was added to the north wall of the elevator and in 1914 the metal covering is shown on all of the walls of the elevator/ warehouse building.

South of this building and unconnected to was a frame flour, salt, and sugar warehouse which owned by the Trimble Brothers Wholesale Grocery. The Trimble Brothers warehouse was removed by 1914.

In 1886, the property between the flour mill and the corner of Maysville and Locust was occupied by one-story frame buildings housing a cobbler, blacksmith, and wood shop. These buildings remained on the corner until 1908 when the McDonald Brothers Coal and Feed Company built a frame complex on the corner. The coal and feed company was gone by 1914.

# National Register of Historic Places Continuation Sheet

	Q	1	Monarch M	illing Company
Section number		Page		ing, Ky. MRA

The Monarch Milling Company located in Mt. Sterling Kentucky is significant under criterion A as the only extant example of the processing industries established in Mt. Sterling in the late nineteenth century. It is an example of the historic context Industry and Transportation in Mt. Sterling, 1870-1940. Processing industries rose in importance for Mt. Sterling after the town became the railhead of the Elizabethtown, Lexington, and Big Sandy Railroad in 1872. The complex is composed of three buildings and demonstrates how the industrial facility grew over a fifty year period while remaining a vital local business. The flour mill first appears on the Sanborn Insurance Maps in 1886 and the hay and feed building was in place by 1929.

The site is an example of the mill property type in the historical context Industry and Transportation in Mt. Sterling 1780-1940. It meets the property type's registration requirements because it possesses integrity of location through its relationship to the railroad. For integrity of design, the porch additions and changes to windows have not obscured the forms of the buildings and their relationship to one another. The change in exterior fabric through the addition of pressed metal, is an historic alteration and was made on many mills during the period.

In the 1880's the Mt. Sterling Roller Mills was established by Badger, Henry, and Co. on East Locust Street north of the railroad. By 1892, the firm's name was changed to Monarch Milling Company and the owner was C.H. Petry. The products made in the mill included Monarch, Crown, and Anchor flours. In 1906, the mill claimed to have the largest gasoline engines in the state running the grinding. In 1916, the mill began to use trucks for deliveries.

## National Register of Historic Places Continuation Sheet

Section	number	10	Page	1

Monarch Milling Company
Mt. Sterling, Ky. MRA

Acreage of Property: .45 acre

#### UTM References

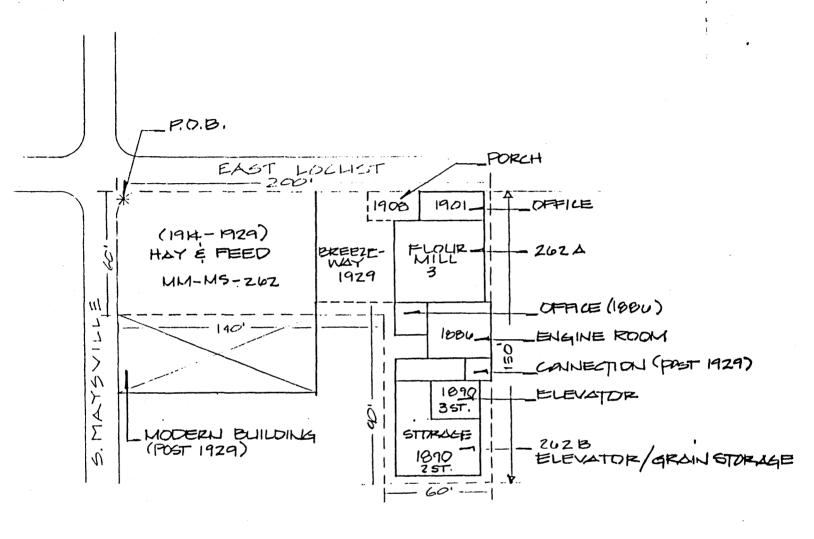
Zone	<u>Easting</u>	Northing		
16	241920	4215800		

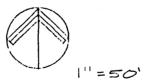
#### Verbal Boundary

Starting at the southeast corner of the intersection of East locust and South Maysville, then 200 feet east along the south right of way of East Locust to a point; then south 150 feet to a point; then west 60 feet to a point; then north 90 feet to a point; then west 140 feet to a point in the east right of way of South Maysville; then north 60 feet along the east right of way of South Maysville to the point of beginning.

#### Boundary Justification

The boundary contains all of the historic elements which are associated with the mill site. The boundary excludes the parking lots and vacant lots to the west, north, and east. It excludes the modern building not associated with the mill to the south and the vacant lots east of the modern building. The boundary contains three contributing buildings.





MONARCH MILL

Mount Sterling, Kentucky, MRA

Montgomery Co.

# **National Register of Historic Places Continuation Sheet**

Monarch Milling Company
Mt. Sterling, Kentucky, MRA

Section number PHOTOS Page \_\_\_\_1\_\_

#### For All Photos:

Property Location:

Southeast corner of South Maysville and East Locust

Mount Sterling, Montgomery County, Kentucky

Photographer:

Helen Powell

Negative Location:

Kentucky Heritage Council

Frankfort, Kentucky

Date Taken:

1990

#### Photo No.

North and west facades of Hay and Feed Portion, view to southeast

Three-story portion is ca. 1880 flour mill; in front is 1901 office; view to southeast

From left to right: 1890 storage building; 1890 elevator; 1886 engine room; three-story flour mill; view to northwest