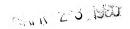


300 block of Main Streef (3, 4, 5, 6, 7, 8, and 9), view from the northwest Columbus Central Commercial Historic District Columbus, Mississippi Kenneth P'Pool, Mississippi Department of

June, 1979

Photo 1 of 65

DEC 04 1979



Archives and History



Columbres Central Commercial Hut, Dist

Masonic Temple (9) and Aetna Financial
Services (8), view from the northeast
Columbus Central Commercial Historic District
Columbus, Mississippi
Kenneth P'Pool, Mississippi Department of
Archives and History 3 1980
June, 1979
Photo 2 of 65

Loundes CO.



400 block of Main Street, Fashion Clothing and WACR Radio (10), White Auto Store (11), Frates Knit and Stitch Shop (12), Caldwell Carpet (13), Vacant (14), Personal Finance Co. and Christian Bookstore (15), The Furniture Center (16), view from the northwest Columbus Central Commercial Historic District Columbus, Mississippi Kenneth P'Pool, Mississippi Department of Archives and History June, 1979 Photo 3 of 65 Loundes Co.



400 block of Main Street, Personal Finance Co. and Christian Bookstore (15), The Furniture Center (16), Army-Navy Department Store (17), Andrews Shoes (18), The Globe Credit Store (19), and Fashion Accent (161), viewed from the northwest Columbus Central Commercial Historic District Columbus, Mississippi Kenneth P'Pool, Mississippi Department of Archives and History DEC 04 1979



. Columbus Central Commerca Hist. Dist

500 - 600 block of Main Street (178, 20, 21, 22, and 23), view from the northwest Columbus Central Commercial Historic District Columbus, Mississippi Kenneth P'Pool, Mississippi Department of Archives and History June, 1979 Photo 5 of 65

DEC 04 1979

APR 2 3 1980



Golumbus District Gentral Commercial Historic

U.S. Post Office (22), view from the northwest Columbus Central Commercial Historic District Columbus, Mississippi Kenneth P'Pool, Mississippi Department of Archives and History APR 2 3 1980

Photo 6 of 65 DEC 04 1979

Foundes Co.

June, 1979



First Methodist Church (23), 602 Main Street, view from the northeast Columbus Central Commercial Historic District Columbus, Mississippi Kenneth P'Pool, Mississippi Department of Archives and History
June, 1979
Photo 7 of 65



Go:lumbus Commercial 1st Columbus National Bank (25), and Merchants and Farmers Bank (24), viewed from the northeast Columbus Central Commercial Historic District Columbus, Mississippi Kenneth P'Pool, Mississippi Department of Archives and History June, 1979 ADR 2 3 1980 DEC 04 1979 Photo 8 of 65



Old Elks Lodge (29), 309 Main Street, view from the southwest Columbus Central Commercial Historic District Columbus, Mississippi Kenneth P'Pool, Mississippi Department of Archives and History June, 1979

Photo 9 of 65



400 block of Main Street, Shanks Photo Service and CIT Loans (35), Main Street Hardware (36), 1st Industrial Loans (37), Atwell's, Inc. Shoes, Hosiery & Bags (38), Vacant (39), Alford Walgreen Drug Co. (40), McGahey Building (41), viewed from the southwest Columbus Central Commercial Historic District Columbus, Mississippi Kenneth P'Pool, Mississippi Department of Archives and History DEC 04 1979 June, 1979 Photo 10 of 65



Columbus District Gentral

Historic

McGahey Building (41), 427 Main Street, view from the southeast Columbus Central Commercial Historic District Columbus, Mississippi Kenneth P'Pool, Mississippi Department of Archives and History June, 1979
Photo 11 of 65

DEC 04 1979

APR 2 3 1980



Columbus District

Odd Fellows Union Lodge Building (45) and City Water Tank (223) in background, view from the south Columbus Central Commercial Historic District Columbus, Mississippi Kenneth P'Pool, Mississippi Department of Archives and History APR 23 1980

June, 1979 Photo 12 of 65



Golumbus Gent District Gentra Commercial Historic Annals c-, City Hall (46), 525 Main Street, viewed from the southwest
Columbus Central Commercial Historic District
Columbus, Mississippi
Kenneth P'Pool, Mississippi Department of
Archives and History
June, 1979
Photo 13 of 65



Something Special Dress Shop (50), 625 Main Street, view from the southeast Columbus Central Commercial Historic District Columbus, Mississippi Kenneth P'Pool, Mississippi Department of Archives and History June, 1979

Photo 14 of 65

APR 2 3 1980



Commercial

Columbus Centr District 302 2nd Avenue North (58), view from the northeast Columbus Central Commercial Historic District Columbus, Mississippi Kenneth P'Pool, Mississippi Department of Archives and History June, 1979 DEC 04 1979 Photo 15 of 65

APR 2 3 1980

Foundes Co Historic




City Auditorium (59), 400 2nd Avenue North, view from the northeast Columbus Central Commercial Historic District Columbus, Mississippi Kenneth P'Pool, Mississippi Department of Archives and History June, 1979 Photo 16 of 65

DEC 04 1979

APR 2 3 1980



Columbus Central District "Lawyer's Row," 500 block of 2nd Avenue North, (159, 61, 62, 63, 64, 65, and 66), view from the northwest Columbus Central Commercial Historic District Columbus, Mississippi Kenneth P'Pool, Mississippi Department of Archives and History APR 2 3 1980 September, 1979 Photo 17 of 65 Commercial DEC 04 1979 Historic



Columbus Gentral
District Beauty Shop (61), view from the north Columbus Central Commercial Historic District Columbus, Mississippi Kenneth P'Pool, Mississippi Department of Archives and History June, 1979

Photo 18 of 65

Commercial

Historic

APR 2 3 1980



Columbus Central Commercial Historia District


Lowndes County Courthouse (78) with Court Square Towers (80) in the background, view from the southwest Columbus Central Commercial Historic District Columbus, Mississippi Kenneth P'Pool, Mississippi Department of Archives and History July, 1979 Photo 19 of 65 DEC 04 1979 ADD 2 3 1980



Columbus Central Commercial History Quet 612 2nd Avenue North (68), view from the north Columbus Central Commercial Historic District Columbus, Mississippi Journales Co., Kenneth P'Pool, Mississippi Department of Archives and History June, 1979 Photo 20 of 65

DEC 04 1979

APR 2 3 1980



Columbus Central Commenced List District
624 2nd Avenue North (69), view from the north Columbus Central Commercial Historic District Columbus, Mississippi Lownels Co. Kenneth P'Pool, Mississippi Department of Archives and History June, 1979 Photo 21 of 65

> DEC 04 1979 APR 2 3 1980



Columbus Central Commercial Hit. District

WMBC/WJWF Radio and Muzak Company (70) and 704 2nd Avenue North (71), view from the Loundes Co. northwest Columbus Central Commercial Historic District Columbus, Mississippi Kenneth P'Pool, Mississippi Department of Archives and History APR 2 3 1980 June, 1979 Photo 22 of 65 DEC 04 1979



(slimbus Central Commercial Hist Sist. 804 2nd Avenue North (73), view from the northwest Columbus Central Commercial Historic District Columbus, Mississippi Kenneth P'Pool, Mississippi Department of Archives and History June, 1979 Photo 23 of 65 APR 2 3 1980 DEC 04 1979



Columbus Central Commercial Hist List Steighner and Colom Law Offices (86), view from the northeast Columbus Central Commercial Historic District Columbus, Mississippi Lowardes (1) Kenneth P'Pool, Mississippi Department of Archives and History June, 1979 Photo 24 of 65

APR 2 3 1980



Columbus Central Conneccial Hist, Dist Cooperative Extension Service (88), view from the northwest Columbus Central Commercial Historic District Columbus, Mississippi Lounds Con Kenneth P'Pool, Mississippi Department of Archives and History June, 1979 DEC 04 1979 Photo 25 of 65

ADR 2 3 1980



Columbus Central Commercial First District Franklin Academy Elementary School (92), view from the southwest Columbus Central Commercial Historic District Columbus, Mississippi Lownder Co. Kenneth P'Pool, Mississippi Department of Archives and History June, 1979 Photo 26 of 65

APR 2 3 1980



Columbus Central Commercial Hist. District Magnolia Bowl, Franklin Academy Elementary School (92), view from the northwest Columbus Central Commercial Historic District Columbus, Mississippi Loundes Ca. Kenneth P'Pool, Mississippi Department of Archives and History July, 1979 Photo 27 of 65 DEC 04 1979

APR 23 1980



806 3rd Avenue North (89), view from the north Columbus Central Commercial Historic District Columbus, Mississippi Lowndes Co Kenneth P'Pool, Mississippi Department of Archives and History June, 1979
Photo 28 of 65

DEC 04 1979

APR 2 3 1980



Historic

Sims & Sims Law Offices (93), view from the southwest
Columbus Central Commercial Historic District
Columbus, Mississippi Lowwes
Kenneth P'Pool, Mississippi Department of
Archives and History
June, 1979
Photo 29 of 65

APR 2 3 1980

DEC 04 1979



Commercial

Historic

823 3rd Avenue North (94), view from southwest Columbus Central Commercial Historic District Columbus, Mississippi Lowndes co. Kenneth P'Pool, Mississippi Department of Archives and History June, 1979 Photo 30 of 65 DEC 04 1979 APR 2 3 1980



Chamber of Commerce and Industrial Council (209), view from the west showing district boundary and division of commercial and resi-Lowndes Co. dential areas Columbus Central Commercial Historic District Columbus, Mississippi Kenneth P'Pool, Mississippi Department of Archives and History DEC 04 1979 July, 1979 Photo 31 of 65 APR 2 3 1980



300 block of 2nd Avenue South (95, 96, 97, 98, and 99), view from the southeast Columbus Central Commercial Historic District Columbus, Mississippi Lowndes Co. Kenneth P'Pool, Mississippi Department of Archives and History July, 1979
Photo 32 of 65

APR 2 3 1980



^C 400 Block of 2nd Avenue South, (100, 101, 102, D = 103, and 168), view from the southeast b Columbus Central Commercial Historic D: Columbus, Mississippi Lowndes Columbus Central Commercial Historic District Columbus, Mississippi Lowndes Co. C Kenneth P'Pool, Mississippi Department of Archives and History HSeptember, 1979 Photo 33 of 65 DEC 04 1979

APR 2 3 1980

Commercial Hist.



518 2nd Avenue South (110) and 516 2nd Avenue South (109), view from the northeast Columbus Central Commercial Historic District Columbus, Mississippi Lowndes Caroline Kenneth P'Pool, Mississippi Department of Archives and History September, 1979 Photo 34 of 65

APR 2 3 1980 DEC 0 4 1979



Golumbus 600 Block of 2nd Avenue South, (112, 113, 114, lumbus Gentral District 115, 116, and 117), view from the northeast Columbus Central Commercial Historic District Columbus, Mississippi Loundes Co. Kenneth P'Pool, Mississippi Department of Archives and History September, 1979 Photo 35 of 65 DEC 04 1979 Gommercial APR 2 3 1980

Historic



J. Rigg Vaughn Pianos and Organs (106) and Goodyear Tire Center (107), view from the southwest
Columbus Central Commercial Historic District Columbus, Mississippi Loundes Co., Kenneth P'Pool, Mississippi Department of Archives and History
July, 1979
Photo 36 of 65



Golumbus Gentral District

Historic

Intersection of 3rd Avenue South and 6th Street South, 523 3rd Avenue South (120), 519 3rd Avenue South (119), and 216 6th Street South (196), view from the southeast Columbus Central Commercial Historic District Columbus, Mississippi Lowoldes Co. Kenneth P'Pool, Mississippi Department of Archives and History July, 1979 Photo 37 of 65 APR 2 3 1980 Commercial DEC 04 1979



Brookshire's Dairy Plant Office (121) and 600 Block of 3rd Avenue South, view from the east showing district boundary and division of commercial and residential areas Columbus Central Commercial Historic District Columbus, Mississippi Lowndes Co, Kenneth P'Pool, Mississippi Department of Archives and History
July, 1979

Photo 38 of 65

DEC 04 1979



Cox Building (122) and 400 Block of 4th Avenue South, view from the west showing district boundary and division of commercial and residential areas Columbus Central Commercial Historic District Columbus, Mississippi Lowndes Co. Kenneth P'Pool, Mississippi Department of Archives and History May, 1979
Photo 39 of 65 APR 2 3 1980DEC 04 1979



July, 1979

Fred's Discount Store (176), First Penticostal Church of God (177), and Big Star Grocery (192), view from the southeast showing district boundary along 4th Avenue South Columbus Central Commercial Historic District Columbus, Mississippi Low Ndes Co, Kenneth P'Pool, Mississippi Department of Archives and History

Photo 40 of 65 APR 2 3 1950 04 1979



Ward and Kendrick Goodyear Store (125), view from the northeast Columbus Central Commercial Historic District Lowndes Co, Columbus, Mississippi Kenneth P'Pool, Mississippi Department of Archives and History July, 1979 Photo 41 of 65 DEC 04 1979 APR 2 3 1980



Golumbus "Catfish Alley," 100 Block of 4th Street District South, (9, 131, 132, 10, 134, and 135), view Lowndes Co. from the south Columbus Central Commercial Historic District Gentral Commercial Columbus, Mississippi Kenneth P'Pool, Mississippi Department of Archives and History July, 1979 Photo 42 of 65 APR 2 3 1980 DEC 0 4 1979

Historic



110 4th Street South (131), view from the east
Columbus Central Commercial Historic District
Columbus, Mississippi Lowndes Co.
Kenneth P'Pool, Mississippi Department of
Archives and History
July, 1979
Photo 43 of 65

APR 2 3 1980
DEC 04 1979



100 Block of 5th Street North, (41, 136, 137, 138, 139, 140, 141, 142, 143, 144, 145, and 146), view from the northeast Columbus Central Commercial Historic District Columbus, Mississippi Lowndes Co. Kenneth P'Pool, Mississippi Department of Archives and History September, 1979
Photo 44 of 65 3 1980 DEC 04 1979



200 Block of 5th Street North, (148, 149, 150, and 151), view from the southeast Columbus Central Commercial Historic District Columbus, Mississippi Jounday Cor.
Kenneth P'Pool, Mississippi Department of Archives and History
July, 1979
Photo 45 of 65



Intersection of Main Street and 5th Street
North, (42, 43, 152, 153, 154, 155, 156, 157,
158, and 159), view from the southwest
Columbus Central Commercial Historic District
Columbus, Mississippi
Kenneth P'Pool, Mississippi Department of
Archives and History
September, 1979
Photo 46 of 65

APR 2 3 1980

DEC 04 1979



100 Block of 5th Street South, (161, 162, 163, 164, 165, 166, 167, and 168), view from the southeast Columbus Central Commercial Historic District Columbus, Mississippi Loundes Co. Kenneth P'Pool, Mississippi Department of Archives and History July, 1979 Photo 47 of 65 DEC 04 1979



112 5th Street South (162), 114 5th Street
South (163), 116 5th Street South (164), 118
5th Street South (165), view from the east
Columbus Central Commercial Historic District
Columbus, Mississippi Founder Corr
Kenneth P'Pool, Mississippi Department of
Archives and History
September, 1979
Photo 48 of 65
APR 2 3 1980
DEC 04 1979



Golumbus District Central Commercial Historic

200 Block of 5th Street South, (169, 170, 171, 172, 173, 174, and 175), view from the northeast Columbus Central Commercial Historic District Columbus, Mississippi Founder Co. Kenneth P'Pool, Mississippi Department of Archives and History July, 1979


APR 2 3 1980

Photo 49 of 65

DEC 04 1979



100 Block of 5th Street South, (178, 179, 180, 181, 182, 183, 184, 185, 186, and 187), view from the southwest Columbus Central Commercial Historic District Columbus, Mississippi Kenneth P'Pool, Mississippi Department of Archives and History July, 1979
Photo 50 of 65



Merchants and Farmers Bank (181), view from Columbus the west District Columbus Central Commercial Historic District Founder co. Columbus, Mississippi Kenneth P'Pool, Mississippi Department of Gentral Archives and History July, 1979 Photo 51 of 65 DEC 04 1979 APR 2 3 1980 Commercial Historic



Eggers Department Store (188), view from the northwest
Columbus Central Commercial Historic District
Columbus, Mississippi Formales Co.
Kenneth P'Pool, Mississippi Department of
Archives and History
July, 1979
Photo 52 of 65

nec. 04 1979




Commercial Historic

Steve's Cafe and Princess Theater (189), view from the northwest Columbus Central Commercial Historic District Columbus, Mississippi Kenneth P'Pool, Mississippi Department of Founderco.

Archives and History July, 1979

Photo 53 of 65

DFC 04 1979



Columbus Co District Laws Drugs (190), view from the west Columbus Central Commercial Historic District Columbus, Mississippi Kenneth P'Pool, Mississippi Department of Gentral Commercial Archives and History July, 1979 Photo 54 of 65 APR 2 3 1980 **DEC 04 1979** Historic



Columbus Central Commercial Antonio Dist Union 76 Gas Station and Satellite Delivery Service (191), view from the southwest Columbus Central Commercial Historic District Columbus, Mississippi founder co. Kenneth P'Pool, Mississippi Department of Archives and History July, 1979 Photo 55 of 65

APR 2 3 1980

DEC 04 1979



Fire Department Headquarters (193), Fire Department Storage (194), and City Water Tank (223), view from the southeast Columbus Central Commercial Historic District Columbus, Mississippi founder Co. Kenneth P'Pool, Mississippi Department of Archives and History July, 1979

Photo 56 of 65 APR 2 3 1980 DEC 04 1979



Historic

223 6th Street North (195), view from the east Columbus Central Commercial Historic District Columbus, Mississippi Journals Co.
Kenneth P'Pool, Mississippi Department of Archives and History
July, 1979
Photo 57 of 65

APR 2 3 1980 DEC 0 4 1979



Columbus District Commercial Historic

Presbyterian Church (204), 110 7th Street
North, view from the southwest
Columbus Central Commercial Historic District
Columbus, Mississippi
Kenneth P'Pool, Mississippi Department of
Archives and History
June, 1979
Photo 58 of 65

APR 2 3 1980



Columbres Central Commercial Historic Dist,

112 7th Street North (205), view from the west Columbus Central Commercial Historic District Columbus, Mississippi Zownses Ca. Kenneth P'Pool, Mississippi Department of Archives and History July, 1979 Photo 59 of 65



Columbus Central Commercial Historic Widest First Baptist Church (206), 202 7th Street
North, view from the southwest
Columbus Central Commercial Historic District
Columbus, Mississippi Lounder Cor

Kenneth P'Pool, Mississippi Department of Archives and History July, 1979
Photo 60 of 65

DEC 04 1979

APR 23 1980



Columbus Central Commercial Hittoric pitat

Blewett-Harrison-Lee House (208), 316 7th Street North, view from the southwest Columbus Central Commercial Historic District Columbus, Mississippi Joundes Co. Kenneth P'Pool, Mississippi Department of Archives and History July, 1979 APR 2 3 1980 Photo 61 of 65

APR 2 3 1980 DEC 04 1979



Columbus Central Commercial Hurt. District 300 - 400 block of 7th Street North. (199.

200, 201, and 203), view from the northeast Columbus Central Commercial Historic District Columbus, Mississippi Lounder co. Kenneth P'Pool, Mississippi Department of Archives and History September, 1979 Photo 62 of 65 DEC 04 1979

APR 2 3 1980



O olumbers Central Commercial Historic District 206 8th Street North (212), view from the southwest Columbus Central Commercial Historic District Columbus, Mississippi Foundle Co. Kenneth P'Pool, Mississippi Department of Archives and History July, 1979 Photo 63 of 65 DEC 04 1979 APR 2 3 1980



Intersection of Military Road and 4th Avenue
North, 326 Military Road (216) and 327 Military
Road (217), view from the northeast
Columbus Central Commercial Historic District
Columbus, Mississippi
Kenneth P'Pool, Mississippi Department of
Archives and History
July, 1979
Photo 64 of 65

Loundes W.

DEC 04 1979



Columbus Contrat Commercial Hist, Dutte Bridal Room and Guy's Formal Wear (219), view from the southeast Columbus Central Commercial Historic District Columbus, Mississippi Kenneth P'Pool, Mississippi Department of Archives and History APR 2 3 1980 July, 1979 Photo 65 of 65 --- 04 1979

Founder Ca.

..... Hational negister of Historic Places.



LIBERTY HALL - Circa 183, owned by descendents of the original builder, William Ethelbert Ervin. The house contains rare portraits by Peale, Sully, and Healy and unique builtin wood panels with painted French landscapes. Home of Mr. and Mrs. W. S. "Monk" Fowler. Rt. 4, Armstrong Road.