PH0058068

UNITED STATES DEPARTMENT OF THE IN NATIONAL PARK SERVICE

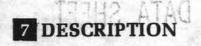
NATIONAL REGISTER OF HISTORIC PLACES **INVENTORY -- NOMINATION FORM**

FOR NPS USE ONLY

RECEIVED APR 1 1975

DATE ENTERED

IYPE		O COMPLETE NATION COMPLETE APPLICAE	NAL REGISTER FORMS BLE SECTIONS	
NAME		- V - 100 - 100		1000
HISTORIC Mount A	uburn Cemete	nv.		
Hoult A	uburn cemere	iry		
AND/OR COMMON				
Same	afficial a			
LOCATION				
STREET & NUMBER		The State of		
580	Mount Aubur	rn Street	NOT FOR PUBLICATION	
CITY, TOWN	bridge		CONGRESSIONAL DISTR	Total Control of the
STATE	DI Idge	VICINITY OF CODE	Eighth Mas	CODE
	sachusetts	25	Middlesex	017
CLASSIFICATION				A grant day
17	NERSHIP	STATUS		ENT USE
X_DISTRICTPUBLIC		X_OCCUPIED	AGRICULTURE	MUSEUM
BUILDING(S) X_PRIVAT	TE	_UNOCCUPIED	COMMERCIAL	X_PARK
	LIC ACQUISITION	WORK IN PROGRESS ACCESSIBLE	EDUCATIONAL ENTERTAINMENT	PRIVATE RESIDE
_OBJECT _IN PRO		X_YES: RESTRICTED	GOVERNMENT	SCIENTIFIC
The state of the s	CONSIDERED	YES: UNRESTRICTED	_INDUSTRIAL	_TRANSPORTATIO
	3.55.50.00 E.000.000 Sept 50	_NO	MILITARY	X_OTHER: Ceme
OWNER OF FROM			A 2	
STREET & NUMBER		etery of Mount	Audurn	
NAME Proprietors STREET & NUMBER 580 Mount Au	of the Ceme	1,5 7=	STATE	
NAME Proprietors STREET & NUMBER 580 Mount Average City. Town Cambridge	uburn Street	VICINITY OF	STATE	chusetts
NAME Proprietors STREET & NUMBER 580 Mount Au CITY. TOWN Cambridge LOCATION OF LI COURTHOUSE. REGISTRY OF DEEDS, ETC. Mic	uburn Street EGAL DESCR	VICINITY OF RIPTION hty Registry of	STATE Massac	Chusetts
NAME Proprietors STREET & NUMBER 580 Mount Au CITY. TOWN Cambridge LOCATION OF LI COURTHOUSE. REGISTRY OF DEEDS, ETC. Mic	uburn Street EGAL DESCR	VICINITY OF RIPTION	STATE Massac	chusetts
NAME Proprietors STREET & NUMBER 580 Mount Au CITY. TOWN Cambridge LOCATION OF LI COURTHOUSE. REGISTRY OF DEEDS, ETC. Mic STREET & NUMBER CAI CITY. TOWN	uburn Street EGAL DESCR	VICINITY OF RIPTION hty Registry of	STATE Massace Deeds	chusetts
NAME Proprietors STREET & NUMBER 580 Mount Au CITY. TOWN Cambridge LOCATION OF LI COURTHOUSE. REGISTRY OF DEEDS, ETC. Mic STREET & NUMBER CAI CITY. TOWN	uburn Street EGAL DESCR ddlesex Cour mbridge at T	VICINITY OF RIPTION Onty Registry of Third Street	STATE Massace Deeds	
NAME Proprietors STREET & NUMBER 580 Mount And CITY. TOWN Cambridge LOCATION OF LI COURTHOUSE. REGISTRY OF DEEDS, ETC. Michal STREET & NUMBER CAT CITY. TOWN CAT REPRESENTATIO	uburn Street EGAL DESCR ddlesex Cour mbridge at T mbridge ON IN EXIST	VICINITY OF RIPTION Onty Registry of Third Street	STATE Massace STATE Massace	
NAME Proprietors STREET & NUMBER 580 Mount And CITY. TOWN Cambridge LOCATION OF LICOURTHOUSE. REGISTRY OF DEEDS, ETC. Michael STREET & NUMBER CAN CITY. TOWN CAN	uburn Street EGAL DESCR ddlesex Cour mbridge at T mbridge ON IN EXIST	VICINITY OF RIPTION Onty Registry of Third Street ING SURVEYS Onto It is a series of the survey o	STATE Massace STATE Massace	chusetts
NAME Proprietors STREET & NUMBER 580 Mount And CITY. TOWN Cambridge LOCATION OF LICOURTHOUSE. REGISTRY OF DEEDS, ETC. Michael STREET & NUMBER CATTORN CATTORN CATTORN CATTORN CATTORN SURVEY OF DEEDS CATTORN CATTORN CATTORN CATTORN CATTORN CATTORN SURVEY OF DATE 1971 DEPOSITORY FOR	uburn Street EGAL DESCR ddlesex Cour mbridge at T mbridge ON IN EXIST f Architectu	VICINITY OF RIPTION Onty Registry of Third Street ING SURVEYS Onto It is a series of the survey o	STATE Massace STATE Massace Cambridge _statecounty X_local	chusetts



CONDITION

XEXCELLENT __DETERIORATED
__GOOD __RUINS
__FAIR __UNEXPOSED

CHECK ONE

XUNALTERED __ALTERED

CHECK ONE

XORIGINAL SITE

__MOVED DATE_____

DESCRIBE THE PRESENT AND ORIGINAL (IF KNOWN) PHYSICAL APPEARANCE

Mount Auburn is a privately-owned cemetery of 170 acres located near the Charles River on the Cambridge-Watertown line. Only 15 acres are within the Cambridge city limits. It forms the major portion of a group of contiguous cemeteries, with the Cambridge City Cemetery to the south and the Roman Catholic Cemetery to the west. Most of the grounds are surrounded by a cast iron fence of which the portion along Mt. Auburn Street dates from 1844. The main entrance is on Mt. Auburn Street, Cambridge.

The site is part of a glacial moraine that includes several ponds and knolls, as well as a 136-foot hill known as "Mount Auburn," which has a panoramic view of Boston. The initial section of Mount Auburn Cemetery consisted of 72 acres that were part of Stone's Woods, a 17th century farmstead. This rural site was purchased for a garden cemetery project by the Massachusetts Horticultural Society and laid out by Alexander Wadsworth in 1831-32. Wadsworth's plan was for curvilinear roads and intersecting footpaths along a broad axis extending from the Mount Auburn Street gate to "Mount Auburn" itself. The burial lots were scattered along the access routes. The asymmetrical pattern formed by the plan was an abrupt departure from the narrow, rigid rows of burial plots characteristic of central city churchyards of the period. Although modelled in concept on the landscaped grounds of Pere La Chaise, a Parisian cemetery-park, Mount Auburn was laid out according to English landscape design principles, with the circulation system adapted to the natural topography and scenic potential of the site.

The road pattern of Mount Auburn's first plan remains virtually intact. Its winding roads and paths were repeated in subsequent additions to the cemetery until the 1870's, when the "landscaped lawn" concept was introduced in the outlying sections of the ground. Under this plan the paths were omitted and enclosure of lots prohibited, forming a broad sweep of cut grass relieved by tree and shrub planting.

The original Mount Auburn site was heavily wooded and one of the area's chief attractions was its wild, picturesque landscape and rural appearance. The heavy growth of trees was thinned out beginning in 1835 and by the Civil War, demands for more burial space and less expensive maintenance led to the cropping of hills, swamp drainage, land fill, and extensive tree removal and replanting projects. The natural topography of the site was gradually altered throughout the 19th century and exotic trees and plants were introduced, creating a man-made landscaped garden. Over 200 species of deciduous trees, and 65 of evergreens, now exist in the cemetery, which is an important bird sanctuary. Dell, Central and Mountain Avenues best retain the character of the original setting.

The grave markers of the cemetery's early years were scattered in wooded sites, but over time the area grounds have filled up and now contain monuments for over 70,000 interments. The early monuments were fashioned of white marble. Brownstone was introduced in the mid-Victorian period, and

Form No. 10-300a (Rev. 10-74)

UNITED STATES DEPARTMENT OF THE INTERIOR NATIONAL PARK SERVICE

NATIONAL REGISTER OF HISTORIC PLACES INVENTORY -- NOMINATION FORM

FOR NPS USE ONLY

RECEIVED APR 1 1975

DATE ENTERED APR 2 1 1975

CONTINUATION SHEET

ITEM NUMBER

PAGE 1

7. DESCRIPTION

granite and other durable stone predominated in the latter part of the 19th century. In style the tombs, obelisks, sarcophagi, and headstones reflect architectural and decorative motifs characteristic of periods ranging from the Roman and Greek Classical through the Colonial Revival and modern periods. Some of the white marble structures and elaborate cast iron lot enclosures are badly deteriorated from the effects of weather and time, although most markers are in excellent condition.

Buildings within the Mount Auburn grounds remain in substantially original condition. The famous Egyptian Revival gate on Mt. Auburn Street, a free interpretation of the temples at Dendorah and Thebes, was built first in wood and duplicated in granite in 1843. The gateway design was adapted from a model developed by Dr. Jacob Bigelow, a prime mover behind the founding of Mount Auburn.

Two other buildings projected in the original scheme follow the Romantic Picturesque style of architecture envisioned for the cemetery grounds. Bigelow Chapel, a simple granite structure surrounded by a row of octagonal pinnacles, was designed by Bigelow in an early Gothic Revival style. It was first erected in 1843 and rebuilt to the same design in 1858 when the first chapel showed signs of structural weakness.

Also in the Romantic tradition is the 62-foot tower on "Mount Auburn," designed under Bigelow's direction by Gridley J. F. Bryant, a prominent Boston architect. Built of large granite blocks and decorated with two battlemented galleries and a series of lancet windows, the circular tower was completed in 1853.

Story Chapel (1897) was designed by Willard T. Sears and built of Potsdam brownstone. The complex has a large square tower, a porte-cochere, and includes the cemetery's administrative offices. The building is of a more academic version of the English Gothic style employed in the Bigelow chapel.

A small rest house built shortly after the turn of this century is located at the South Gate. This building is in a freely adapted medieval style and has elaborate carved bargeboards and half-timber work.

PERIOD

AREAS OF SIGNIFICANCE -- CHECK AND JUSTIFY BELOW

PREHISTORIC	ARCHEOLOGY-PREHISTORIC	COMMUNITY PLANNING	ALANDSCAPE ARCHITECTURE	RELIGION
1400-1499	_ARCHEOLOGY-HISTORIC	CONSERVATION	_LAW	SCIENCE
1500-1599	AGRICULTURE	ECONOMICS	LITERATURE	SCULPTURE
_1600-1699	XARCHITECTURE	EDUCATION	MILITARY	_SOCIAL/HUMANITARI
_1700-1799	ART	ENGINEERING	MUSIC	THEATER

_THEATER X_1800-1899 _EXPLORATION/SETTLEMENT __PHILOSOPHY __COMMERCE TRANSPORTATION X_1900-

_COMMUNICATIONS _INDUSTRY __POLITICS/GOVERNMENT _OTHER (SPECIFY)

_INVENTION

SPECIFIC DATES 1831 BUILDER/ARCHITECT Alexander Wadsworth, Landscape

STATEMENT OF SIGNIFICANCE

Mount Auburn is America's first rural garden cemetery and remains among the best preserved examples of its type. In both design and concept it set the fashion for numerous suburban burial grounds throughout the East and Middle West that were laid out until the latter part of the 19th century. The most famous of these are Mount Auburn's immediate successors, Laurel Hill in Philadelphia (1836), Greenwood in Brooklyn (1838), and Forest Hills in Roxbury (1848).

Mount Auburn exerted an influence on American landscape design that extended well beyond its leadership in establishing a new type of burial ground. was Boston's first suburban park, and although conceived and carried out under private auspices, the cemetery's informal, asymmetrical plan and scenic grounds formed the basis for later, public projects like Central Park in New York City and Franklin Park in Boston. The popularity of Mount Auburn and its imitators influenced Andrew Jackson Downing, Frederick Law Olmsted, and prominent citizens and government officials of many large and crowded 19th century industrial cities.

The founding of the cemetery grew out of the convergence of two currents at work during the early decades of the 19th century, a growing American interest in horticulture and botany, and the development of public-spirited schemes by private citizens in the country's urban centers. The idea for a rural garden cemetery that would function as a public park and incorporate the latest theories in landscape design and horticultural practice was first promoted among influential Bostonians by Dr. Jacob Bigelow, a prominent physician, botanist and author. His plans were first realized with the founding of the Massachusetts Horticultural Society in 1829, the first such group in the country. Among the members of the Society's Garden and Cemetery Committee were Judge John Story, General H. A. S. Dearborn, and important business and political figures like John Lowell, Samuel Appleton, Edward Everett, and Samuel Gardner.

This Committee was organized for the purpose of establishing a model cemetery on the outskirts of Boston. In 1831 the group purchased 72 acres from George W. Brimmer for this purpose, employing Alexander Wadsworth to survey the tract for location of carriage avenues and footpaths. Wadsworth later designed several similar garden cemeteries and suburban developments in the Boston area, employing the informal, natural road configurations developed in the Mount Auburn plan.

9 MAJOR BIBLIOGRAPI	HICAL REFERENCES	\\
Bigelow, Jacob. A Hi Boston and Cambri	story of the Cemeter idge: James Monroe a	
	Commission, Survey of 4: Old Cambridge.	Cambridge: MIT Press,
10 GEOGRAPHICAL DATA ACREAGE OF NOMINATED PROPERTY UTM REFERENCES	V	OK CD NE corner
Stc 1,9 B 2 3 7,6,0 4	DRTHING ZONE 169 23 50 SWD 19	3 2 3 7 7,0 4,6 9,3 4,8,0 EASTING NORTHING 3 2 2 8 6 0 4 6 9 2 3 8 0
VERBAL BOUNDARY DESCRIPTIO	The second of th	
		idge Avenue on the east olic Cemetery on the west.
100		
LIST ALL STATES AND COLU	NTIES FOR PROPERTIES OVERLAPPI	NG STATE OR COUNTY BOUNDARIES
LIGHT ALL STATES AND COOL	WILES TON THOPENTIES OVERLAPPI	ING STATE ON COONTY BOUNDARIES
STATE	CODE COUNTY	CODE
STATE	CODE COUNTY	CODE
FORM PREPARED BY NAME/TITLE		ch, Cambridge Historical Commiss
ORGANIZATION	Director and Rathryn hat	DATE CAMBILITY
Massachusetts I	Historical Commission	
STREET & NUMBER		(617) 727-8470
40 Beacon Street	74	(617) 727-8470 STATE
Boston		Massachusetts
	ESERVATION OFFICE	La transport de la companya del companya de la companya del companya de la compan
	D SIGNIFICANCE OF THIS PROPERTY	
NATIONAL X	STATE	LOCAL
	sion in the National Register and cert	Preservation Act of 1966 (Public Law 89-665). I ify that it has been evaluated according to the
TITLE Mass. State Histori	ic Preservation Officer	DATE March 21, 1973

FOR NPS USE ONLY DIRECTOR, OFFICE OF ARCHEOLOGY AND HISTORIC PRESERVATION

KEEPER OF THE NATIONAL REGISTER

Form No. 10-300a (Rev. 10-74)

UNITED STATES DEPARTMENT OF THE INTERIOR NATIONAL PARK SERVICE

NATIONAL REGISTER OF HISTORIC PLACES INVENTORY -- NOMINATION FORM

FOR NPS USE ONLY

RECEIVED APR 1 1975

DATE ENTERED APR 2 1 1975

CONTINUATION SHEET

ITEM NUMBER 8

PAGE 2

8. SIGNIFICANCE

The numerous monuments were designed by artists, architects, local stonecutters, and members of the families of the deceased. They reflect a wide range of 19th century architectural and decorative styles. Among the many important grave markers are the Greek Revival temple tomb of Samuel Appleton, the figure sculpture of the Magoun monument of the 1840s, the portrait sculpture of the Binney monument, and the Bulfinch monument, which incorporates an urn from the architect's Tontine Crescent of 1793-95. The sculpture was especially important in that it provided a forum for that art form in an era when the public had little access to original sculpture by American artists.

Among the nationally renowned Bostonians buried at Mount Auburn are Louis Agassiz, Philips Brooks, Charles Bulfinch, Dorothea Dix, Mary Baker Eddy, Asa Gray, Horatio Greenough, Oliver Wendell Holmes, Winslow Homer, Julia Ward Howe, Henry Wadsworth Longfellow, Amy Lowell, James Russell Lowell, and Charles Sumner.

Form No. 10-300a (Rev. 10-74)

UNITED STATES DEPARTMENT OF THE INTERIOR NATIONAL PARK SERVICE

NATIONAL REGISTER OF HISTORIC PLACES INVENTORY -- NOMINATION FORM

FOR NPS USE ONLY
RECEIVED APR 1 1975

DATE ENTERED APR 2 1 1975

CONTINUATION SHEET

ITEM NUMBER 9

PAGE 3

9. MAJOR BIBLIOGRAPHICAL REFERENCES

- Dearborn, Nathaniel. Guide Through Mount Auburn. Boston, 1851.
- Monroe, J. A Stranger's Guide Book to Mount Auburn Cemetery. Boston, 1849.
- Picturesque Pocket Companion and Visitor's Guide Through Mount Auburn.
 Boston: Otis, Broaders & Company, 1839.
- Stevens, L. M. Handbook for Passengers over the Cambridge Railroad With a Description of Mount Auburn. Boston, 1858.
- Story, Joseph. "An Address at the Dedication of Mount Auburn Cemetery, September 24, 1831." Appendix with historical notice, description, and a list of subscribers. Boston, 1831.
- Trustees of Mount Auburn Cemetery. Annual Reports of the Trustees,

 Together with Reports of the Treasurer and Superintendent.

 Boston, 189-.
- Walter, Cornelia W. with James Smillie, ill. Rural Cemeteries of America: Mount Auburn. New York, 1850.



Form No. 10-301a (Pev. 10-73)

UNITED STATES DEPARTMENT OF THE INTERIOR NATIONAL PARK SERVICE

NATIONAL REGISTER OF HISTORIC PLACES PROPERTY PHOTOGRAPH FORM

FOR NPS USE ONLY

RECEIVED APR 1 1975

DATE ENTERED APR 2 1 1975

SEE INSTRUCTIONS IN HOW TO COMPLETE NATIONAL REGISTER FORMS

TYPE ALL ENTRIES ENCLOSE WITH PHOTOGRAPH

1 NAME

HISTORIC

Mount Auburn Cemetery

AND/OR COMMON

same

2 LOCATION

CITY, TOWN

Cambridge

____VICINITY OF

COUNTY

Middlesex

STATE

MA

3 PHOTO REFERENCE

PHOTO CREDIT

Richard Creek

DATE OF PHOTO 1975

NEGATIVE FILED AT Cambridge Historical Commission

4 IDENTIFICATION

DESCRIBE VIEW, DIRECTION, ETC. IF DISTRICT, GIVE BUILDING NAME & STREET

PHOTO NO.

2

stereopticon view of Bigelow Chapel, looking southwest

100 4



Form No. 10-301a (Rev. 10-74)

> UNITED STATES DEPARTMENT OF THE INTERIOR NATIONAL PARK SERVICE

NATIONAL REGISTER OF HISTORIC PLACES PROPERTY PHOTOGRAPH FORM

FOR NPS USE ONLY

RECEIVED APR 1 1975

DATE ENTERED

APR 2 1 1975

SEE INSTRUCTIONS IN HOW TO COMPLETE NATIONAL REGISTER FORMS TYPE ALL ENTRIES ENCLOSE WITH PHOTOGRAPH

NAME

HISTORIC -

Mount Auburn Cemetery

AND/OR COMMON

Same

LOCATION

CITY, TOWN

Cambridge

_VICINITY OF

COUNTY

Massachusetts

PHOTO REFERENCE

PHOTO CREDIT

Richard Cheek

DATE OF PHOTO

1969

NEGATIVE FILED AT Cambridge Historical Commission, 57 Inman St., Cambridge, MA.

IDENTIFICATION

DESCRIBE VIEW, DIRECTION, ETC. IF DISTRICT, GIVE BUILDING NAME & STREET

PHOTO NO.

North Perspective of Entrance Gate, 580 Mount Auburn Street

FROM LATY OF THE NATIONAL REGISTER



Form No. 10-301a (Pev. 10-73)

UNITED STATES DEPARTMENT OF THE INTERIOR
NATIONAL PARK SERVICE

NATIONAL REGISTER OF HISTORIC PLACES PROPERTY PHOTOGRAPH FORM

FOR NPS USE ONLY

RECEIVED APR 1 19

DATE ENTERED APR 2 1 1975

SEE INSTRUCTIONS IN HOW TO COMPLETE NATIONAL REGISTER FORMS

TYPE ALL ENTRIES ENCLOSE WITH PHOTOGRAPH

1 NAME

HISTORIC

Mount Auburn Cemetery

AND/OR COMMON

same

2 LOCATION

CITY, TOWN

Cambridge

____VICINITY OF

COUNTY

Middlesex

STATE

MA

3 PHOTO REFERENCE

PHOTO CREDIT

Richard Cheek

DATE OF PHOTO

1975

NEGATIVE FILED AT

Cambridge Historical Commission

4 IDENTIFICATION

DESCRIBE VIEW, DIRECTION, ETC. IF DISTRICT, GIVE BUILDING NAME & STREET


looking southeast at the Bulfinch Memorial

PHOTO NO.

3

#334

PROPERTY OF THE NATIONAL REGISTER



Mount Auburn Cemetery Cambridge, MA

Asa Gray Garden and Bigelow Chapel, ca. 1870

Stereoscopic view - photographer unknown

Do not reproduce without permission

Form No. 10-301 (Rev. 10-74)

UNITED STATES DEPARTMENT OF THE INTERIOR
NATIONAL PARK SERVICE

NATIONAL REGISTER OF HISTORIC PLACES PROPERTY MAP FORM

RECEIVED APR 1 1975

SEE INSTRUCTIONS IN HOW TO COMPLETE NATIONAL REGISTER FORMS

TYPE ALL ENTRIES -- ENCLOSE WITH MAP

1 NAME

HISTORIC

Mount Auburn Cemetery

AND/OR COMMON Same

2 LOCATION

CITY, TOWN

Cambridge

___VICINITY OF

COUNTY Middlesex

STATE

MA

3 MAP REFERENCE

SOURCE

United States Geological Survey, Lexington, Mass. Quadrangle

SCALE

1:24,000

DATE

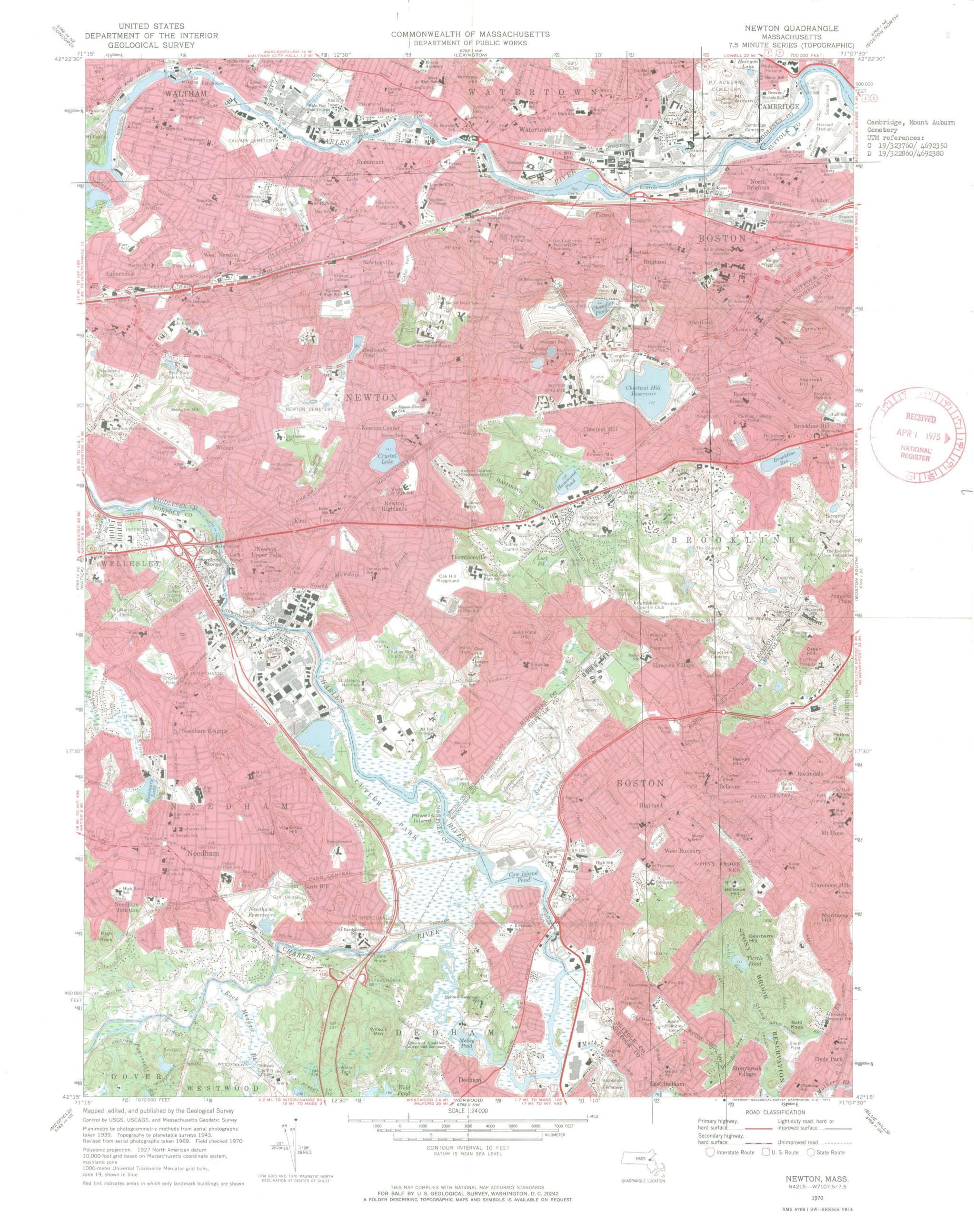
1971

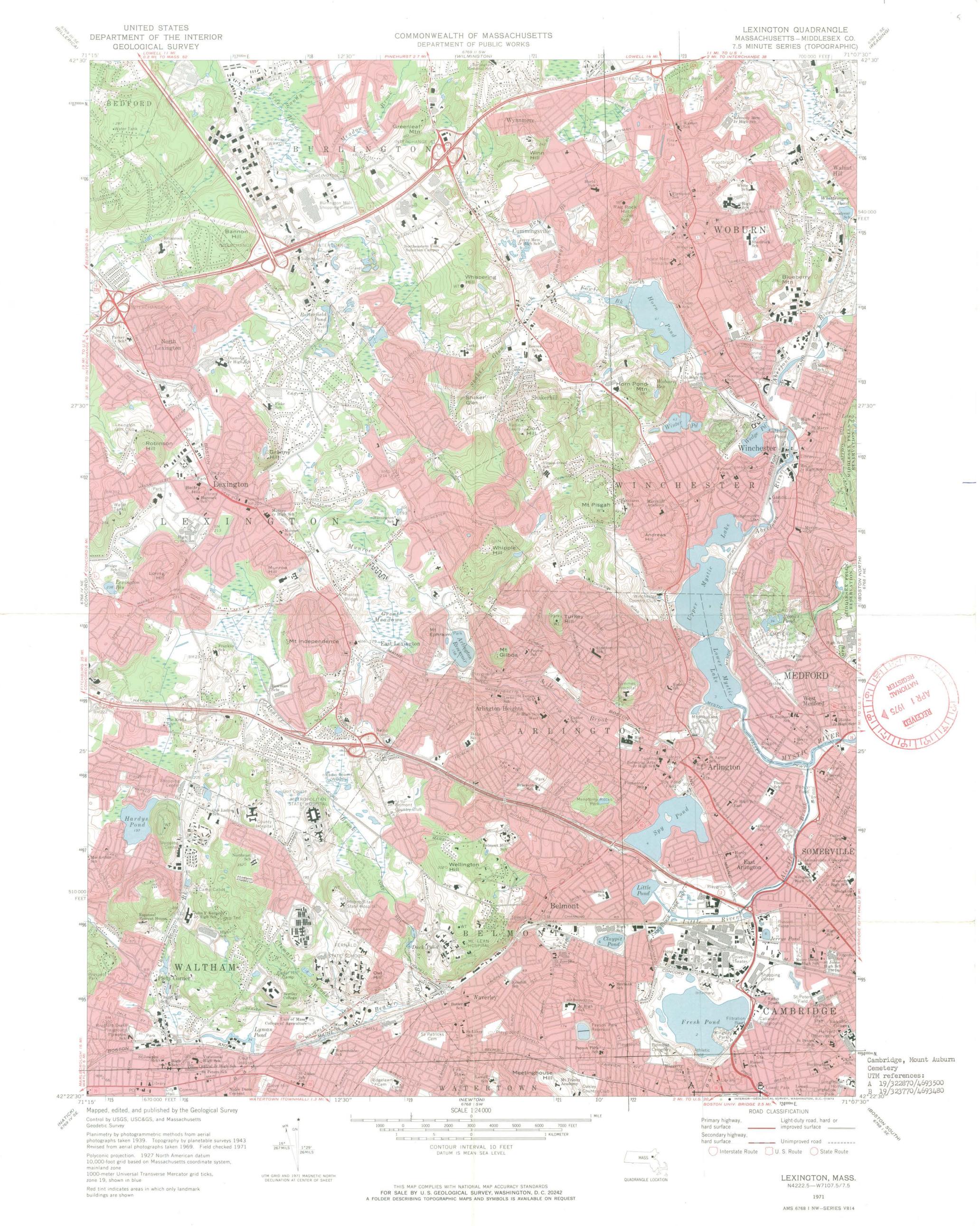
4 REQUIREMENTS

TO BE INCLUDED ON ALL MAPS

- 1. PROPERTY BOUNDARIES
- 2. NORTH ARROW
- 3. UTM REFERENCES

INT: 2986-75





Form No. 10-301 (Rev. 10-74)

UNITED STATES DEPARTMENT OF THE INTERIOR
NATIONAL PARK SERVICE

NATIONAL REGISTER OF HISTORIC PLACES PROPERTY MAP FORM

FOR NPS USE ONLY

RECEIVED APR 1 1975

DATE ENTERED APR 2 1 1975

SEE INSTRUCTIONS IN HOW TO COMPLETE NATIONAL REGISTER FORMS

TYPE ALL ENTRIES -- ENCLOSE WITH MAP

1 NAME

HISTORIC

Mount Auburn Cemetery

AND/OR COMMON Same

2 LOCATION

CITY, TOWN

Cambridge

___VICINITY OF

COUNTY Middlesex

STATE MA

3 MAP REFERENCE

SOURCE

United States Geological Survey, Newton, Mass. quadrangle

SCALE

1:24,000

DATE 1970

4 REQUIREMENTS

TO BE INCLUDED ON ALL MAPS

- 1. PROPERTY BOUNDARIES
- 2. NORTH ARROW
- 3. UTM REFERENCES

INT: 2986-75

Property Mount auburn Cemetery	Middlesex
State Massachusetts Working Number 4, 1, 75, 589	
Photos 4	CONTROL OK 4.4.75
Not really a district, but very impressived	HISTORIAN Accept W. R. Cur 4/8/75
ARCHITE	CTURAL HISTORIAN ACCEPT LEBONICH 4-7-75
	ARCHEOLOGIST
	OTHER
	HAER
	Review
	REVIEW UNIT CHIEF AUNT COLE 4-11-15
	BRANCH CHIEF
	4.76.75
	KEEPER
	Ja Mentogh
National Register Write-up Send-back	Entered APR 2 1 1975
Federal Register Entry 6-3-75 Re-submit	INT:2106-74

United States Department of the Interior National Park Service WASO No. 7

ENTRIES IN THE NATIONAL REGISTER

STATE MASSACHUSETTS

APR 2 1 1975 Date Entered

Name

Unitarian Universalist Church

and Parsonage

City Hall Historic District

First Baptist Church

Powder House Park

Mount Auburn Cemetery

Location

Medford

Middlesex County

Lowell

Middlesex County

New Bedford

Bristol County

Somerville

Middlesex County

Cambridge

Middlesex County

Also Notified

Hon. Edward M. Kennedy

Hon. Edward W. Brooke

Hon. Torbert H. MacDonald

Hon. Paul E. Tsongas

Hon. Jerry E. Studds

Hon. Thomas P. O'Neill, Jr. Boston, Massachusetts

Regional Director, North-Atlantic Region

State Historic Preservation Officer Mrs. Elizabeth R. Amadon

Executive Director

Massachusetts Historical Commission

40 Beacon Street

02108

MMott/bsh

4/22/75

NR Data Sheet

DATE: Reviewer INITIALS: DOE April 21, 1975

NAME AS IT APPEARS IN FEDERAL REGISTER: Mount Auburn Cemetery OTHER NAMES:

LOCATION:

STREET & NUMBER 580 Mount Auburn Street

Cambridge

VICINITY OF

CONGRESSIONAL DISTRICT 8th

Massachusetts

COUNTY Middlesexode 017

OWNER OF PROPERTY: (Circle)

PRIVATE STATE LOCAL GOV'T MUNICIPAL COUNTY

ADMINISTRATOR (underline)

NPS REGION: (CIRCLE) (N.ATLANTIC)

MID ATLANTIC SOUTHEAST MIDWEST

SOUTHWEST ROCKY MOUNTAIN WEST PACIFIC NORTHWEST

FEATURES:

INTERIOR _ Substantially intact-1 unknown - 4 not applicable - 7

EXTERIOR Substantially intact-2 __unknown.-5 _ not applicable - 8

ENVIRONS Substantially intact-3 _ unknown -6

_ Not applicable-9 -Interior, exterior, environs not intact-0

CONDITION -

EXCELLENT _G000 _FAIR

_DETERIORATED _RUINS LINEXPOSED _Unexcavated

FEDERAL (AGENCY NAME) :

UNALTERED _ALTERED Reconstructed _Excavated

LORIGINAL SITE MOVED _Unknown

Yes-restricted

Yes-unrestricted No access

Unknown

historic district?

NO

WITHIN NATIONAL REGISTER HISTORIC DISTRICT? IF YES, NAME:

WITHIN NATIONAL HISTORIC LANDMARK? IF YES, NAME:

ADAPTIVE USE:

Saved?

NO

FUNCTION(S): (use vocabulary words)

now-park, cemetery

SIGNIFICANCE:

ARCHEOLOGY-PREHISTORIC

_ARCHEOLOGY-HISTORIC

ARCHITECTURE -4

COMMERCE _COMMUNICATIONS _CONSERVATION _ECONOMICS EDUCATION

ENGINEERING _EXPLORATION INDUSTRY _INVENTION

LEANDSCAPE ARCHITECTURE _RELIGION _LAW/Gov't/politics _science __LITERATURE

MILITARY _MUSIC

POLITICS/GOVERNMENT

SOCIAL/HUMANITARIAN

_TRANSPORTATION _OTHER (SPECIFY)

entertainment

_health _recreation _settlement _socio/cultural

_urban & commun planning

Claims

"first" YES

"oldest" YES

"only" YES

ARCHITECTURAL STYLE: GREEK REVIVAL / EGYPTIAN REVIVAL / GOTHIC architect/minter DR. JACOB BIGELOW/ REUIVAL engineer: landscape/garden designer: T. SEARS artist/artisan: interior decorator: Wadswork builder/contractor: ETHNIC GROUP: NAMES: personal (1) DR. JACOB BIGELOW- PRINE MOVER BEHIND THE (label role ESTABLISHMENT OF MT. AUBURN CEMETERY. appropriate date) events institutional DATES: DATE OF CONSTRUCTION (Specific date or 1/4 of century): 1831 DATE(S) OF "MAJOR" ALTERATIONS: HISTORICALLY SIGNIFICANT DATE(S): SOURCE: (OF NOMINATION) FEDERAL 'AGENCY: ACREAGE: (to nearest tenth of an acre) /70 COMMENTS: (include architectural information here) Extensive cemetary containing predominantly wooden, markle, and brownstone, tombs, Sanophagi, delisks and heads tones Commemorating are 70,000 interments. Most notable structures include The Egyption Revival Entrance gates (1843) of the the exotic Gettic Revival Bigelow Chapel (1843, rebuilt 1858) Mand a 65' gravitz block tower designed by gridley J. F. Knyant SIGNIFICANCE: (maximum two sentences) graves of numerous renewled

Bostonians including Charles Bulfind Donother Oliver Windell Holaies, Winslaw Homes, and others Courtes strucal garden centery; seved as model for numerous Siburban Buriel grounds established throughout the east during the 19th Co; combined emerging intusts in their culture and





The Commonwealth of Massachusetts

William Francis Galvin, Secretary of the Commonwealth Massachusetts Historical Commission

26 November 2013

Mr. J. Paul Loether National Register of Historic Places Department of the Interior National Park Service 1201 Eye Street, NW 8th floor Washington, DC 20005

Re: Mount Auburn Cemetery, Cambridge and Watertown. NRIS 75000254

Dear Mr. Loether:

It has recently been brought to our attention that Mount Auburn Cemetery (NR 4/21/1975 and NHL 5/27/2003) is included in the National Register Information System (NRIS) only under Cambridge. This may be a reflection of the 1975 National Register nomination form, which only listed Cambridge.

At the time of the NHL listing, both Cambridge and Watertown were cited in the NHL nomination; and Carol Schull's 2003 acknowledgement also identifies both Cambridge and Watertown. I am enclosing the first page of the NHL nomination and Carol Schull's letter.

We would be grateful if you would change the references in the NRIS to show both Cambridge and Watertown in the NRIS.

Thank you for your assistance.

Sincerely,

Betsy Friedberg

National Register Director

Massachusetts Historical Commission

enclosures

cc:

David Russo, Watertown Historical Commission Charles Sullivan, Cambridge Historical Commission

NATIONAL HISTORIC LANDMARK NOMINATION

NPS Form 10-900

USDI/NPS NRHP Registration Form (Rev. 8-86)

OMB No. 1024-0018

Page 1

MOUNT AUBURN CEMETERY

United States Department of the Interior, National Park Service

National Register of Historic Places Registration Form

NAME OF PROPERTY

Historic Name:

Mount Auburn Cemetery

Other Name/Site Number:



2. LOCATION

Street & Number: Roughly bounded by Mount Auburn Street,

Coolidge Avenue, Grove Street, the Sand Banks

Cemetery, and Cottage Street

City/Town: Watertown and Cambridge

Vicinity:

Not for publication:

State: Massachusetts Code: MA County: Middlesex Code: 017

Zip Code: 02472 and 02318

3. CLASSIFICATION

Category of Property Ownership of Property Private: Building(s): District: Public-Local: Public-State: Site: Public-Federal: Structure: Object:

Number of Resources within Property

Contributing Noncontributing 4 buildings sites 6 4 structures 15 objects 8 Total

Number of Contributing Resources Previously Listed in the National Register: 26

Name of Related Multiple Property Listing: n/a





United States Department of the Interior

NATIONAL PARK SERVICE 1849 C Street, N.W. Washington, D.C. 20240 JUN 0 9 2003

MASS. MIST. CUMIN

IN REPLY REFER TO:

H3417(2280)

JUN 4 2003

Ms. Cara Metz, SHPO Massachusetts Historical Commission 220 Morrissey Boulevard Boston, Massachusetts 02125

Dear Ms. Metz:

I am pleased to inform you that the Mount Auburn Cemetery in Watertown and Cambridge, Massachusetts, has been found to possess national significance in the history of the United States. As a result, the Secretary of the Interior designated this property a National Historic Landmark on May 27, 2003.

The purpose of landmark designation is to identify and recognize nationally significant sites and to encourage their owners to preserve them. Landmarks are chosen after careful study by the National Park Service. They are evaluated by the National Park System Advisory Board and designated by the Secretary of the Interior in accordance with the Historic Sites Act of 1935 and the National Historic Preservation Act of 1966.

Designation as a National Historic Landmark automatically places a property in the National Register of Historic Places, if it is not already so listed, and extends to it the safeguards and benefits provided by the National Historic Preservation Act of 1966 and other Federal laws protecting historic properties.

Each Landmark is eligible to receive one bronze plaque to commemorate the property's designation. The owner(s) will shortly be contacted by a National Historic Landmarks coordinator for their area about applying for their plaque. If you have any questions about the plaque or the designation please contact Ms. Patty Henry of the National Historic Landmarks Survey at 202/354-2216.

We are pleased to include the Mount Auburn Cemetery on the roll of National Historic Landmarks as significant representatives of our Nation's heritage.

Sincerely,

Carol D. Shull

Chief, National Historic Landmarks Survey and Keeper, National Register of Historic Places

sul Shel

Mount Auburn Cemetery (Resource Name) Middlesex County	75000254 (Reference Number[s]) MA	11 1 8 1 0 4 (Date form completed) SPRINKLE
(County)	(State)	(Completed by)
STATUS: 1. MISSING 2. REMOVED/ 3. NHL × 4. TR 5. MRA DEMOLISHED	6. OVER 7. NPS SIZED UNDOCUMENTED	
EXPLANATION:		
Missing Status: Entire Folder (); Nomination (); Map(s) (); Pho Available on: Microfiche (); Optical Disk ()	otos ()	
2.		
(Cause for removal)		(Date Removed)
3.		512712003
(NHL Name, if different than NRHP Name)		(Date Designated)
4. (If multi-state/county TR, state/county where filed and location)		
(If multi-state/county TH, state/county where filed and location)		
(TR or MRA Name)		
(If multi-state/county MRA, state/county where filed and location)		
6. (Location of oversize file)		
7. (Current source of partial documentation)		(Target Date)
COMMENTS:		
(vinite loand, or source of replacement)		(Date Found/Replaced)
NATIONAL PARK SERVICE National Register of Historical Locator Card	ric Places	WASO 21 JAN. 1986
		JAIL 1900