


Harvard-Belmont Historic District Seattle, WA Mark Peckham August, 1980 Office of Urban Conservation, Seattle, WA Harvard Avenue E. - View to the northeast from E. Prospect St. 1 of 14



Harvard-Belmont Historic District Seattle, WA Mark Peckham August, 1980 Office of Urban Conservation, Seattle, WA Harvard Avenue E. - view to the north from E. Aloha 2 of 14



Harvard-Belmont Historic District Seattle, WA Mark Peckham August, 1980 Office of Urban Conservation, Seattle, WA

Retaining wall at 803 E. Prospect St.


3 of 14




Harvard-Belmont Historic District Seattle, WA Mark Peckham August, 1980 Office of Urban Conservation, Seattle, WA Broadway Ave. E. - view to the north to the corner of E. Prospect St.



954 Broadway Avenue E. (Inventory/Map #15) Harvard-Belmont Historic District Seattle, WA Mark Peckham August, 1980 Office of Urban Conservation, Seattle West (front) elevation. Category I. 5 of 14



1047 Belmont Place E. (Inventory/Map #46 Harvard-Belmont Historic District Seattle, WA Mark Peckham August, 1980 Office of Urban Conservation, Seattle East (front) elevation. Category I. 6 of 14



1025 Boylston Avenue E. (Inventory/Map #43) Harvard-Belmont Historic District Seattle, WA Mark Peckham August, 1980 Offiice of Urban Conservation, Seattle Northwest corner as seen from Belmont Place E. Category I.



770 Belmont Place E. (Inventory/Map #37) Harvard-Belmont Historic District Seattle, WA Mark Peckham August, 1980 Office of Urban Conservation, Seattle West (front) elevation. Category I. 8 of 14



1018 Summit Avenue E. (Inventory/Map #54) Harvard-Belmont Historic District Seattle, WA Mark Peckham August, 1980 Office of Urban Conservation, Seattle West (front) elevation. Category I.




730 Belmont Avenue N (Inventory/Map #78) Harvard-Belmont Historic District Seattle, WA Mark Peckham August, 1980 Office of Urban Conservation, Seattle Entrance courtyard. Category I. 10 of 14



1111 Bellevue Place E. (Inventory/Map #38) Harvard-Belmont Historic District Seattle, WA Mark Peckham August, 1980 Office of Urban Conservation, Seattle Northwest corner. Category I. 11 of 14



900 Summit Avenue E. (Inventory/Map #75) Harvard-Belmont Historic District Seattle, WA Mark Peckham August, 1980 Office of Urban Conservation, Seattle West elevation. Category II. 12 of 14



908 Summit Avenue, E. (Inventory/Map #73) Harvard-Belmont Historic District Seattle, WA Mark Peckham August, 1980 Office of Urban Conservation, Seattle West elevation as seen from Summit Place (#72). Category II. 13 of 14.



```
1001 Boylston Avenue E.
(Inventory/Map #39)
Harvard-Belmont Historic District
Seattle, WA
Mark Peckham
August, 1980
Office of Urban Conservation, Seattle
South gable end as seen from corner of
Belmont Pl. E. and Bellevue Pl. E.
                       Category III.
14 of 14
```