

Bath Avenue Historic DISTRIG 1621 BATH AVENUE



519 16th 80.





BATH AVENUE HISTORIC DISTRICT 1513-1517 17th Strut



Beth Ave H. R. 1412 Bath Arc.



BATH AVE . HIS. DIS. St. Paul's Lutheran Church 1320 Bath Auc.






## Bath Avenue HISTORIC DISTRIN General view of Bath Avenue HISTORIC DISTRICE











Bath Avc. His Dis. 1617-19 Bath Au.



Both Allenus H.D. 1609 Bath Aw.




Bath Arc. H.D 1613 Bath Av.



Bath Avenue HISTORIE DESTRUM 1513 Bath Avr.



Bath Aware Historic DISTRUT 1608 Both Avenu



Historic Resources of Ashland, Boyd County, Ky. Bath Avenue Historic District: Abraham C. Campbell House, 1304

Bath Ave., (Bd-A-108) Detail of facade, from north-east. Photo by Edward Chappell-Oct. 1977 Negatives deposited at Kentucky Heritage Commission, Frankfort, Ky.



Historic Resources of Ashland, Boyd County, Ky. Bath Avenue Historic District: Abraham C. Campbell House, 1304

Bath Ave. (Bd-A-108) Stair detail, center passage, first floor. Photo by Edward Chappell, Oct. 1977 Negatives deposited at Kentucky Heritage Commission, Frankfort, Ky.



Historic Resources of Ashland, Boyd County, Ky. Bath Avenue Historic District: W.B. Seaton House, 1401 Bath Ave. (Bd-A-112) Exterior view, from south. Photo by Edward Chappell, Oct. 1977. Negatives deposited at Kentucky Heritage Commission, Frankfort, Ky.



Historic Resources of Ashland, Boyd County, Ky.

Bath Avenue Historic District:
Hugh Means House, 1504 Bath Ave.

(Bd-A-115) Exterior view, from

north-east. Photo by Edward Chappell Oct. 1977.

Negatives deposited at Kentucky Heritage Commission, Frankfort, Ky.



Historic Resources of Ashland, Boyd County, Ky. Bath Avenue Historic District: Governor Simeon Willis House, 1612 Bath Ave., (Bd-A-116) Exterior view, from north-east. Photo by Edward Chappell, Oct. 1977. Negatives deposited at Kentucky Heritage Commission, Frankfort, Ky.



Historic Resources of Ashland, Boyd Co., Kentucky Bath Avenue Historic District: Robert Peebles House, 1317 Bath Ave. (Bd-A-117) Exterior view, from south-east. Photo by Edward Chappell, Oct. 1977 Negatives deposited at Kentucky Heritage Commission, Frankfort, Ky.



Historic Resources of Ashland, Boyd County, Ky. Bath Avenue Historic District: John Means House, 1420 Bath Ave.


(Bd-A-118) Exterior view, from east. Photo by Edward Chappell, Oct. 1977.



Historic Resources of Ashland. Boyd County, Ky. Bath Avenue Historic District: Hilda Peebles House, 1400 Bath Ave. (Bd-A-126) Exterior view, from north-east. Photo by Edward Chappell, Oct. 1977



Historic Resources of Ashland, Boyd County, Ky. Bath Avenue Historic District: W. H. Dawkins House, 1501 Bath Ave. (Bd-A-126) Exterior view, from south-west. Photo by Edward Chappell, Oct. 1977. Negatives deposited at Kentucky Heritage Commission, Frankfort, Ky.



Historic Resources of Ashland, Boyd County, Ky. Bath Avenue Historic District: Mayo Manor, 1516 Bath Ave. (Bd-A-129) Exterior view of Bath

(Bd-A-129) Exterior view of Bath Ave facade, from north-east. Photo by Edward Chappell, Oct. 1977. Negatives deposited at Kentucky Heritage Commission, Frankfort, Ky.



Historic Resources of Ashland, Boyd County, Ky. Bath Avenue Historic District: Poage-Russell House, 1600 Bath Ave. (Bd-A-130) Exterior view, from north. Photo by Edward Chappell, Oct. 1977.



HISTORIC RESOURCES OF ASHLAND, BOYD COUNTY, KENTUCKY HUGH L. RUSSELL HOUSE, 1601 BATH AVE -BU-A-131 (BATH AVE, HISTORIC DISTRICT.) EXTER. VIEW FROM BOUTH-WEST. PHOTO BY EDWARD CHAPPELL, OCT., 1977. NEGATIVES DEPOSITED AT KY, HERITAGE COMMISSION, FRANKFORT, Ky.



Historic Resources of Ashland, Boyd County, Ky. Bath Avenue Historic District: Janet Berger House, 515 16th Street (Bd-A-132) Exterior view, from

south-east. Photo by Edward Chappell, Oct. 1977. Negatives deposited at Kentucky



Historic Resources of Ashland, Boyd County, Ky. Bath Avenue Historic District: Sarah Calvin House, 1616 Bath Ave. (Bd-A-136) Exterior view, from north-east. Photo by Edward Chappell, Oct. 1977. Negatives deposited at Kentucky Heritage Commission, Frankfort, Ky.



Historic Resources of Ashland, Boyd County, Ky. Bath Avenue Historic District: Sarah Calvin House, 1616 Bath Ave.

(Bd-A-136) Side porch, from north. Photo by Edward Chappell, Oct. 1977. Negatives deposited at Kentucky Heritage Commission, Frankfort, Ky.



Historic Resources of Ashland, Boyd Co., Kentucky Bath Avenue Historic District: Goldie Wilson House, 1309 Bath Ave. (Bd-A-107) Exterior view, from south. Photo by Edward Chappell, Oct. 1977. Negatives deposited at Kentucky Heritage Commission, Frankfort, Kentucky.



Historic Resources of Ashland, Boyd County, Ky. Bath Avenue Historic District: Rufus Van Saint House, 1301 Bath Ave. (Bd-A-151) Exterior view, from south. Photo by Edward Chappell-Oct. 1977



Historic Resources of Ashland, Boyd County, Ky. Bath Avenue Historic District:

W. B. Seaton House, 1401 Bath Ave. (Bd-A-112) exterior view, from

south. Photo by Edward Chappell Oct. 1977

Negatives deposited at Kentucky
Heritage Commission, Frankfort, Ky

DEC 5 1978



ashland Multiple Resource area Historic Resources of Ashland. Boyd County, Ky. Bath Avenue Historic District! Robert Peebles House, 1317 Bath Ave. (Bd-A-117) Cast-iron fence, from east. Photo By Edward Chappell - Oct. 1977 Negatives deposited at Kentucky Heritage Commission, Frankfort,

DFC 5

Ky.

294



Ashland Multiple Resource area

Historic Resources of Ashland,
Boyd County, Ky.


Bath Avenue Historic District: John Means House, 1420 Bath Ave. (Bd-A-118) Exterior view, from

east. Photo by Edward Chappell Oct. 1977 900 JUL 3 1979 Negatives deposited at Kentucky Hertiage Commission, Frankfort,

Ку.

DEC 5 1978

444




askland Multiple Resource area

DEC 5 1978 Historic Resouces of Ashland.


Boyd County, Ky.

Bath Avenue Historic District: John Menas House, 1420 Bath Ave.

(Bd-A-118) First-floor mantel.
Photo by Edward Chappell, Oct. 1977
Negatives deposited at Kentucky
Heritage Commission, Frankfort, Ky.



Historic Resources of Ashland. Boyd County, Ky. 3 Bath Avenue Historic District: W. H. Dawkins House, 1501 Bath Ave. (Bd-A-128) Carriage house in rear yard. Photo by Edward Chappell, Oct. 1977 Negatives deposited at Kentucky Heritage Commission, Frankfort, Ky.



## Ashland Multiple Resource area

Historic Resources of Ashland,
Boyd County, Ky.
Bath Avenue Historic District:
Mayo Manor, 1516 Bath Ave.
(Bd-A-129) Detail of side entrance
on Bath Ave. facade, from northeast. Photo by Edward Chappell
Oct. 1977
DEC 5 1978
Negatives deposited at Kentucky
Heritage Commission, Frankfort, Ky.



ashland Multiple Resource area

Historic Resources of Ashland,
Boyd County, Ky.
Bath Avenue Historic District:
Rufus VanSant House, 1301 Bath Ave.
(Bd-A-151) Exterior view, from
south-west. Photo by Edward
Chappell - Oct. 1977 1 3 1979
Negatives deposited at Kentucky
Heritage Commission, Frankfort, Ky.

394