

1. SOUTH MANITOU ISLAND Lighthouse Complex southern end of bay facing southwest


Phot.: Jill M. York

August 1980




2. SOUTH MANITOU ISLAND
Lighthouse Complex
southern end of bay
HS-51120A Keeper's Residence (right)
HS-51120B South Manitou Lighthouse Walkway (center)
HS-51120C South Manitou Lighthouse (left)
facing southwest

Phot.: Jill M. York August 1980



3. SOUTH MANITOU ISLAND
Lighthouse Complex
southern end of bay
HS-51120C South Manitou Lighthouse
facing southeast


Phot.: Jill M. York August 1980



SOUTH MANITOU ISLAND 4. Lighthouse Complex southern end of bay HS-51120D Magazine facing north/northeast

Phot.:

Shunichi Hagiwara August 1977 Michigan History Division Neg.:



5. SOUTH MANITOU ISLAND Lighthouse Complex southern end of bay HS-51120 Whistle Shed facing east

Phot.: Jill M. York August 1980



6. SOUTH MANITOU ISLAND
Life-Saving Station
southern end of bay
HS-51123A Main House
(foreground includes HS-51123G, Fence and Posts)
facing southwest

Phot.: Jill M. York August 1980



7. SOUTH MANITOU ISLAND Life-Saving Station southern end of bay HS-51123B Oil Shed facing west

Phot.:

Shunichi Hagiwara August 1977 Michigan History Division Neg.:



8. SOUTH MANITOU ISLAND Life-Saving Station southern end of bay HS-51123C Boathouse facing west

Phot.: Shunichi Hagiwara August 1977

Neg.: Michigan History Division



9. SOUTH MANITOU ISLAND
Life-Saving Station
southern end of bay
HS-51123C Boathouse
(foreground includes HS-51123D, Frame Shed)
facing north/northeast

Phot.: Jill M. York August 1980




10. SOUTH MANITOU ISLAND
Life-Saving Station
southern end of bay
HS-51123D Frame Shed
facing north/northeast

Phot.: Jill M. York August 1980



11. SOUTH MANITOU ISLAND Life—Saving Station southern end of bay HS-51123E Work Shed facing east/southeast

Phot.: Jill M. York August 1980



12. SOUTH MANITOU ISLAND Life-Saving Station southern end of bay HS-51123F Wood Shed facing northwest


Phot.: Jill M. York

August 1980



13. SOUTH MANITOU ISLAND
Life-Saving Station
southern end of bay
HS-51123H Coast Guard Station Tower and Flagpole
facing south/southeast

Phot.: Jill M. York August 1980



14. SOUTH MANITOU ISLAND
Life-Saving Station
southern end of bay
HS-51123I Flammable Storage Shed
facing northwest


Phot.: Jill M. York August 1980



15. SOUTH MANITOU ISLAND
Life-Saving Station
southern end of bay
HS-51122 Lookout Station Foundation
facing northeast

Phot.: Shunichi Hagiwara August 1977


Neg.: Michigan History Division



16. SOUTH MANITOU ISLAND HS-51142A Johnston House southern end of bay facing southeast

Phot.: Shunichi Hagiwara August 1977

Neg.: Michigan History Division



17. SOUTH MANITOU ISLAND
HS-51141 Leinbach House
village
facing southwest

Phot.: Jill M. York

August 1980