


Photographer: Alan Hawk

Date: 11/ 1983

Location of Negative: Wilmington Planning Office

Description: Facade: from SE corner of 9th and Dupont Sts.

Photograph Number: 1 of 17



Location: SE corner of W. 9th and N Dupont STs.

Photographer: Alan Hawk


Date: 11/1983

Location of Negative: Wilmington Planning Office

Description: 3/4 view from W 9th St.

Photograph Number: 2 of 17

Name:




Location: SE corner of W 9th and N Dupont Sts. Photographer. Alan Hawk

Date: 11/1983
Location of Negatives! Wilmington Planning Office

Description: Terra-cotta relief of St Anthony holding baby Jesus. Located over main doors on the south facade of the church.

Photograph Number: 3 of 17




Name: St. Anthony's Roman Catholic Church Location: SE corner of W 9th and N Dupont Sts.

Photographer: Alan Hawk Date: 11/1983

Location of Negative: Wilmington Planning Office

Description: Cast stone reliefs, belt courses to the left of portico on south Facade.

Photograph Number: 4 of 17



St Anthony's Roman Catholic Church Main doors on the south facade of the church.

Location: SE corner of W 9th and N Dupont Sts.

Photographer: Alan Hawk Date: 11/1983

Location of Negative: Wilmington Planning Office

Description: main doors on the south facade of the church. Bronze reliefs by Egididio Giaroli.

Photograph Numbers 5 of 17



Location: SE corner of W 9th and N Dupont Sts.


Photographer: Alan Hawk

Date: 11/1983

Location of Negative: Wilmington Planning Office

Description: Nave: from the sancturary

Photograph Number: 6 of 17



St Anthony's Roman Catholic Church Location: SE corner of W 9th and N Dupont Sts. Photographer: Alan Hawk Date: 11/1983 Location of Negative: Wilmington Planning Office

Description: Nave: wall detail showing colonade and clerestory.

Photograph Number: 7 of 17

Name:



Location of Negative: Wilmington Planning Office

Location: SE corner of W 9th and N Dupont Sts.

Photographer: Alan Hawk
Date: 11/1983

Description: Nave: clerestory detail showing pilasters, ceiling coffers and light: note stained glass window
Photograph Number: 8 of 17



Location: SE corner of W 9th and N Dupont Sts. Photographer: Alan Hawk Date: 11/1983
Location of Negative: Wilmington Planning Office

Description: Nave: colonade capital detail

Photograph Numbers 9 of 17



Name: St. Anthony's Roman Catholic Church Location: SE corner of W 9th and N Dupont Sts.

Photographer: Alan Hawk
Date: 11/1983
Location of Negative: Wilmington Planning Office

Description: Nave: typical confessional

Photograph Number: 10 of 17



Name St. Anthony's Roman Catholic Church Location: SE corner of W 9th and N Dupont Sts.

Description: Nave: Shrine to St. Anthony (21 on

Location of Negative: Wilmington Planning Office

floor plan).

Photograph Number: 11 of 17

Photographer: Alan Hawk

Date: 11/1983




Location: SE corner of W 9th and N Dupont Sts.

Photographer: Alan Hawk Date: 11/1983

Location of Negative: Wilmington Planning Office

Description: Nave: Shrine to Our Lady of Miraculous Medal. (15 on floor plan).

Photograph Number: 12 of 17



Name: St. Anthony's Roman Catholic Church

Location: SE corner of W 9th and N Dupont Sts.


Photographer: Alan Hawk

Date: 11/1983

Location of Negative: Wilmington Planning Office

Description: Sancturary from Naves

Photograph Number 13 of 17



Location: SE corner of W 9th and N Dupont Sts.

Photographer: Alan Hawk
Date: 11/1983
Location of Negative: Wilmington Planning Office

St Anthony's Roman Catholic Church

Name:

Description: Sancturary: Boys' Sacristy and Choir Organ loft. Mural on rear wall of loft was painted by Rev. Roberto Balducelli, priest of the church. Photograph Number: 14 of 17



Location: SE corner of W 9th and N Dupont Sts.

Photographer: Alan Hawk Date: 11/1983

Location of Negative Wilmington Planning Office

Description: Sancturary: Alter Table (12 on floor map).

Photograph Number: 15 of 17



Name: St. Anthony's Roman Catholic Church
Location: SE corner of W 9th and N Dupont Sts.
Photographer: Alan Hawk
Date: 11/1983

Location of Negatives Wilmington Planning Office

Description: Sancturary: Altar (11 on floor plan).

Photograph Number 16 of 17



Location: SE corner of W 9th and N Dupont Sts. Photographer: Alan Hawk

Date: 11/1983 Location of Negatives Wilmington Planning Office

Description: Sancturary arch mosaic (13 on floor plan).

Photograph Numbers 17 of 17