PH0508250

UNITED STATES DEPARTMENT OF THE INTERIOR NATIONAL PARK SERVICE

FOR NPS USE ONLY

RECEIVED

OCT 31 1977

DATE ENTERED

AUG 2 1978

Kentucky

DATA SHEET

NATIONAL REGISTER OF HISTORIC PLACES INVENTORY -- NOMINATION FORM

Frankfort

HAVENTONT NOMINATION	r ORIVI	ENIERED AVA	2 1010
SEE INSTRUCTIONS IN <i>HOW T</i> TYPE ALL ENTRIES 0	O COMPLETE NATIONA COMPLETE APPLICABL	AL REGISTER FORMS LE SECTIONS	S
1 NAME			
HISTORIC			
Loudoun Hall (Grimes House)			
AND/OR COMMON Same			
2 LOCATION STREET & NUMBER	1. KY 956	•	•
R. F. D. #5, Box 279		NOT FOR PUBLICATION CONGRESSIONAL DISTR	RICT
Paris /	VICINITY OF	06	1101
STATE Kentucky	CODE 021	COUNTY Bourbon	CODE 017
3 CLASSIFICATION	V		
		•	
CATEGORY OWNERSHIP	STATUS	PRES	ENT USE
DISTRICTPUBLIC	XOCCUPIED	AGRICULTURE	MUSEUM
XBUILDING(S) X PRIVATE	UNOCCUPIED	COMMERCIAL	PARK
STRUCTUREBOTH	WORK IN PROGRESS	EDUCATIONAL	XPRIVATE RESIDENCE
_SITE PUBLIC ACQUISITION	ACCESSIBLE	ENTERTAINMENT	,—RELIGIOUS
OBJECTIN PROCESS	YES: RESTRICTED	GOVERNMENT	SCIENTIFIC
BEING CONSIDERED	YES: UNRESTRICTED	INDUSTRIAL	TRANSPORTATION
	XNO	MILITARY	OTHER:
4 OWNER OF PROPERTY			
NAME			
Mr. T. H. Gaitskill, Executor	r of Ethel T. Gaitsk	ill Estate	
STREET & NUMBER			
555 North Broadway	<u> </u>	STATE	
Lexington	VICINITY OF	Kentuck	v
5 LOCATION OF LEGAL DESCR	IPTION		*
COURTHOUSE			
REGISTRY OF DEEDS, ETC. Bourbon County Co	ourthouse		
STREET & NUMBER			
Main Street		···	
city, town Paris		state Kentuck	y `
6 REPRESENTATION IN EXIST	ING SURVEYS		
TITLE	nio deni ili		
Survey of Historic Sites in Ken	tucky		
DATE DATE			
1971	FEDERAL XS	STATECOUNTYLOCAL	
DEPOSITORY FOR SURVEY RECORDS Kentucky Heritage Co	nmiggion		
CITY, TOWN	,IIIII19910II	STATE	



CONDITION

CHECK ONE

CHECK ONE

__EXCELLENT

__DETERIORATED

XUNALTERED __ALTERED

X ORIGINAL SITE

__GOOD XFAIR __RUINS

__MOVED DATE_

DESCRIBE THE PRESENT AND ORIGINAL (IF KNOWN) PHYSICAL APPEARANCE

Loudoun Hall is located 2/5 mile north of Kentucky Highway 956 near the small community of Austerlitz. Characterized by its undulating landscape, the surrounding area is noted for its fertility, and since its initial erection the house has been the residence for a productive farm.

The first phase erected was a one-story, five-bay section of brick, built ca. 1812 (see photo 2). Facing south and originally consisting of four rooms, this portion's windows are sash with nine-over-nine panes. There are six doors (three on north and south each) which have three-pane transoms above, and all openings are treated with beaded moldings. A single garret window (now filled) is on the east wall where an exterior chimney graduates, as do all others, to rather modest dimensions.

In 1850, alterations occurred that involved the dismantling of one room, the addition of full-length porches on north and south, and an elevation of the roof. At this time, a two-story, five-bay Greek Revival block was attached to the west, transforming the brick section into an ell. A pedimented colossal portico envelops the central three bays of the main facade (see photo 1), and the windows are sash with six-over-six panes. This block is of frame construction and has an interior chimney on the north and south. The portico's four Doric columns are of brick coated with plaster and there are, in addition, two clapboarded pilasters.

The centered entrance is enhanced by a frontispiece with a transom, dentils, pilasters, and attenuated columns (see photo 3), and the portico's ceiling is enlivened with coffers (see photo 4). A plain entablature adorns the main facade, and the frame block rests on a stone foundation.

The original layout of the 1850 section featured two large rooms with a central hall on both floors. During a 1909 remodeling, one bedroom on the second floor was diminished in size, allowing space for the installation of a bathroom. During the same remodeling, a closed stairway leading from the south parlor to a room above was removed, and an L-shaped porch serving both sections was enclosed, with a portion being transformed into a pantry.

The stairway in the central hall has decorative stringers and a simple newel and balusters of cherry (see photo 6). Both parlors have a modest Greek Revival mantel (see photo 7),

100 1 1 1 2

8 SIGNIFICANCE

	PERIOD	AR			
	PREHISTORIC	ARCHEOLOGY-PREHISTORIC	COMMUNITY PLANNING	LANDSCAPE ARCHITECTURE	RELIGION
î	1400-1499	ARCHEOLOGY-HISTORIC	CONSERVATION	LAW	SCIENCE
	1500-1599	X AGRICULTURE	ECONOMICS	LITERATURE	SCULPTURE
	1600-1699	X.ARCHITECTURE	EDUCATION	MILITARY	SOCIAL/HUMANITARIAN
	1700-1799	ART	ENGINEERING	MUSIC	THEATER
	X 1800-1899	COMMERCE	EXPLORATION/SETTLEMENT	PHILOSOPHY	TRANSPORTATION
	1900-	COMMUNICATIONS	INDUSTRY	POLITICS/GOVERNMENT	OTHER (SPECIFY)
			INVENTION		

SPECIFIC DATES Greek Revival -1850 Federal brick -1812

BUILDER/ARCHITECT

STATEMENT OF SIGNIFICANCE

Loudoun Hall, located in the southern portion of Bourbon County, dates to 1812 with a major Greek Revival block added in 1850. The original house was constructed by Sylvester Grimes and the addition by his son, John. Both Grimes were prominent farmers and producers of short-horned cattle. Loudoun Hall, which is an interesting combination of the Federal and Greek Revival styles, remains in the Grimes family at the present time.

Fortunately, the Federal portion, with its chair-railing and decoratively incised mantels, has been left much as it was built. One room of this section was dismantled, porches have been added, and the roof has been elevated, but the original character manages to prevail. The 1850 Greek Revival block is a well preserved example of this style's rural form-decorative detail is minimal, but a sense of the monumental is achieved through use of a classic order. Since the turn-of-the-century remodeling, changes have been almost negligible; and alterations occurring then were not detrimental. In short, Loudoun Hall preserves the flavor of a substantial farmhouse in an acknowledged leading agricultural region.

In 1798 Nicholas Grimes and his wife and seven children left their home in Loudoun County, Virginia, and moved to Kentucky. In the middle of the journey Nicholas died of appendicitis, but the family continued their trip. When the family reached their land in Bourbon County, they built a two-story log house (which survived until 1925 when it was destroyed by fire). Shortly afterwards, Sylvester, a son of Nicholas, constructed a four-room brick house in the Federal style, near the log house. In 1850, Sylvester's son, John, added the five-bay, two-story frame Greek Revival block to the west, making the brick section an ell.

Bourbon County, established in 1785, is located in the Bluegrass region of the state and is composed of fertile soil based on limestone. Because of the rich land, the lush grass, and the many streams which flow through the county, it was an ideal place for farming and raising livestock. The Grimes family were farmers and producers of livestock, specializing in short-horned cattle. They originally owned 750 acres, 350 acres of which are still owned and farmed by the descendants of the Grimes Family.

Chicago: O. L. Whitley, Mrs. Wad	Baskin and Co.	, 1882. ntucky Ante-	Bellum Port	traiture. Nation	al Society of the
10 GEOGRAPHIC ACREAGE OF NOMINATE UTM REFERENCES	CAL DATA	ones			
A 1 6 7 4 3 ZONE EASTING C 1 VERBAL BOUNDAR	NORTHING	9,3,0	B ZONE EA	STING NOR	THING
VERBAL BOUNDAR	DESCRIPTION			y.	
2 2		100			
LIST ALL STAT	ES AND COUNTIES FO	R PROPERTIES (OVERLAPPING :	STATE OR COUNTY BO	DUNDARIES
STATE		CODE	OUNTY		CODE
STATE		CODE	COUNTY		CODE
11 FORM PREPA	RED BY				
Ethel Gaitskill, Own			<u> </u>	DATE	
Ethel Gaitskill, Own	ner; Daniel Kidd, /Kentucky Her		<u> </u>	DATE August 197	
Ethel Gaitskill, Own ORGANIZATION STREET & NUMBER	/Kentucky Her	ritage Comm	<u> </u>	DATE	7
Ethel Gaitskill, Own		ritage Comm	<u> </u>	DATE August 197 TELEPHONE	7
Ethel Gaitskill, Own ORGANIZATION STREET & NUMBER Box 279 CITY OR TOWN	/Kentucky Her /104 Bridge S /Frankfort	ritage Comm treet	ission	August 197 TELEPHONE (502) 564 STATE Kentucky	-3741
STREET & NUMBER BOX 279 CITY OR TOWN Paris 12 STATE HISTO	/Kentucky Her /104 Bridge S /Frankfort	ritage Comm treet VATION C	ission OFFICER (August 197 TELEPHONE (502) 564 STATE Kentucky	-3741
STREET & NUMBER BOX 279 CITY OR TOWN Paris 12 STATE HISTO	/Kentucky Her /104 Bridge S /Frankfort ORIC PRESER	ritage Comm treet VATION C	FFICER (August 197 TELEPHONE (502) 564 STATE Kentucky	-3741
STREET & NUMBER BOX 279 CITY OR TOWN Paris 12 STATE HISTO NATIONA As the designated State Hereby nominate this procedures see	/Kentucky Her /104 Bridge S /Frankfort ORIC PRESER HE EVALUATED SIGNIFIL Listoric Preservation Offinerty for inclusion in the	VATION CONTROL STATE icer for the National Registark Service.	PFFICER (PROPERTY WI	August 197 TELEPHONE (502) 564 STATE Kentucky CERTIFICATION THIN THE STATE IS: LOCAL Envation Act of 1966 (P	ON ublic Law 89-665), I
STREET & NUMBER BOX 279 CITY OR TOWN Paris 12 STATE HISTO NATIONA As the designated State Hereby nominate this procedures see STATE HISTORIC PRESERV	/Kentucky Her /I04 Bridge S /Frankfort ORIC PRESER HE EVALUATED SIGNIFIL Historic Preservation Officerty for inclusion in the offorth by the National Foundation of the National Foun	VATION CONTROL STATE icer for the National Registrate Service.	PFFICER (PROPERTY WI	August 197 TELEPHONE (502) 564 STATE Kentucky CERTIFICATION THIN THE STATE IS: LOCAL Privation Act of 1966 (Period in the state is the state is the state is the state in the state is the state in the	ON ublic Law 89-665), I
STREET & NUMBER BOX 279 CITY OR TOWN Paris 12 STATE HISTO NATIONA As the designated State Hereby nominate this procedures see STATE HISTORIC PRESERV TITLE State Historic FOR NPS USE ONLY	/Kentucky Her /104 Bridge S /Frankfort ORIC PRESER HE EVALUATED SIGNIFIL Historic Preservation Officerty for inclusion in the officerth by the National F	Titage Comm treet VATION C FICANCE OF THIS STATE icer for the Nation e National Regis Park Service. E Officer	PFICER (FROPERTY WI	TELEPHONE (502) 564 STATE Kentucky CERTIFICATION THIN THE STATE IS: LOCAL Privation Act of 1966 (Privation Act of 1966 (Privation Act of 1966) That it has been evaluated to the private of the private o	ON ublic Law 89-665), I ed according to the
STREET & NUMBER BOX 279 CITY OR TOWN Paris 12 STATE HISTO NATIONA As the designated State Hereby nominate this procedures see STATE HISTORIC PRESERV TITLE State Historic FOR NPS USE ONLY	/Kentucky Her /104 Bridge S /Frankfort ORIC PRESER HE EVALUATED SIGNIFIL Historic Preservation Officerty for inclusion in the forth by the National Fortic Preservation Oric Preservation	Titage Comm treet VATION C FICANCE OF THIS STATE icer for the Nation e National Regis Park Service. E Officer	PFICER (FROPERTY WI	TELEPHONE (502) 564 STATE Kentucky CERTIFICATION THIN THE STATE IS: LOCAL Privation Act of 1966 (Privation Act of 1966 (Privation Act of 1966) That it has been evaluated to the private of the private o	ON ublic Law 89-665), I

9 MAJOR BIBLIOGRAPHICAL REFERENCES

UNITED STATES DEPARTMENT OF THE INTERIOR NATIONAL PARK SERVICE

NATIONAL REGISTER OF HISTORIC PLACES INVENTORY -- NOMINATION FORM

FOR NPS USE ONLY

RECEIVED

7

OCT 31 1977

DATE ENTERED

AUG 2 1978

Loudoun Hall (Grimes House)

CONTINUATION SHEET

ITEM NUMBER

PAGE 2

and there are high baseboards, two-panelled doors, and shouldered architraves around doors and windows in the frame section (see photos 5 and 8).

Mantels in the earlier brick portion are Federal and are treated with incised work (see photo 9). Also retained here are original baseboards, wooden ceiling cornices, reeded door and window reveals, and six-panelled doors.

Much of the ash flooring in both sections has survived, and among the most fascinating of all original items is the wallpaper in the central hall (see photo 6). Executed in the "trompe l'oeil" fashion, its design consists of marbelized Ionic columns set among marbelized sections bordered by typically Greek "moldings." The "columns" support a denticulated "frieze" that continues around the entire hall (see photo 5).

Arranged in a row behind the house are seven outbuildings erected in 1909. The L & N Railway secured a right-of-way through the farm in 1883 and their tracks extend from the front to the back of the property, running within 150 feet behind the house. Also located near Loudoun Hall is a family cemetery where many members of the Grimes family, continuous occupants of the house, are buried.

UNITED STATES DEPARTMENT OF THE INTERIOR NATIONAL PARK SERVICE

NATIONAL REGISTER OF HISTORIC PLACES INVENTORY -- NOMINATION FORM

programme of the second	eren en en en en en en en en en		authorise and a single and	
FOR NPS	USE ONLY			
- 142 A				
RECEIVE	0 21	N 121	Q7 Q	a beautiful
			<i>,,,</i> ,,,,,,,,,,,,,,,,,,,,,,,,,,,,,,,,,	for Par
DATE EN	Tenen	711	G 2 19	70
DAILEN	TEMEN	THE AU	12 6 IV	O

LOUDON HALL CONTINUATION SHEET

ITEM NUMBER

PAGE

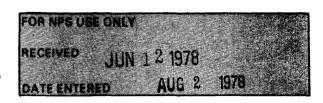
Page 2, Paragraph 4, Line 1:

This sentence shold be corrected to read:

Arranged in a row behind the house are five outbuildings erected in 1909.

UNITED STATES DEPARTMENT OF THE INTERIOR NATIONAL PARK SERVICE

NATIONAL REGISTER OF HISTORIC PLACES INVENTORY -- NOMINATION FORM



LOUDON HALL

CONTINUATION SHEET

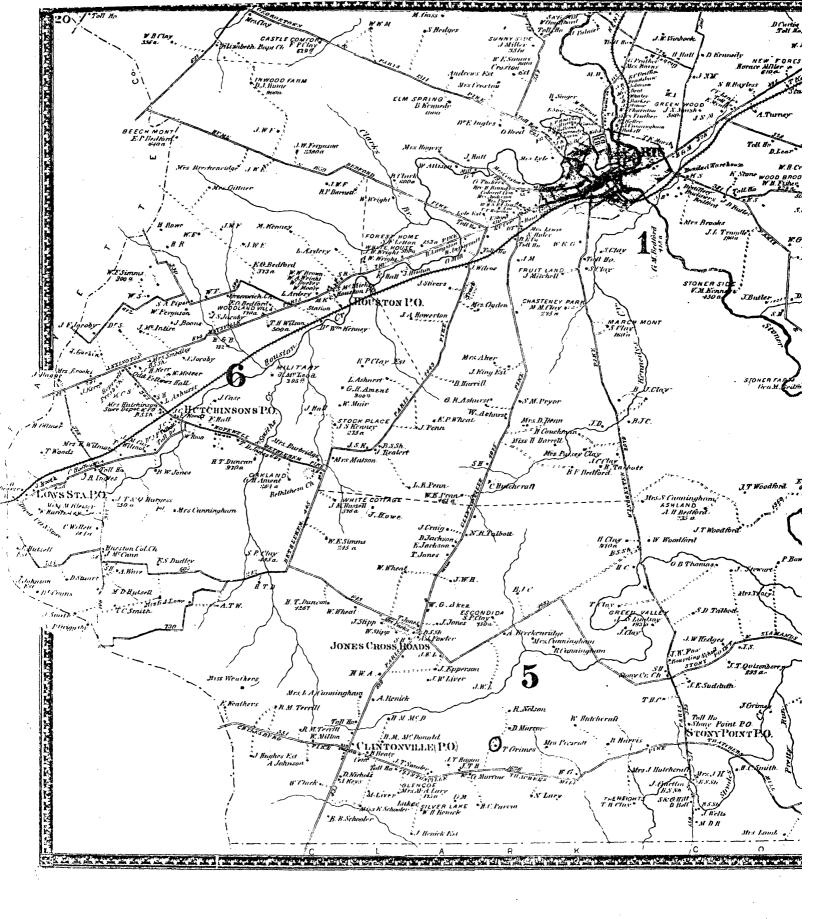
ITEM NUMBER

10

PAGE

Verbal Boundary Description

The nominated acreage includes the main residence, five outbuildings and the family cemetery. The driveway in front of the main residence serves as the southern boundary, and a line running west of the Louisville and Nashville Railroad tracks serves as the eastern boundary - the railroad tracks not being part of the nominated property.



Loudoun Hall
Paris
Bourbon County
Kentucky

AUG 2 1976

Atlas of Bourbon, Clark, Fayette,

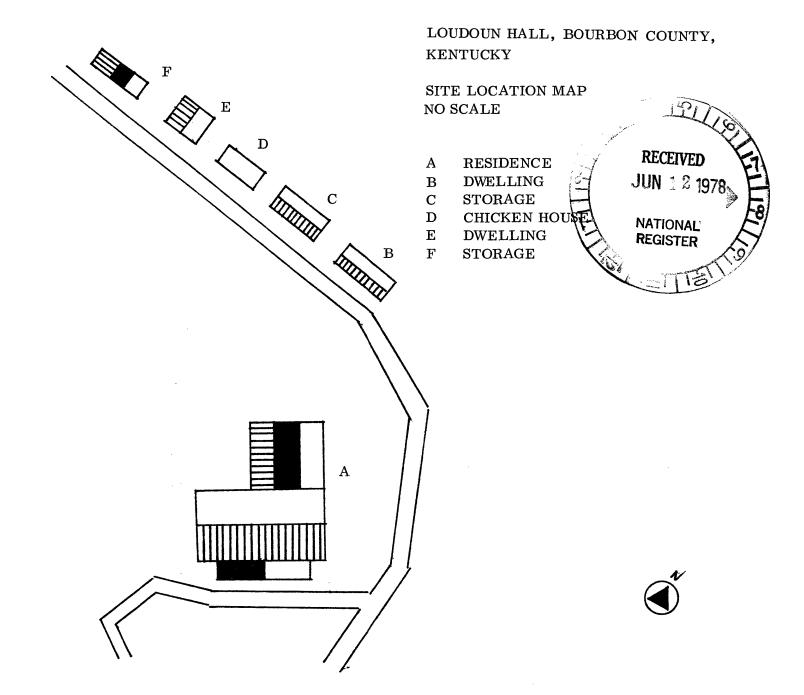
Jessamine and Woodford Counties,

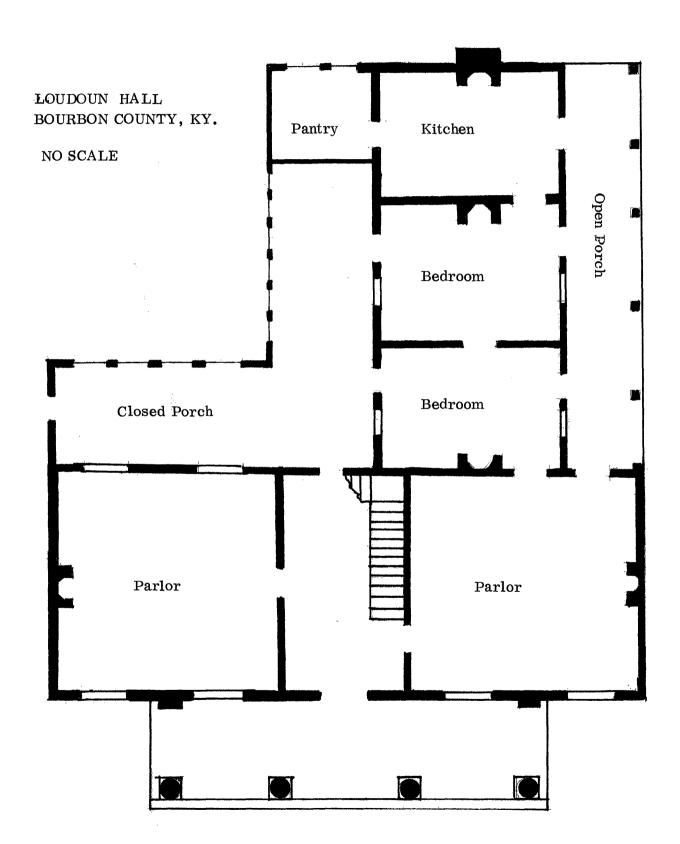
Kentucky. Philadelphia: D. B.

Beers and J. Lanagan, 1877.

Map 2. The Grimes house is circled in red.

OCT 31 1977





Loudoun Hall
Paris

Bourbon County
Kentucky

AUG 2 1978

AUG 2 1978

Daniel Kidd Sketch Map No Scale, August 1977 Map 3. First-floor plan.

> gi ing a shiking

the growth

 $\bar{\xi}_{i}^{(s)}$

, å

5 - - -

PH0508250

UNITED STATES DEPARTMENT OF THE INTERIOR NATIONAL PARK SERVICE

FOR NPS USE ONLY

RECEIVED

OCT 31 1977

DATE ENTERED

AUG 2 1978

Kentucky

DATA SHEET

NATIONAL REGISTER OF HISTORIC PLACES INVENTORY -- NOMINATION FORM

Frankfort

HAVENTONT NOMINATION	r ORIVI	ENIERED AVA	2 1010
SEE INSTRUCTIONS IN <i>HOW T</i> TYPE ALL ENTRIES 0	O COMPLETE NATIONA COMPLETE APPLICABL	AL REGISTER FORMS LE SECTIONS	S
1 NAME			
HISTORIC			
Loudoun Hall (Grimes House)			
AND/OR COMMON Same			
2 LOCATION STREET & NUMBER	1. KY 956	•	•
R. F. D. #5, Box 279		NOT FOR PUBLICATION CONGRESSIONAL DISTR	RICT
Paris /	VICINITY OF	06	1101
STATE Kentucky	CODE 021	COUNTY Bourbon	CODE 017
3 CLASSIFICATION	V		
		•	
CATEGORY OWNERSHIP	STATUS	PRES	ENT USE
DISTRICTPUBLIC	XOCCUPIED	AGRICULTURE	MUSEUM
XBUILDING(S) X PRIVATE	UNOCCUPIED	COMMERCIAL	PARK
STRUCTUREBOTH	WORK IN PROGRESS	EDUCATIONAL	XPRIVATE RESIDENCE
_SITE PUBLIC ACQUISITION	ACCESSIBLE	ENTERTAINMENT	,—RELIGIOUS
OBJECTIN PROCESS	YES: RESTRICTED	GOVERNMENT	SCIENTIFIC
BEING CONSIDERED	YES: UNRESTRICTED	INDUSTRIAL	TRANSPORTATION
	XNO	MILITARY	OTHER:
4 OWNER OF PROPERTY			
NAME			
Mr. T. H. Gaitskill, Executor	r of Ethel T. Gaitsk	ill Estate	
STREET & NUMBER			
555 North Broadway	<u> </u>	STATE	
Lexington	VICINITY OF	Kentuck	v
5 LOCATION OF LEGAL DESCR	IPTION		*
COURTHOUSE			
REGISTRY OF DEEDS, ETC. Bourbon County Co	ourthouse		
STREET & NUMBER			
Main Street		···	
city, town Paris		state Kentuck	y `
6 REPRESENTATION IN EXIST	ING SURVEYS		
TITLE	nio deni ili		
Survey of Historic Sites in Ken	tucky		
DATE DATE			
1971	FEDERAL XS	STATECOUNTYLOCAL	
DEPOSITORY FOR SURVEY RECORDS Kentucky Heritage Co	nmiggion		
CITY, TOWN	,IIIII19910II	STATE	



CONDITION

CHECK ONE

CHECK ONE

__EXCELLENT

__DETERIORATED

XUNALTERED __ALTERED

X ORIGINAL SITE

__GOOD XFAIR __RUINS

__MOVED DATE_

DESCRIBE THE PRESENT AND ORIGINAL (IF KNOWN) PHYSICAL APPEARANCE

Loudoun Hall is located 2/5 mile north of Kentucky Highway 956 near the small community of Austerlitz. Characterized by its undulating landscape, the surrounding area is noted for its fertility, and since its initial erection the house has been the residence for a productive farm.

The first phase erected was a one-story, five-bay section of brick, built ca. 1812 (see photo 2). Facing south and originally consisting of four rooms, this portion's windows are sash with nine-over-nine panes. There are six doors (three on north and south each) which have three-pane transoms above, and all openings are treated with beaded moldings. A single garret window (now filled) is on the east wall where an exterior chimney graduates, as do all others, to rather modest dimensions.

In 1850, alterations occurred that involved the dismantling of one room, the addition of full-length porches on north and south, and an elevation of the roof. At this time, a two-story, five-bay Greek Revival block was attached to the west, transforming the brick section into an ell. A pedimented colossal portico envelops the central three bays of the main facade (see photo 1), and the windows are sash with six-over-six panes. This block is of frame construction and has an interior chimney on the north and south. The portico's four Doric columns are of brick coated with plaster and there are, in addition, two clapboarded pilasters.

The centered entrance is enhanced by a frontispiece with a transom, dentils, pilasters, and attenuated columns (see photo 3), and the portico's ceiling is enlivened with coffers (see photo 4). A plain entablature adorns the main facade, and the frame block rests on a stone foundation.

The original layout of the 1850 section featured two large rooms with a central hall on both floors. During a 1909 remodeling, one bedroom on the second floor was diminished in size, allowing space for the installation of a bathroom. During the same remodeling, a closed stairway leading from the south parlor to a room above was removed, and an L-shaped porch serving both sections was enclosed, with a portion being transformed into a pantry.

The stairway in the central hall has decorative stringers and a simple newel and balusters of cherry (see photo 6). Both parlors have a modest Greek Revival mantel (see photo 7),

100 1 1 1 2

8 SIGNIFICANCE

	PERIOD	AR			
	PREHISTORIC	ARCHEOLOGY-PREHISTORIC	COMMUNITY PLANNING	LANDSCAPE ARCHITECTURE	RELIGION
î	1400-1499	ARCHEOLOGY-HISTORIC	CONSERVATION	LAW	SCIENCE
	1500-1599	X AGRICULTURE	ECONOMICS	LITERATURE	SCULPTURE
	1600-1699	X.ARCHITECTURE	EDUCATION	MILITARY	SOCIAL/HUMANITARIAN
	1700-1799	ART	ENGINEERING	MUSIC	THEATER
	X 1800-1899	COMMERCE	EXPLORATION/SETTLEMENT	PHILOSOPHY	TRANSPORTATION
	1900-	COMMUNICATIONS	INDUSTRY	POLITICS/GOVERNMENT	OTHER (SPECIFY)
			INVENTION		

SPECIFIC DATES Greek Revival -1850 Federal brick -1812

BUILDER/ARCHITECT

STATEMENT OF SIGNIFICANCE

Loudoun Hall, located in the southern portion of Bourbon County, dates to 1812 with a major Greek Revival block added in 1850. The original house was constructed by Sylvester Grimes and the addition by his son, John. Both Grimes were prominent farmers and producers of short-horned cattle. Loudoun Hall, which is an interesting combination of the Federal and Greek Revival styles, remains in the Grimes family at the present time.

Fortunately, the Federal portion, with its chair-railing and decoratively incised mantels, has been left much as it was built. One room of this section was dismantled, porches have been added, and the roof has been elevated, but the original character manages to prevail. The 1850 Greek Revival block is a well preserved example of this style's rural form-decorative detail is minimal, but a sense of the monumental is achieved through use of a classic order. Since the turn-of-the-century remodeling, changes have been almost negligible; and alterations occurring then were not detrimental. In short, Loudoun Hall preserves the flavor of a substantial farmhouse in an acknowledged leading agricultural region.

In 1798 Nicholas Grimes and his wife and seven children left their home in Loudoun County, Virginia, and moved to Kentucky. In the middle of the journey Nicholas died of appendicitis, but the family continued their trip. When the family reached their land in Bourbon County, they built a two-story log house (which survived until 1925 when it was destroyed by fire). Shortly afterwards, Sylvester, a son of Nicholas, constructed a four-room brick house in the Federal style, near the log house. In 1850, Sylvester's son, John, added the five-bay, two-story frame Greek Revival block to the west, making the brick section an ell.

Bourbon County, established in 1785, is located in the Bluegrass region of the state and is composed of fertile soil based on limestone. Because of the rich land, the lush grass, and the many streams which flow through the county, it was an ideal place for farming and raising livestock. The Grimes family were farmers and producers of livestock, specializing in short-horned cattle. They originally owned 750 acres, 350 acres of which are still owned and farmed by the descendants of the Grimes Family.

Chicago: O. L. Whitley, Mrs. Wad	Baskin and Co.	, 1882. ntucky Ante-	Bellum Port	traiture. Nation	al Society of the
10 GEOGRAPHIC ACREAGE OF NOMINATE UTM REFERENCES	CAL DATA	ones			
A 1 6 7 4 3 ZONE EASTING C 1 VERBAL BOUNDAR	NORTHING	9,3,0	B ZONE EA	STING NOR	THING
VERBAL BOUNDAR	DESCRIPTION			y.	
2 2		100			
LIST ALL STAT	ES AND COUNTIES FO	R PROPERTIES (OVERLAPPING :	STATE OR COUNTY BO	DUNDARIES
STATE		CODE	OUNTY		CODE
STATE		CODE	COUNTY		CODE
11 FORM PREPA	RED BY				
Ethel Gaitskill, Own			<u> </u>	DATE	
Ethel Gaitskill, Own	ner; Daniel Kidd, /Kentucky Her		<u> </u>	DATE August 197	
Ethel Gaitskill, Own ORGANIZATION STREET & NUMBER	/Kentucky Her	ritage Comm	<u> </u>	DATE	7
Ethel Gaitskill, Own		ritage Comm	<u> </u>	DATE August 197 TELEPHONE	7
Ethel Gaitskill, Own ORGANIZATION STREET & NUMBER Box 279 CITY OR TOWN	/Kentucky Her /104 Bridge S /Frankfort	ritage Comm treet	ission	August 197 TELEPHONE (502) 564 STATE Kentucky	-3741
STREET & NUMBER BOX 279 CITY OR TOWN Paris 12 STATE HISTO	/Kentucky Her /104 Bridge S /Frankfort	ritage Comm treet VATION C	ission OFFICER (August 197 TELEPHONE (502) 564 STATE Kentucky	-3741
STREET & NUMBER BOX 279 CITY OR TOWN Paris 12 STATE HISTO	/Kentucky Her /104 Bridge S /Frankfort ORIC PRESER	ritage Comm treet VATION C	FFICER (August 197 TELEPHONE (502) 564 STATE Kentucky	-3741
STREET & NUMBER BOX 279 CITY OR TOWN Paris 12 STATE HISTO NATIONA As the designated State Hereby nominate this procedures see	/Kentucky Her /104 Bridge S /Frankfort ORIC PRESER HE EVALUATED SIGNIFIL Listoric Preservation Offinerty for inclusion in the	VATION CONTROL STATE icer for the National Registark Service.	PFFICER (PROPERTY WI	August 197 TELEPHONE (502) 564 STATE Kentucky CERTIFICATION THIN THE STATE IS: LOCAL Envation Act of 1966 (P	ON ublic Law 89-665), I
STREET & NUMBER BOX 279 CITY OR TOWN Paris 12 STATE HISTO NATIONA As the designated State Hereby nominate this procedures see STATE HISTORIC PRESERV	/Kentucky Her /I04 Bridge S /Frankfort ORIC PRESER HE EVALUATED SIGNIFIL Historic Preservation Officerty for inclusion in the offorth by the National Foundation of the National Foun	VATION CONTROL STATE icer for the National Registrate Service.	PFFICER (PROPERTY WI	August 197 TELEPHONE (502) 564 STATE Kentucky CERTIFICATION THIN THE STATE IS: LOCAL Privation Act of 1966 (Period in the state is the state is the state is the state in the state is the state in the	ON ublic Law 89-665), I
STREET & NUMBER BOX 279 CITY OR TOWN Paris 12 STATE HISTO NATIONA As the designated State Hereby nominate this procedures see STATE HISTORIC PRESERV TITLE State Historic FOR NPS USE ONLY	/Kentucky Her /104 Bridge S /Frankfort ORIC PRESER HE EVALUATED SIGNIFIL Historic Preservation Officerty for inclusion in the officerth by the National F	Titage Comm treet VATION C FICANCE OF THIS STATE icer for the Nation e National Regis Park Service. E Officer	PFICER (FROPERTY WI	TELEPHONE (502) 564 STATE Kentucky CERTIFICATION THIN THE STATE IS: LOCAL Privation Act of 1966 (Privation Act of 1966 (Privation Act of 1966) That it has been evaluated to the private of the private o	ON ublic Law 89-665), I ed according to the
STREET & NUMBER BOX 279 CITY OR TOWN Paris 12 STATE HISTO NATIONA As the designated State Hereby nominate this procedures see STATE HISTORIC PRESERV TITLE State Historic FOR NPS USE ONLY	/Kentucky Her /104 Bridge S /Frankfort ORIC PRESER HE EVALUATED SIGNIFIL Historic Preservation Officerty for inclusion in the forth by the National Fortic Preservation Oric Preservation	Titage Comm treet VATION C FICANCE OF THIS STATE icer for the Nation e National Regis Park Service. E Officer	PFICER (FROPERTY WI	TELEPHONE (502) 564 STATE Kentucky CERTIFICATION THIN THE STATE IS: LOCAL Privation Act of 1966 (Privation Act of 1966 (Privation Act of 1966) That it has been evaluated to the private of the private o	ON ublic Law 89-665), I

9 MAJOR BIBLIOGRAPHICAL REFERENCES

UNITED STATES DEPARTMENT OF THE INTERIOR NATIONAL PARK SERVICE

NATIONAL REGISTER OF HISTORIC PLACES INVENTORY -- NOMINATION FORM

FOR NPS USE ONLY

RECEIVED

7

OCT 31 1977

DATE ENTERED

AUG 2 1978

Loudoun Hall (Grimes House)

CONTINUATION SHEET

ITEM NUMBER

PAGE 2

and there are high baseboards, two-panelled doors, and shouldered architraves around doors and windows in the frame section (see photos 5 and 8).

Mantels in the earlier brick portion are Federal and are treated with incised work (see photo 9). Also retained here are original baseboards, wooden ceiling cornices, reeded door and window reveals, and six-panelled doors.

Much of the ash flooring in both sections has survived, and among the most fascinating of all original items is the wallpaper in the central hall (see photo 6). Executed in the "trompe l'oeil" fashion, its design consists of marbelized Ionic columns set among marbelized sections bordered by typically Greek "moldings." The "columns" support a denticulated "frieze" that continues around the entire hall (see photo 5).

Arranged in a row behind the house are seven outbuildings erected in 1909. The L & N Railway secured a right-of-way through the farm in 1883 and their tracks extend from the front to the back of the property, running within 150 feet behind the house. Also located near Loudoun Hall is a family cemetery where many members of the Grimes family, continuous occupants of the house, are buried.

UNITED STATES DEPARTMENT OF THE INTERIOR NATIONAL PARK SERVICE

NATIONAL REGISTER OF HISTORIC PLACES INVENTORY -- NOMINATION FORM

programme of the second	eren en en en en en en en en en		authorise and a single and	
FOR NPS	USE ONLY			
- 142 A				
RECEIVE	0 21	N 121	Q7 Q	a beautiful
			<i>,,,</i> ,,,,,,,,,,,,,,,,,,,,,,,,,,,,,,,,,	for Par
DATE EN	Tenen	711	G 2 19	70
DAILEN	TEMEN	THE AU	12 6 IV	O

LOUDON HALL CONTINUATION SHEET

ITEM NUMBER

PAGE

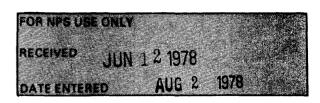
Page 2, Paragraph 4, Line 1:

This sentence shold be corrected to read:

Arranged in a row behind the house are five outbuildings erected in 1909.

UNITED STATES DEPARTMENT OF THE INTERIOR NATIONAL PARK SERVICE

NATIONAL REGISTER OF HISTORIC PLACES INVENTORY -- NOMINATION FORM



LOUDON HALL

CONTINUATION SHEET


ITEM NUMBER

10

PAGE

Verbal Boundary Description

The nominated acreage includes the main residence, five outbuildings and the family cemetery. The driveway in front of the main residence serves as the southern boundary, and a line running west of the Louisville and Nashville Railroad tracks serves as the eastern boundary - the railroad tracks not being part of the nominated property.



Loudoun Hall
Paris
Bourbon County
Kentucky

AUG 2 1976

Atlas of Bourbon, Clark, Fayette,


Jessamine and Woodford Counties,


Kentucky. Philadelphia: D. B.

Beers and J. Lanagan, 1877.

Map 2. The Grimes house is circled in red.

OCT 31 1977





Loudoun Hall
Paris

Bourbon County
Kentucky

AUG 2 1978

AUG 2 1978

Daniel Kidd Sketch Map No Scale, August 1977 Map 3. First-floor plan.

> gi ing a shiking

the growth

 $\bar{\xi}_{i}^{(s)}$

, å

5 - - -