**United States Department of the Interior National Park Service** 

# National Register of Historic Places Inventory—Nomination Form

received FEB 1 6 1982
date entered
MAR 2 2 1982

See instructions in *How to Complete National Register Forms*Type all entries—complete applicable sections

1. Nam	<u>le                                    </u>			<del></del>				<del></del>
historic	Moon-Domini	ck House						
and/or common	Old Tin Hous	se						
2. Loca	ation /	18 of (	Mann	, 1 C. s.	<u>-</u>			
street & number	Newberry Coun	ty Road 48, ap	proximate	ly 2.5 miles	-	not	for publicat	ion
city, town	Chappells 📈		cinity of	-engressional	dictrict	Ğ	red.	
state Sou	uth Carolina	<b>code</b> 045	county	Newberry			code 0	71
3. Clas	sification							<del></del>
Category  districtX building(s) structure site object	Ownership public private both Public Acquisitio N/A in process N/A being consider	n Accessibl	upied n progress le estricted	Present Use agricultu commerce educatio entertain governm industria military	re cial nal ment ent		museum park private resi religious scientific transportati other: Va	
4. Own	er of Pro	perty						
name	L. David Wi	cker						
street & number	144 Wildwood	d Estates						
city, town	Greenwood	vi	cinity of		state	South	Carolina	29646
5. Loca	ation of L	egal Des	cripti	on				
	stry of deeds, etc.	Newberry Cou		<del></del>				
street & number		1226 College	e Street			-		
city, town		Newberry		<del></del>	etate	South	Carolina	29108
	resentation	<del></del>	stina	Surveys	State	304611	001011110	23100
Invento	ory of Historic in South Carol		<u></u>	perty been deterr	nined e	eligible?	yes	_X_ no
date 1981				federal	_X st	ate	_ county	local
depository for su	urvey records South	n Carolina Depa	artment o	f Archives an	d His	tory		
	Columbia						Carolina	29211
city, town					State			

# Condition — excellent — good — ruins — X fair — unexposed Check one — value one — unaltered — moved date — moved date

#### Describe the present and original (if known) physical appearance

7. Description

The Moon-Dominick House is a two-and-one-half-story, frame farmhouse in rural Newberry County. The house, which was probably built ca. 1820 as a residence for Dr. Peter Moon, is a representative central-hall farmhouse with distinctive Federal style architectural features.

The Moon-Dominick House is of heavy-timber braced-frame construction with a high brick basement and a gable roof. The facade (south elevation) of the house is five bays wide with a central door and six-over-nine window sash. A distinctive modillion block cornice lines the eaves. The original beaded weatherboard has been replaced on most of the house with shiplap siding, owing to the deterioration of the weatherboard. A one-story porch originally sheltered the doorway; this porch was removed ca. 1900 when a two-story wing was added to the front of the house. This wing was removed in 1980. The porch is to be rebuilt with the structural evidence remaining, including the surviving turned porch posts, as a guide.

The left (west) elevation of the house has a massive double shouldered brick chimney with Flemish bond brickwork. Single six-over-nine windows are on each side of the chimney on the first and second stories; two small four-over-four windows flank the chimney at the attic level. The right (east) elevation has a similar chimney and similar fenestration. A door to the left of the chimney on the east elevation allows access to the basement. A one-story, gable roofed wing extends the east elevation towards the north. There is a one-story porch along the east side of this wing. The original beaded weatherboard is intact to the left of the chimney on this elevation of the house.

The rear (north) elevation of the Moon-Dominick House has a large gabled wing, which included a massive chimney on its left side. The chimney was removed in 1980-1981 because its bricks were crumbling. This wing apparently dates from ca. 1850. A one-story porch spanned the remainder of this elevation. This porch had undergone many alterations prior to its removal in 1980-1981. A two-story, frame addition now stands at the right side of the rear elevation. This addition contains bathrooms on both floors. The addition is sheathed in shiplap siding and repeats the modillion block cornice of the original house.

The roof of the Moon-Dominick House was originally standing seam metal. This has been replaced with composition shingle.

The basement of the Moon-Dominick House has a dirt floor, brick walls, and a large fireplace in the eastern chimney. Several windows in the brick walls have wooden muntins, but no glass. The basement shows the hewn sills and joists of the first floor and the wooden pegs and wrought nails that hold the framing together.

<u>Interior</u>: The first floor of the house has a central hall, with a single-run staircase at its right side, and single square rooms to left and right. The floors are wide board. The wainscoting of the hall and main rooms, as well as the doors, feature painted graining. The walls above the wainscoting and the ceilings are plaster, which is applied over split lathing. A plaster relief depicting an eagle and an urn is over the doorway to the left (western) room. The original mantels to these two rooms were removed in the early twentieth century and replaced with simple wooden mantels.

#### Continued

#### 8. Significance

Period prehistoric 1400–1499 1500–1599 1600–1699 1700–1799 X 1800–1899 1900–	Areas of Significance—C archeology-prehistoric agricultureX architecture art commerce communications	community planning conservation economics education engineering exploration/settlement	landscape architecture law literature military music philosophy politics/government	religion science sculpture social/ humanitarian theater transportation X other (specify)
Specific dates	ca. 1820	Builder/Architect unknow	wn	<u> </u>

#### Statement of Significance (in one paragraph)

Located on a rural stretch of County Road 48 in Newberry County, South Carolina, the Moon-Dominick House, which is believed to have been built ca. 1820, is significant for its distinctive Federal style architectural features. It is important as well for its association with its reported builder, Dr. Peter Moon, and his wife, Susan Satterwhite Moon, both members of locally prominent families. Dr. Moon, a successful planter as well as a physician, was a leader in civic, political, and religious affairs.

Additional Information: Known locally as the "Tin House" because it reputedly had the first metal roof in Newberry County, the Moon-Dominick House was probably built for Dr. Peter Moon and his wife, Susan Satterwhite, just prior to 1820. The lot was part of a grant to Susan's father in 1808 and was a portion of her inheritance in 1817. Both the Moon and Satterwhite families played large roles in the development of the Chappells area. Susan's father and grandfather, John Satterwhite, Jr. and John Satterwhite, Sr., were involved in state Revolutionary War activities. Rev. Meredith Moon, Dr. Moon's father, was one of the first physicians in the area as well as being active in the establishment of the early free schools and Moon's Meeting House, one of the first Methodist Churches in the county.

Although Dr. Peter Moon was trained as a physician and did practice for some thirty years, his main occupation was planting.<sup>4</sup> Census records indicate that in 1850 he owned eighty-eight slaves, suggesting that he was very successful in this endeavor.<sup>5</sup> In addition, he served as a member of the South Carolina House of Representatives (1826-28), on the Committee to develop the Louisville, Cincinnati and Charleston Railroad (1836-46), as a commissioner of roads (1843), as a delegate to the state convention of the Southern Rights Association (1851), and was active in the effort to incorporate Crossroads Baptist Church (1854).6

Architecture: Architecturally, the Moon-Dominick House is unique in Newberry County as an example of a typical upcountry frame house accented by an admirable local attempt to follow the Federal vogue in interior and exterior ornamentation. Finely wrought exterior details such as the beading on the original weatherboards, block modillions under the eaves, an engaged column to the left of the symmetrically placed doorway as well as plastered interior walls and ceilings above feathergrained wainscoting of wide single width panels distinguish the structure from the typical frame houses of the area. Perhaps the most outstanding Federally inspired elements in the house are the molded plaster cornices and ceiling medallions in the second floor hallway and left room; the delicate Federal mantels, marbelized woodwork mantel surrounds, polychromatic six-paneled door, vaulted plaster ceilings in the third floor rooms; and a plaster eagle flanking an urn in relief above the door of the first floor left front room.

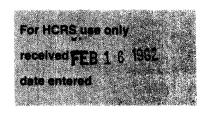
9. Major Bibliographical Reference
------------------------------------

See Continuation Sheet

UMT Reference	ominated property chappells ces	1.83 , S.C.		Quadrangle scale 1:2400	10
	12 12 10 10 13	786912	В		
Zone Ea	sting N	orthing	Zone D	Easting Northing	<u>.</u>
own as the inch = 330 cluding the	red line on t feet. This adjacent woo	boundary include	Newberry Cour es the house a	ry of the Moon-Dominick House ty Tax Map #54, drawn at the and its immediate environment	scale o
state		code	county	code	
state		code	county	code	
11. Fo	orm Prep	ared By			
name/title		Suzanne Pickens	Wylie	Chris Kolbe, Nancy Fox Central Midlands Regional	Planning
organization	Archives and 1430 Senate	Street		Council date December 29, 1981	
		Box 11,669		telephone (803) 758-5816	
street & numb	er Post Uffice				
	Columbia			state South Carolina 29211	
city or town	Columbia	oric Pres	ervation	State South Carolina 29211  Officer Certificat	tion
	Columbia tate Hist	oric Presons property within the			tion
The evaluated  As the designates of the designat	Columbia  Late Hist  I significance of this  national  ated State Historic nominate this prop he criteria and proc	s property within the second servation Officer to serty for inclusion in the second sec	state is: X_local for the National His he National Regist	Officer Certificat  Storic Preservation Act of 1966 (Public Ler and certify that it has been evaluated	.aw 89–
The evaluated  As the designa 665), I hereby according to t  State Historic Charles	Columbia  Late Hist  significance of this  national  ated State Historic nominate this prophe criteria and processor.  Preservation Office  Lee	s property within the second servation Officer to serty for inclusion in the second sec	state is: X_local for the National His he National Regist	Officer Certificat  Storic Preservation Act of 1966 (Public Ler and certify that it has been evaluated	.aw 89–
City or town  12. S1  The evaluated  As the designa 665), I hereby according to the State Historic  Charles I the State For NPS using the state of t	Columbia  Late Hist  significance of this  national  ated State Historic nominate this prop he criteria and proc  Preservation Office  Lee Historic Prese	s property within the second state  Preservation Officer of the second s	state is:  _X_local  for the National His he National Regist he Natlonal Park S	Officer Certifical  storic Preservation Act of 1966 (Public Ler and certify that it has been evaluated service.  Luc (2) (29/8)  date	.aw 89–

### United States Department of the Interior Heritage Conservation and Recreation Service

### National Register of Historic Places Inventory—Nomination Form



Continuation sheet

Item number

7

Page

1

The second floor repeats the plan of the first floor. The west room on the second floor retains its original mantelpiece, which features three carved sunbursts set in panels. The ceiling of this room features a plaster relief with a central rosette surrounded by a rectangle-within-a-diamond. A plaster garland circumscribes the rosette within the rectangle. This room also has the grained wainscoting found on the first floor. Another plaster relief, a rosette within a circle with a vine twined around the circle, is in the hallway. The east room on the second floor also retains its original mantel.

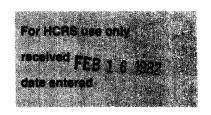
The third floor of the house, beneath the rafters, has a small room with a vaulted plaster ceiling on the left (west) side and a similar room with a flat plaster ceiling on the right. These rooms do not have fireplaces.

The Moon-Dominick House has undergone many changes. In addition to the changes described above, the brick basement walls had undergone considerable deterioration; many of the basement bricks were crumbling by 1980. The basement walls have been strengthened with concrete block piers, where necessary, to maintain adequate support for the house. The house is currently undergoing renovation by its owner, Mr. David Wicker.

<u>Surroundings</u>: The Moon-Dominick House is located in a rural setting. The nominated property includes a mobile home, which is situated behind the house.

### United States Department of the Interior Heritage Conservation and Recreation Service

## National Register of Historic Places Inventory—Nomination Form



Continuation sheet

Item number

9

**Page** 

7

Columbia, South Carolina. Department of Archives and History. Revolutionary Audited Accounts. #AA6772. Roll 130, microfilm.

Columbia, South Carolina. Department of Archives and History. State Grants. Vol. 54.

Columbia, South Carolina. Department of Archives and History. State Plats. Vol. 41.

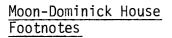
Garlington, Albert Christopher, Newberry, S.C. Interview, 6 March 1979.

Hentz, Mrs. Nancy Dominick. Moon-Dominick House, Newberry County, S.C. Interview, May 1978.

Mills, Robert, ed. Atlas of the State of South Carolina, 1825.

Newberry, South Carolina. Newberry County Clerk of Court Office. Deed Book II.

Pope, Thomas H. <u>History of Newberry County, South Carolina, 1749-1860</u>. Vol. 1. Columbia, S.C.: University of South Carolina Press, 1978.





Interview with Mrs. Nancy Dominick Hentz, recent occupant of the house and great granddaughter of John Simpson Dominick, who acquired the house in 1898, May 1978, and interview with Albert Christopher Garlington, grandson of Brigadier General (CSA) and Mrs. (Sallie Moon) A. C. Garlington, who lived in the house after their marriage in 1846, Newberry, S.C., 6 March 1979; M. Coate, "An Early Map of Newberry County, 1820," in Atlas of the State of South Carolina, ed. Robert Mills, 1825.

<sup>2</sup>State Plats, Vol. 41, p. 362; State Grants, Vol. 54, p. 399, South Carolina Department of Archives and History, Columbia, S.C.; Deed Book II, pp. 388-89, Newberry County Clerk of Court, Newberry, S.C.

Thomas H. Pope, <u>History of Newberry County</u>, <u>South Carolina</u>, <u>1749-1860</u>, vol. 1 (Columbia, S.C.: University of South Carolina Press, 1973), pp. 34, 35, 41, 88-89, 215, 218, 236, 250, 259, 260, 315; Revolutionary Audited Accounts, #AA6772, Roll 130, microfilm, South Carolina Department of Archives and History.

<sup>4</sup>Pope, pp. 258n, 260.

<sup>5</sup>Pope, p. 114.

<sup>6</sup>Pope, pp. 139n, 141, 205-206, 233n, 310, 315.