
United States Department of the Interior Heritage Conservation and Recreation Service

National Register of Historic Places Inventory—Nomination Form



See instructions in *How to Complete National Register Forms* Type all entries—complete applicable sections

d Norm				
1. Nam				
historic Ha	rlow, (Elmer), House			
and/or common				
2. Loca	ation			
street & number	2991 Harlow Road			not for publication
city, town	Eugene	vicinity of 4	th congressional district	
state Orego	n code	e 4] county	Lane	code ()39
3. Clas	sification			
Category district _X building(s) structure site object	Ownership public _X_ private both Public Acquisition in process being considered	Status X occupied unoccupied work in progress Accessible yes: restricted yes: unrestricted no	Present Use agriculture commercial educational entertainment government industrial military	museum park _X_ private residence religious scientific transportation other:
4. Own	er of Proper	'ty		
name	Philip and Rose	e Grant		
street & number	2991 Harlow Roa	ad		
city, town	Eugene	vicinity of	state	Oregon 97401
5. Loca	ation of Lega	al Descripti	ion	
courthouse, regi	stry of deeds, etc.	ne County Courthou	se	
street & number	125	5 E. 8th		
city, town	Eug	jene	state	Oregon 97401
6. Repi	resentation	in Existing	Surveys	
title Eugene	Historical Landmark	has this p	roperty been determined el	egible? yes XX_ no
date 24 Jul	y 1978		federal sta	te county _X_ local
depository for su	rvey records Dept. of	Housing and Commu	nity Conservation, (City Hall
city, town	Eugene		state	Oregon 97401

7. Description

Condition		Check one	Check one
X excellent	<u> </u>	unaltered	_X_ original s
good	ruins	<u>X</u> altered	moved
fair	unexposed		

site date _

Describe the present and original (if known) physical appearance

Erected in 1922, the Elmer Harlow house is situated on 1/2 acre of land at the northwest corner of Ascot Drive and Harlow Road, overlooking the remains of an orchard associated with the Harlow family. The two-story Bungalow-style frame house is faced with contrasting-colored patterned brick (Flemish bond) which is pointed with dark mortar. Constructed on a concrete foundation, the house is basically rectangular, fourty-four feet in width by sixty-three feet in length. The low-pitched shingled roof, demonstrating a combination of hipped and gabled construction, has deep projecting eaves characteristic of the Bungalow style. The original cedar shingles have been replaced by asphalt shingles.

The south, or front elevation, is dominated by a porch which extends the width of the facade and continues past and around the east elevation to form a porte cochere. A set of steps provides secondary access to the porch from the porte cochere. The lines of the hipped roof of the porch are interrupted on the second story by a windowed gable. in axial alignment with the asymmetrically-placed lower porch entrance. Access to the second story sun porch, bordered by the original wooden railing, is through the windows in the gable.

The lower porch supports consist of brick pedestals surmounted by concrete plinths. which, in turn, support truncated square wooden columns. The prevailing masonry treatment in the pedestals is interrupted by vertical decorative motifs (similarly contrasted) in brick on each face. These supports are connected by a similar solid brick railing which is capped by a concrete slab.

Window treatment is varied. On the porch, large windows on either side of the beveled-glass paneled door are comprised of large panes of glass in conjunction with panels of leaded glass. The majority of the lower level windows are one over one sash. This type is also found in the upper story in addition to six over one, six over six. and two over two sash. (These simply framed windows with medium-depth reveals are being progressively covered with storm windows.) Of particular interest are the windows in the northwest corner of the house. These originally slid into the wall cavity below each frame. The cavities have been filled subsequently with insulation and are no longer used. All window sills and lintels, with the exception of the bay window on the west elevation, are concrete slabs, as is the water course which delineates the main levels from the full basement. A single stack, slightly projecting chimney is situated below the ridge line on the east elevation.

On the interior, contrary to the typical Bungalow plan, the entrance hall runs the length of the house. It is flanked on the east by a large living room, entered through an arched, columned portal in Douglas fir. The fireplace, constructed in the same contrasting colored brick as the exterior, is placed between built-in Douglas fir bookcases. A double sliding, glass paneled door leads north into the dining room, which contains a built-in Douglas fir buffett and corner cabinets with leaded glass and full mirrors. Beyond the dining room is the modern kitchen. The original back porch has been enclosed to form a laundry room. A study is found on the west side of the hall, finished in Douglas fir and separated from the hall by a double sliding, glass paneled door. Beyond this room is the master bedroom, bath, additional study, and staircase

FHR-8-300A (11/78) UNITED STATES DEPARTMENT OF THE INTERIOR HERITAGE CONSERVATION AND RECREATION SERVICE

NATIONAL REGISTER OF HISTORIC PLACES INVENTORY -- NOMINATION FORM

FOR HCRS	USE ONLY
RECEIVED	JAN 14 1990
DATE ENTE	JAN 14 1990 RED. FEB / 1 2 1980

	Harlow (Elmer) House	
CONTINUATION SHEET	ITEM NUMBER 7	PAGE]

leading to the upper floor. The upper floor was originally a ballroom which extended the width of the house. The space has been altered twice. There are now four bedrooms and a bath. All original walls in the house are plastered, with the exception of the dining area, which is wallpapered. All floors are now carpeted.

A Bungalow-style carriage house with identical brick facing is situated to the north of the house. The hipped roof has its original cedar shingle cover but is in need of replacement. A concrete patio has also been added to the back of the house. The original paint color has been determined and is being applied to the exterior wooden parts of the house.

8. Significance

1400–1499 1500–1599 1600–1699 1700–1799 1800–1899	Areas of Significance—C archeology-prehistoric archeology-historic architecture art commerce communications		law literature military music	e religion science sculpture social/ humanitarian theater transportation other (specify)
Specific dates	1922	Builder/Architect	Jnknown	

Statement of Significance (in one paragraph)

The Bungalow-style house built in Eugene for Elmer Harlow in 1922 is significant as an example of the type popularized by <u>The Craftsman</u> magazine with an exterior surface of brick, which originally is not associated with the style. The unusual comprehensive application of Flemish bond to this building is emphasized by the bichromatic color scheme. The importance of the house, originally sited to overlook the family's established orchard, is further enhanced by sensitive interior and exterior detailing. The generous use of patterned, leaded glass and elegant interior woodworking indicates the prominence of the Harlow family during its third generation in Lane County.

Because the construction of the Elmer Harlow House antedates the recording of city building permit records, there is no documentary evidence that an architect was employed. It is most likely that a pattern book--perhaps <u>The Craftsman</u> itself--was used. The quality of detail suggests the attention of a sensitive builder, at the same time certain structural defects suggest the lack of a professional architect.

M. H. Harlow, Elmer's grandfather, started across the plains from Lexington, Missouri to Oregon on May 16, 1850, heading what has become know as the Harlow-Tandy wagon train. They wintered over near what is now Ogden, Utah, where they encountered some trouble with the Mormons. In the spring they continued on to Oregon and took up initial residence in Yamhill County. By October, however, they had moved on and settled down in Lane County, taking up a Donation Land Claim of 322.19 acres north of the Willamette River. The DLC is bordered by what is now Harlow Road on the north, Garden Way on the east, Bardell Avenue on the south and a line west of an parallel to Sunshine Acres Drive on the west. The southern boundary would have been the northern course of the Willamette River. It was reported in the Eugene City Guard of February 1, 1896, that "In the spring of 1852 he (M. H. Harlow) commenced working at the carpenter trade, and on April 3, 1855, with A. W. Hammitt, contracted for \$8500 to build the present courthouse of this county." M. H. Harlow was also the first Clerk of Lane County and in 1864 was appointed County Assessor. He also founded the First Baptist Church of Eugene, then known as the Willamette Forks Baptist Church of Jesus Christ and on July 1, 1852, he was elected the first deacon.

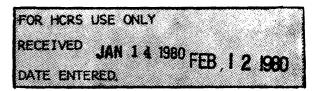
Mahlon Harlow Jr., Elmer's father and the tenth and last child of M. H. Harlow, was born December 12, 1858. As reported in the Eugene Register Guard of March 23, 1971, Mahlon Harlow "developed the homestead (and other adjacent property) into an orchard and was instrumental near the beginning of the century in forming the Eugene Fruit Growers Association." (Frank B. Harlow, grandson of M. H. Harlow, sone of Anderson Jackson Harlow, and cousin to Elmer Harlow, is also associated with the Eugene Fruit Growers Association, having been a farmer and nut grower, and at one time, head of the Association. The Anderson Jackson Harlow House in which Frank was raised is located on County Farm Road and is presently know as the Country Inn Restaurant.) Mahlon Jr. died on January 25, 1946.

9. Major Bibli	iographica	II Ketere	11663				
Eugene Register Guard					1071		
Eugene Register Guard Harlow Family Bible, I	, "Pioneers" Desc Lane County Pione	endant Dies a er Museum	at 81", Mai	°. 23,	19/1.		
Harlow Family Bible, I Harpham, Josephine, Do Mahlon H. Harlow and Manuscript: William	porways Into Hist Frances B. Harlow	ory, Eugene:	A. K. Br nd Claim Co	iggs, 1 ertific	1966. Cate, Lan	e County	Musei
		-Museum (Let	TOT VENI	l Harl			lard,
10. Geograph	nical Data			10	Ma	r. 1852.	
Acreage of nominated property		-ACREAGE N	UI VERIFI	LN	1	-24000	
Quadrangle name <u>Eugene</u> Ea UMT References	ast, oregon	NUM	Q	uadrangl	e scale <u>1</u>	:24000	*****
		B					
in the second	4 8 7 9 4 4 0 Northing		Easting		Northing		
				1			
╺╺┶╼╛└╌ ╸╘╍╧╍╧ ┛╺ ╒╎╷╎╎╎╷╎╷╷╿╎		 F	┙┕ <u>┖╶</u> ╧				
		H 1					
Verbal boundary descriptio to Westward Ho., accor	n and justification	Beginning at	the Initia orded in vo	l poin 1 18.	it for th	e fourth ane Coun	addit tv Ore
Plat records. accordin	ng to the said pl	at the initia	al point be	ars so	uth 8902	3' west	1099.8
feet and north 0016' E					M.H. Har	<u>low Dona</u>	tion L
List all states and counties			county bour	Idaries			
state	code	county			code		
······································		·					
state	code	county	•		code		
		county	·		code		
11. Form Pre		county			Code		
11. Form Pre		county		· · ·	code		
11. Form Pre name/title Philip Grant		county	date Apri	16, 1			
11. Form Pre mame/title Philip Grant	pared By	county	uate		.979		
11. Form Pre mame/title Philip Grant mganization treet & number 2991 Har		county	telephone	(503)	979 686-0470		
11. Form Pre name/title Philip Grant organization treet & number 2991 Har ity or town Eugene	pared By		telephone state	(503) Oregor	979 686-0470 97401		
11. Form Pre name/title Philip Grant organization street & number 2991 Har sity or town Eugene	pared By		telephone state	(503) Oregor	979 686-0470 97401		<u> </u>
11. Form Pregnant name/title Philip Grant organization ntreet & number 2991 Har nity or town Eugene 12. State His	pared By	ervation	telephone state	(503) Oregor	979 686-0470 97401		<u> </u>
11. Form Pregnant name/title Philip Grant organization street & number 2991 Har sity or town Eugene 12. State His	pared By	ervation	telephone state	(503) Oregor	979 686-0470 97401		<u> </u>
11. Form Pre name/title Philip Grant organization street & number 2991 Har sity or town Eugene 12. State His The evaluated significance of the eva	pared By I ow Road toric Present his property within the	ervation state is:	telephone state Office	(503) Oregor Pr C o	979 686-0470 97401 ertific	catio	
11. Form Pre name/title Philip Grant organization ntreet & number 2991 Har tity or town Eugene 12. State His The evaluated significance of the eva	pared By I ow Road I ow Road toric Present is property within the	ervation state is: X_local for the National Hi he National Regist	telephone state Office storic Preservater and certify	(503) Oregor er C ation Act	979 686-0470 97401 ertifi of 1966 (Pu s been eval	catio	
11. Form Pregnant name/title Philip Grant organization atreet & number 2991 Har atreet & number 2091 Har	I ow Road I over the state C Preservation Officer to be perty for inclusion in the state C Preservation Officer to be perty for inclusion in the state C Preservation Officer to be perty for inclusion in the state C Preservation Officer to be perty for inclusion in the state C Preservation Officer to be perty for inclusion in the state C Preservation Officer to be perty for inclusion in the state C Preservation Officer to be perty for inclusion in the state C Preservation Officer to be perty for inclusion in the state C Preservation Officer to be perty for inclusion in the state C Preservation Officer to be perty for inclusion in the state C Preservation Officer to be perty for inclusion in the state C Preservation Officer to be perty for inclusion in the state C Preservation Officer to be perty for inclusion in the state C Preservation Officer to be perty for inclusion in the state C Preservation Officer to be perty for inclusion in the state C Preservation Officer to be perty for inclusion in the state C Preservation Officer to be perty for inclusion in the state C Preservation Officer to be perty for inclusion in the state s	ervation state is: X_local for the National Hi he National Regist	telephone state Office storic Preservater and certify	(503) Oregor er C ation Act	979 686-0470 97401 ertifi of 1966 (Pu s been eval	catio	
11. Form Pre name/title Philip Grant organization street & number 2991 Har sity or town Eugene 12. State Historie The evaluated significance of the evaluated significance of the content of th	I ow Road toric Preservation Officer to perty for inclusion in to cer signature	ervation state is: X_local for the National Hit he National Regist he Heritage Conse	telephone state Office storic Preservation and Re-	(503) Oregor er C ation Act	979 686-0470 97401 ertifi of 1966 (Pu s been eval Service.	cation Iblic Law 89 uated	
11. Form Pre name/title Philip Grant organization street & number 2991 Har sity or town Eugene 12. State Historie The evaluated significance of the evaluated significance of the criteria and prostocording to the criteria and prostocording to the criteria and prostate Historic Preservation Officiante State Historic Preservation Officiante State Historic Preservation Officiante	I ow Road toric Preservation Officer to perty for inclusion in to cer signature	ervation state is: X_local for the National Hit he National Regist he Heritage Conse	telephone state Office storic Preservation and Re-	(503) Oregor er C ation Act	979 686-0470 97401 ertifi of 1966 (Pu s been eval Service.	catio	
name/title Philip Grant organization atreet & number 2991 Har city or town Eugene 12. State His The evaluated significance of th	pared By Iow Road Iow Road toric Prese is property within the	ervation state is: X_local for the National Hin he National Regist he Heritage Conse MMM r's Designee	telephone state Office storic Preservater and certify ervation and Re	(503) Oregor Pr C ation Act that it ha ecreation	979 686-0470 97401 ertifi of 1966 (Pu s been eval Service.	cation Iblic Law 89 uated	
11. Form Pre name/title Philip Grant organization street & number 2991 Har sity or town Eugene 12. State Historic The evaluated significance of the evaluated significance of the criteria and productor ding to the criteria and productor ding to the criteria and product of the state Historic Preservation Offlicate Historic Preservation Preservatin Preservatin Preservation Preservatin Preservatin Prese	pared By	ervation state is: X_local for the National Hin he National Regist he Heritage Conse MMM r's Designee	telephone state Office storic Preservater and certify ervation and Re	(503) Oregor er C ation Act that it has creation date	979 686-0470 97401 ertific of 1966 (Pu s been eval Service. December	cation ublic Law 89 uated 26, 197	
11. Form Pre name/title Philip Grant organization ntreet & number 2991 Har sity or town Eugene 12. State His The evaluated significance of the evaluated significance of the national As the designated State Historic 65), I hereby nominate this producted in the criteria and product of the criteria and product of the criteria and product of the state Historic Preservation Offlic Itle State Historic Preservation Offlic Itle State Historic Preservation Offlic Itle State Historic Preservation Offlic Multiple State Mistoric Preservation Multiple State Historic Preservation Offlic Multiple State Mistoric Preservation Multiple State Historic Preservaticon Multiple State Historic Preservaticon Multiple Stat	pared By	ervation state is: X_local for the National Hin he National Regist he Heritage Conse MMM r's Designee	telephone state Office storic Preservater and certify ervation and Re	(503) Oregor er C ation Act that it has creation date	979 686-0470 97401 ertifi of 1966 (Pu s been eval Service.	cation ublic Law 89 uated 26, 197	
11. Form Pre name/title Philip Grant organization street & number 2991 Har sity or town Eugene 12. State Historic The evaluated significance of the evaluated significance of the criteria and productor ding to the criteria and productor ding to the criteria and product of the state Historic Preservation Offlicate Historic Preservation Preservatin Preservatin Preservation Preservatin Preservatin Prese	pared By	ervation state is: X_local for the National Hin he National Regist he Heritage Conse MMM r's Designee	telephone state Office storic Preservater and certify ervation and Re	(503) Oregor er C ation Act that it has creation date	979 686-0470 97401 ertific of 1966 (Pu s been eval Service. December	26, 197	

ł

FHR-8-300A (11/78) UNITED STATES DEPARTMENT OF THE INTERIOR HERITAGE CONSERVATION AND RECREATION SERVICE

NATIONAL REGISTER OF HISTORIC PLACES INVENTORY -- NOMINATION FORM



Harlow (Elmer) House


CONTINUATION SHEET	ITEM NUMBER	8	PAGE	1

Elmer Harlow, son of Mahlon Jr. was born on January 13, 1890 in Eugene. Elmer took over the orchard buiness from his father. However, the orchard was eventually phased out and in the 1960's Elmer developed the "Westward Ho" subdivision on property adjacent to the family donation claim. The claim itself has also been partially developed with housing; Chase Gardens is located on the southern half of the DLC. Elmer Harlow died on March 22, 1971 and was believed to be the last surviving male Harlow. The Harlow name has been used for a street, "Harlow Road", as well as one of the smaller craters on the North Sister, "Harlow Crater".

On January 26, 1978, the Historic Review Board of Eugene recommended that the Elmer Harlow House be established as an Historic Landmark based on Section 9.489(c) of the City Code because "of its representative character of a period and style of architecture, and its extraordinary architectural merit by reason of its detailing and use of materials". On July 24, 1978, the Eugene City Council approved Ordinance No. 18204, approving a Historic Landmark designation for the Elmer Harlow House (H 76-8). (11/78) UNITED STATES DEPARTMENT OF THE INTERIOR HERITAGE CONSERVATION AND RECREATION SERVICE

FHR-8-300A

NATIONAL REGISTER OF HISTORIC PLACES INVENTORY -- NOMINATION FORM



Harlow (Elmer) House

CONTINUATION SHEET	ITEM NUMBER	10	page 1

Claim No. 57, Township 17, South Range 3 West of the Willamette meridian, thence North 89°23' East 286.44 feet along the south line of the fourth addition to Westward Ho., to the west line of Ascot Drive (60 feet wide) according to said plat; thence South 0° 16' West 142.00 feet along the west line of Ascot Drive to an iron pin, said point being the true point of beginning, thence South 0° 16' West 162.26 feet along the west line of Ascot Drive to the North line of Harlow Road to a point; thence North 0° 16' East 162.26 feet to an iron pin; thence North 89° 23' East 125 feet to the true point of beginning, all in Section 21 Township 17 South Range 3 West of the Willamette Meridian, Lane County, Oregon.