


"The View From the Top"

UNITED STATES DEPARTMENT OF THE INTERIOR NATIONAL PARK SERVICE

NATIONAL REGISTER OF HISTORIC PLACES PROPERTY PHOTOGRAPH FORM



SEE INSTRUCTIONS IN HOW TO COMPLETE NATIONAL REGISTER FORMS TYPE ALL ENTRIES -- ENCLOSE WITH PHOTOGRAPH

1 NAME

HISTORIC

Stewart Home School (Franklin Springs; Kentucky Military Institute)

AND/OR COMMON

Stewart Home School

LOCATION

city, town F	rankfort	—VICINITY OF Franklin	соимту Kentu	STATE cky	
3 PHOTO B PHOTO CREDIT	REFERENCE Stewart Home Scho	ol	DATE OF PHOTO	1970	

NEGATIVE FILED AT Frankfort, Kentucky

IDENTIFICATION


DESCRIBE VIEW. DIRECTION. ETC. IF DISTRICT. GIVE BUILDING NAME & STREET Air view of farm area from north-northwest, showing tree-lined exit road on right; Main Building hidden in trees at far upper right; Horse Barn (1935) far left; Dairy Barn (1938) center.



"The View From the Top"

UNITED STATES DEPARTMENT OF THE INTERIOR NATIONAL PARK SERVICE

NATIONAL REGISTER OF HISTORIC PLACES PROPERTY PHOTOGRAPH FORM



SEE INSTRUCTIONS IN HOW TO COMPLETE NATIONAL REGISTER FORMS TYPE ALL ENTRIES -- ENCLOSE WITH PHOTOGRAPH

HISTORIC

Stewart Home School (Franklin Springs; Kentucky Military Institute)

AND/OR COMMON

Stewart Home School

2 LOCATION

	CITY, TOWN		VICINITY OF		COUNTY		STATE	
		Frankfort		Franklin	Kentuc	ky		
3	РНОТО	REFERENCE					26	
	PHOTO CREDIT	Stewart Home Schoo	01		DATE OF PHOTO	1970		+
	NEGATIVE FILE	Frankfort, Kent	uckv					

IDENTIFICATION

DESCRIBE VIEW, DIRECTION, ETC. IF DISTRICT, GIVE BUILDING NAME & STREET

PHOTO NO. 3 of


Air view of Main Building from south; Horse Barn upper right; Redmon House (1929) upper left.



"TheView From The Top"

UNITED STATES DEPARTMENT OF THE INTERIOR NATIONAL PARK SERVICE

NATIONAL REGISTER OF HISTORIC PLACES PROPERTY PHOTOGRAPH FORM



SEE INSTRUCTIONS IN HOW TO COMPLETE NATIONAL REGISTER FORMS TYPE ALL ENTRIES -- ENCLOSE WITH PHOTOGRAPH

1 NAME

HISTORIC

Stewart Home School (Franklin Springs; Kentucky Military Institute)

AND/OR COMMON

Stewart Home School

2 LOCATION

	CITY, TOWN	Frankfort	VICINITY OF	Franklin	COUNTY Kentuc	ky	STATE	
3	РНОТС	OREFERENCE			-			
	PHOTO CREDI	Stewart Home So	chool		DATE OF PHOTO	1970		
	NEGATIVE FIL	ED AT Frankfort, K	Centucky					

4 IDENTIFICATION

DESCRIBE VIEW, DIRECTION, ETC. IF DISTRICT, GIVE BUILDING NAME & STREET

РНОТО NO. 4 0 24


Air view of Kentucky Military Institute complex from west: Main Building (1840; 1855)east tower later) center right; Barracks (1847, 1848) extending to left; Spring Hill (1925) upper left with square tower and parapets; Power House (1927) far left. The site of the Franklin Springs is thought to be at the far upper right. Note stone "ha-ha" wall curving across lower portion of photograph. (The cottage at the lower right has been replaced.)



"The View From the Top"

UNITED STATES DEPARTMENT OF THE INTERIOR NATIONAL PARK SERVICE

NATIONAL REGISTER OF HISTORIC PLACES PROPERTY PHOTOGRAPH FORM



SEE INSTRUCTIONS IN HOW TO COMPLETE NATIONAL REGISTER FORMS TYPE ALL ENTRIES -- IENCLOSE WITH PHOTOGRAPH

I NAME

HISTORIC

Stewart Home School (Franklin Springs; Kentucky Military Institute)

AND/OR COMMON

Stewart Home School

2	LOCATION
---	----------

	CITY, TOWN	Frankfort	VICINITY OF	Franklin	COUNTY	Kentucl	ky	STATE	
3	РНОТС	DREFERENCE				94			
	PHOTO CREDI	T Stewart Home Schoo	51		DATE OF	рното	1956		

NEGATIVE FILED AT Frankfort, Kentucky

IDENTIFICATION

DESCRIBE VIEW; DIRECTION, ETC. IF DISTRICT, GIVE BUILDING NAME & STREET

РНОТО NO. 5 07 24


Air view from south-southeast: Main Building, Barracks, Spring Hill, Dairy Barn, Redmon House; Log Cabin (1938) in foreground.



"The View From The Top"

UNITED STATES DEPARTMENT OF THE INTERIOR NATIONAL PARK SERVICE

NATIONAL REGISTER OF HISTORIC PLACES PROPERTY PHOTOGRAPH FORM



SEE INSTRUCTIONS IN HOW TO COMPLETE NATIONAL REGISTER FORMS TYPE ALL ENTRIES -- IENCLOSE WITH PHOTOGRAPH

NAME

HISTORIC

Stewart Home School (Franklin Springs; Kentucky Military Institute)

AND/OR COMMON

Stewart Home School

2 LOCATION

	CITY, TOWN	Frankfort	VICINITY OF	Franklin	COUNTY	Kentuc	ky	STATE	
3	рнотс	DREFERENCE							
	PHOTO CREDI	• Stewart Home Scho	ool		DATE O	F РНОТО	1956		
	NEGATIVE FILI	EDAT Frankfort, Ken	tucky						

IDENTIFICATION

DESCRIBE VIEW, DIRECTION, ETC. IF DISTRICT, GIVE BUILDING NAME & STREET


PHOTO NO.

Portico of Main Building from southwest. Note pattern of painted glass in bay window at right.



"The View From the Top" UNITED STATES DEPARTMENT OF THE INTERIOR NATIONAL PARK SERVICE

NATIONAL REGISTER OF HISTORIC PLACES **PROPERTY PHOTOGRAPH FORM**



SEE INSTRUCTIONS IN HOW TO COMPLETE NATIONAL REGISTER FORMS TYPE ALL ENTRIES -- IENCLOSE WITH PHOTOGRAPH

NAME

HISTORIC

Stewart Home School (Franklin Springs; Kentucky Military Institute)

AND/OR COMMON

Stewart Home School

LOCATION

	CITY, TOWN	Frankfort	VICINITY OF	Franklin	COUNTY Kentuck	STATE	
3	РНОТО	REFERENCE					

Stewart Home School PHOTO CREDIT

1956 DATE OF PHOTO

NEGATIVE FILED AT Frankfort, Kentucky

IDENTIFICATION

DESCRIBE VIEW, DIRECTION, ETC. IF DISTRICT, GIVE BUILDING NAME & STREET

Log Cabin (1938) from south.


рното NO. 7 04 34



"The View From The Top"

UNITED STATES DEPARTMENT OF THE INTERIOR NATIONAL PARK SERVICE

NATIONAL REGISTER OF HISTORIC PLACES **PROPERTY PHOTOGRAPH FORM**



SEE INSTRUCTIONS IN HOW TO COMPLETE NATIONAL REGISTER FORMS TYPE ALL ENTRIES -- ENCLOSE WITH PHOTOGRAPH

1	NAME

HISTORIC

Stewart Home School (Franklin Springs; Kentucky Military Institute)


AND/OR COMM	ION			
	Stewart Home School			
2 LOCAT	ION			
CITY, TOWN	Frankfort	Franklin	COUNTY Kentucky	STATE
3 РНОТО	REFERENCE	-		
PHOTO CREDIT	Stewart Home School		DATE OF PHOTO 1956	
NEGATIVE FILE	DAT Frankfort, Kentucky			
TOPNIC	TICATION			

IDEN HIFICATION

DESCRIBE VIEW, DIRECTION, ETC. IF DISTRICT, GIVE BUILDING NAME & STREET

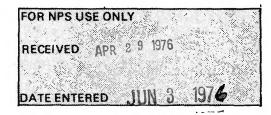
PHOTO NO. 8 07 24

View toward Main Building (hidden in trees) from entrance drive.



> UNITED STATES DEPARTMENT OF THE INTERIOR NATIONAL PARK SERVICE

NATIONAL REGISTER OF HISTORIC PLACES PROPERTY PHOTOGRAPH FORM



SEE INSTRUCTIONS IN HOW TO COMPLETE NATIONAL REGISTER FORMS TYPE ALL ENTRIES -- ENCLOSE WITH PHOTOGRAPH

1 NAME

HISTORIC

Stewart Home School (Franklin Springs; Kentucky Military Institute)

AND/OR COMMON

Stewart Home School

2 LOCATION

CITY, TOWNVICINITY OFVICINITY OF	county Franklin	state Kentucky	
PHOTO REFERENCE		·	
PHOTO CREDIT Stewart Home School	DATE OF PHOTO		

NEGATIVE FILED AT Stewart Home School

IDENTIFICATION

DESCRIBE VIEW, DIRECTION, ETC. IF DISTRICT, GIVE BUILDING NAME & STREET

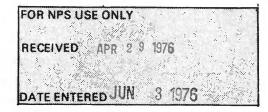
Gymnasium from northwest.

рното NO. 9 07 24



UNITED STATES DEPARTMENT OF THE INTERIOR NATIONAL PARK SERVICE

NATIONAL REGISTER OF HISTORIC PLACES PROPERTY PHOTOGRAPH FORM



SEE INSTRUCTIONS IN HOW TO COMPLETE NATIONAL REGISTER FORMS TYPE ALL ENTRIES -- ENCLOSE WITH PHOTOGRAPH

1 NAME

HISTORIC

Stewart Home School (Franklin Springs; Kentucky Military Institute)

AND/OR COMMON

Stewart Home School

2 LOCATION

CITY, TOWN	VICINITY OF	COUNTY	STATE
Frankfort		Franklin	Kentu cky

PHOTO REFERENCE

PHOTO CREDIT Stewart Home School

DATE OF PHOTO 1975

NEGATIVE FILED AT Stewart Home School

IDENTIFICATION

DESCRIBE VIEW, DIRECTION, ETC. IF DISTRICT, GIVE BUILDING NAME & STREET


Men's residence (Dowling Hall; 1963) from southwest.

PHOTO NO.



UNITED STATES DEPARTMENT OF THE INTERIOR NATIONAL PARK SERVICE

NATIONAL REGISTER OF HISTORIC PLACES PROPERTY PHOTOGRAPH FORM



SEE INSTRUCTIONS IN HOW TO COMPLETE NATIONAL REGISTER FORMS TYPE ALL ENTRIES -- ENCLOSE WITH PHOTOGRAPH

1 NAME

HISTORIC

Stewart Home School (Franklin Springs; Kentucky Military Institute)

AND/OR COMMON

Stewart Home School

2 LOCATION

Frankfort		Franklin	Kentucky	_
CITY, TOWN	VICINITY OF	COUNTY	STATE	

PHOTO REFERENCE

PHOTO CREDIT Stewart Home School

DATE OF PHOTO 1975

NEGATIVE FILED AT Stewart Home School

IDENTIFICATION

DESCRIBE VIEW, DIRECTION, ETC. IF DISTRICT, GIVE BUILDING NAME & STREET

PHOTO NO. 11 5724


Women's residence (1973) from northeast; similar to 1971 girls' dormitory nearby.

INT: 2983-75



> UNITED STATES DEPARTMENT OF THE INTERIOR NATIONAL PARK SERVICE

NATIONAL REGISTER OF HISTORIC PLACES PROPERTY PHOTOGRAPH FORM



SEE INSTRUCTIONS IN HOW TO COMPLETE NATIONAL REGISTER FORMS TYPE ALL ENTRIES -- ENCLOSE WITH PHOTOGRAPH

1 NAME

HISTORIC

Stewart Home School (Franklin Springs; Kentucky Military Institute)

AND/OR COMMON

Stewart Home School

2 LOCATION

сіту, тоwn Frankfort	VICINITY OF	county F ranklin	state Kentucky	
				_

PHOTO REFERENCE

PHOTO CREDIT Stewart Home School

DATE OF PHOTO 1975

NEGATIVE FILED AT Stewart Home School

IDENTIFICATION

DESCRIBE VIEW, DIRECTION, ETC. IF DISTRICT, GIVE BUILDING NAME & STREET


Girls' dormitory (1974) from north; 1973 residence at right.

РНОТО NO. 12 (



> UNITED STATES DEPARTMENT OF THE INTERIOR NATIONAL PARK SERVICE

NATIONAL REGISTER OF HISTORIC PLACES PROPERTY PHOTOGRAPH FORM



SEE INSTRUCTIONS IN HOW TO COMPLETE NATIONAL REGISTER FORMS TYPE ALL ENTRIES -- ENCLOSE WITH PHOTOGRAPH

1 NAME

HISTORIC

Stewart Home School (Franklin Springs; Kentucky Military Institute)

AND/OR COMMON

Stewart Home School

2 LOCATION

city. town Frankfort	VICINITY OF	county Franklin	state Kentucky	
PHOTO REFERENCE				
PHOTO CREDIT Stewart Home Se	chool	DATE OF PHOTO	1975	

NEGATIVE FILED AT Stewart Home School

4 IDENTIFICATION

DESCRIBE VIEW, DIRECTION, ETC. IF DISTRICT, GIVE BUILDING NAME & STREET


View toward northeast inside courtyard from Main Building. East Barracks are at right (porches at north end have been enclosed as shown but not otherwise altered in recent years); north Barracks at left.

(1807 34) PHOTO NO. 5 A



> UNITED STATES DEPARTMENT OF THE INTERIOR NATIONAL PARK SERVICE

NATIONAL REGISTER OF HISTORIC PLACES PROPERTY PHOTOGRAPH FORM



SEE INSTRUCTIONS IN HOW TO COMPLETE NATIONAL REGISTER FORMS TYPE ALL ENTRIES --IENCLOSE WITH PHOTOGRAPH

1 NAME

HISTORIC

Stewart Home School (Franklin Springs; Kentucky Military Institute)

AND/OR COMMON

Stewart Home School

2 LOCATION

CITY, TOWN	VICINITY OF	COUNTY	STATE	
Frankfort		Franklin	Kentucky	
PHOTO REFERENC	Е			
PHOTO CREDIT Stewart Home	e School	DATE OF PHOTO	1975	

NEGATIVE FILED AT Stewart Home School

IDENTIFICATION

DESCRIBE VIEW, DIRECTION, ETC. IF DISTRICT, GIVE BUILDING NAME & STREET

Log cabin (1938) from north.

PHOTO NO. 7 A



UNITED STATES DEPARTMENT OF THE INTERIOR NATIONAL PARK SERVICE

NATIONAL REGISTER OF HISTORIC PLACES PROPERTY PHOTOGRAPH FORM

FOR NPS	SUSE ONLY	х.		
20		8.49 ¹	× .	2
RECEIVE	D ADD 2	9 1976		
	AFR 4	0 1070		
	SET IN CI	1071		
DATEEN	ITERED 3	19/6	. Alle	e det

SEE INSTRUCTIONS IN HOW TO COMPLETE NATIONAL REGISTER FORMS TYPE ALL ENTRIES -- ENCLOSE WITH PHOTOGRAPH

1 NAME

HISTORIC

Stewart Home School (Franklin Springs: Kentucky Military Institute)

AND/OR COMMON

Stewart Home School

2 LOCATION

сіту, тоwn Frankfort	VICINITY OF	соимту Franklin	state Kentucky	
	OF			

PHOTO REFERENCE

PHOTO CREDIT Stewart Home School

DATE OF PHOTO

NEGATIVE FILED AT Stewart Home School

IDENTIFICATION

DESCRIBE VIEW, DIRECTION, ETC. IF DISTRICT, GIVE BUILDING NAME & STREET

Gymnasium and swimming pool from north; playing fields beyond. This is characteristic of the discretion used in locating such facilities so as not to be visible or conspicuous from the Main Building and landscaped grounds.


рното NO. 9 А

190224)



> UNITED STATES DEPARTMENT OF THE INTERIOR NATIONAL PARK SERVICE

NATIONAL REGISTER OF HISTORIC PLACES PROPERTY PHOTOGRAPH FORM



SEE INSTRUCTIONS IN HOW TO COMPLETE NATIONAL REGISTER FORMS TYPE ALL ENTRIES -- ENCLOSE WITH PHOTOGRAPH

1 NAME

HISTORIC

Stewart Home School (Franklin Springs; Kentucky Military Institute)

AND/OR COMMON

Stewart Home School

2 LOCATION

city, town Frank	fort	VICINITY OF	соинту Franklin		state Kentucky	
РНОТО	REFERENCE				1	
PHOTO CREDIT	Cusick, Frankfort		DATE OF PHOTO	ca.	1970	

NEGATIVE FILED AT Cusick, Frankfort, Kentucky

IDENTIFICATION

DESCRIBE VIEW, DIRECTION, ETC. IF DISTRICT, GIVE BUILDING NAME & STREET


РНОТО NO. 5 В (2/0f 24

View east toward East Barracks before enclosure of north end of galleries.



> UNITED STATES DEPARTMENT OF THE INTERIOR NATIONAL PARK SERVICE

NATIONAL REGISTER OF HISTORIC PLACES PROPERTY PHOTOGRAPH FORM



SEE INSTRUCTIONS IN HOW TO COMPLETE NATIONAL REGISTER FORMS TYPE ALL ENTRIES -- ENCLOSE WITH PHOTOGRAPH

1 NAME

HISTORIC

Stewart Home School (Franklin Springs; Kentucky Military Institute)

AND/OR COMMON

Stewart Home School

2 LOCATION

CITY, TOWN	VICINITY OF	COUNTY	STATE
Frankfort		Franklin	Kentucky
1 1 dillition c		1 I dimitin	IZCIICUCKy

3

PHOTO REFERENCE


PHOTO CREDIT Stewart Home School

DATE OF PHOTO Ca. 1975

NEGATIVE FILED AT Stewart Home School


IDENTIFICATION

DESCRIBE VIEW. DIRECTION. ETC. IF DISTRICT. GIVE BUILDING NAME & STREET View of main entrance gates erected about 1935, showing matured planting. PHOTO NO. 1 B



> UNITED STATES DEPARTMENT OF THE INTERIOR NATIONAL PARK SERVICE

NATIONAL REGISTER OF HISTORIC PLACES PROPERTY PHOTOGRAPH FORM



SEE INSTRUCTIONS IN HOW TO COMPLETE NATIONAL REGISTER FORMS TYPE ALL ENTRIES -- ENCLOSE WITH PHOTOGRAPH

NAME

HISTORIC

Stewart Home School (Franklin Springs; Kentucky Military Institute)

AND/OR COMMON

Stewart Home School

2 LOCATION

сіту, тоwn Frankfort	VICINITY OF	county Franklin	state Kentucky	
PHOTO REFERENCE				
PHOTO CREDIT Stewart Home School	L	DATE OF PHOTO		

NEGATIVE FILED AT Stewart Home School

IDENTIFICATION

DESCRIBE VIEW, DIRECTION, ETC. IF DISTRICT, GIVE BUILDING NAME & STREET

View of west (main) front of Main Building with, in foreground, old stone fence and steps shown in 1870 lithograph. Kitchen-dining-room-chapel wing of Main Building is at left.

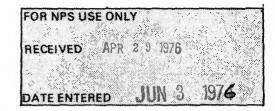
(230434)

PHOTO NO. 6 A



> UNITED STATES DEPARTMENT OF THE INTERIOR NATIONAL PARK SERVICE

NATIONAL REGISTER OF HISTORIC PLACES PROPERTY PHOTOGRAPH FORM



SEE INSTRUCTIONS IN HOW TO COMPLETE NATIONAL REGISTER FORMS TYPE ALL ENTRIES -- ENCLOSE WITH PHOTOGRAPH

1 NAME

HISTORIC

Stewart Home School (Franklin Springs; Kentucky Military Institute)

AND/OR COMMON

Stewart Home School

2 LOCATION

сіту, тоwn Frankfort	VICINITY OF	county Franklin		state Kentucky	
PHOTO REFERENCE					
PHOTO CREDIT Stewart Home Sch	nool	DATE OF PHOTO	ca.	1975	

NEGATIVE FILED AT Stewart Home School

IDENTIFICATION

DESCRIBE VIEW, DIRECTION, ETC. IF DISTRICT, GIVE BUILDING NAME & STREET


Recent air view from southwest, showing additional recent structures: arcaded 1974 girls' dormitory, and the 1973 girls' dormitory with temple front to its right matching the 1971 girls' residence at its left, all at the upper right corner of the view. The 1958 residence of the director is at the far right.

(240/24)


PHOTO NO. 1A



Stewart Home School Franklin County Public Information Frankfort, Kentucky 1978



Stewart Home School Franklin County **Public Information** Frankfort, Kentucky 1978



Stewart Home School Franklin County **Public** Information Frankfort, Kentucky 1978