NPS Form 10-900 (Oct. 1990)			18 2 3	D 271	eived		; (59 [DMB No. 10024-0018
United States Depart National Park Servic				JUN	1 199 3	;		
National Regist Registration Fo	ter of Historic Pla orm	aces	á.		ONAL STER		۲. L	
National Register of Historic by entering the information architectural classification,	ninating or requesting determin Places Registration Form (Nat requested. If an item does no materials, and areas of signific on continuation sheets (NPS F	tional Register t apply to the ance, enter o	r Bulletin 16A). Co property being do nly categories and	omplete er ocumenter d subcater	ach item by d, enter "N gories from	marking /A'' for ''i the instru	"x ^{´´`} in the not applications. Place	appropriate box or ble.'' For functions, ice additional
1. Name of Property	مغني ومربوب ويستبين جميدتين والأسطال فستنقص ومستعمد والمندية المستقد				•			
historic name	Josselyn, James	Riley Ho	ouse	ク	mr	nap	,	
other names/site num						-		<u> </u>
2. Location	,,,,,,,,,,,,,,,,,,,,,,,,,,,,,,,,,,,,,,					<u></u>		ana ang ang ang ang ang ang ang ang ang
street & number	13845 Alternat		27		n/	′а _Г] not for	publication
	East Lake Weir				n/			
-	code _ ^{FL}							•
3. State/Federal Age								
E meets does no does n	g official/Title / Iistorical Resource	criteria. I reco ntinuation she Deput	ommend that this et for additional co The SHPO	property to comments.) 5/2	be consider 6/93	ed signifi		operty
In my opinion, the p comments.)	roperty 🗌 meets 🔲 does not	meet the Nat	ional Register crit	eria. (🔲 :	See continu	ation she	eet for addi	tional
Signature of certifyin	g official/Title		Date		_			
State or Federal age	ncy and bureau		· · · · · · · · · · · · · · · · · · ·		······			
4. National Park Ser		<u>A</u>						
I hereby certify that the pro See continue of the lightly of the	onal Register. uation sheet. for the uation sheet. jible for the		ignature of the Ke	eper Juu	Q			Date of Action
other, (explain:)								

	Josselyn,	James	Riley	House
--	-----------	-------	-------	-------

Name of Property

Marion	Co.,	FL
--------	------	----

-

Ĩ

County and State

Ownership of Property (Check as many boxes as apply)	Category of Property (Check only one box)	Number of Resources within Property (Do not include previously listed resources in the count.)			
⊠ private □ public-local □ public-State	⊠ building(s) □ district □ site	Contributing	Noncontributing	buildings	
public-State public-Federal	\Box structure	0	0	sites	
	object	0	0	structures	
		0	0	objects	
		1	11	Total	
Name of related multiple p (Enter "N/A" if property is not part	roperty listing of a multiple property listing.)	Number of cor in the National	tributing resources pr Register	eviously listed	
Early Residences of 1	Rural Marion Co., FL	0			
6. Function or Use					
Historic Functions (Enter categories from instructions)		Current Function (Enter categories from			
Domestic: Single Du	welling	Domestic:	Single Dwelling		
				·····	
7. Description					
Architectural Classification (Enter categories from instructions)		Materials (Enter categories from	instructions)		
Other: Frame Vernacular		foundation	Brick		
			Wood: Weatherboa	rd	
		roof	Asphalt		
			Brick		
			<u> </u>	·	

Narrative Description (Describe the historic and current condition of the property on one or more continuation sheets.)

8. Statement of Significance

Applicable National Register Criteria (Mark "x" in one or more boxes for the criteria qualifying the prope for National Register listing.)

- A Property is associated with events that have made a significant contribution to the broad patterns of our history.
- **B** Property is associated with the lives of persons significant in our past.
- **C** Property embodies the distinctive characteristics of a type, period, or method of construction or represents the work of a master, or possesses high artistic values, or represents a significant ar distinguishable entity whose components lack individual distinction.
- D Property has yielded, or is likely to yield, information important in prehistory or history. -

Criteria Considerations

(Mark "x" in all the boxes that apply.)

Property is:

- □ A owned by a religious institution or used for religious purposes.
- □ **B** removed from its original location.
- **C** a birthplace or grave.
- **D** a cemetery.
- **E** a reconstructed building, object, or structure.
- \Box **F** a commemorative property.
- G less than 50 years of age or achieved significance within the past 50 years.

Narrative Statement of Significance

(Explain the significance of the property on one or more continuation sheets.)

9. Major Bibliographical References

Bibilography

#

(Cite the books, articles, and other sources used in preparing this form on one or more continuation sheets.)

Previous documentation on file (NPS):

- preliminary determination of individual listing (36 CFR 67) has been requested
- previously listed in the National Register
- previously determined eligible by the National Register
- designated a National Historic Landmark
- □ recorded by Historic American Buildings Survey
- □ recorded by Historic American Engineering Record # _

Marion Co., FL

	Areas of Significance Enter categories from instructions)
	xploration & Settlement
A	rchitecture
_	
P	eriod of Significance
	c1885-1895
_	
	والبيا بالمحمورة سيتنا
S	ignificant Dates
Ű	c1885
s	ignificant Person
(C	Complete if Criterion B is marked above)
	n/a
С	ultural Affiliation
	n/a
-	robito et /Duilder
	rchitect/Builder
	Jnknown7

Primary location of additional data:

- ✗ State Historic Preservation Office
- □ Other State agency
- □ Federal agency
- □ Local government
- University
- □ Other
- Name of repository:

Josselyn, James Riley House	Marion Co., FL
Name of Property	County and State
10. Geographical Data	
Acreage of Property3 acres	
UTM References (Place additional UTM references on a continuation sheet.)	
1 1 7 4 1 1 5 5 0 3 2 1 0 6 0 0 Zone Easting Northing 2	3 Zone Easting Northing 4 □ See continuation sheet
Verbal Boundary Description (Describe the boundaries of the property on a continuation sheet.)	
Boundary Justification (Explain why the boundaries were selected on a continuation sheet.)	
11. Form Prepared By	
name/title Paul Weaver/Barbara E. Mattick, Histor	ic A tes Specialist
organization	May 1993 date
street & number R.A. Gray Blg., 500 S. Bronough Street	eet telephone (904) 487-2333
city or town	state <u>Florida</u> zip code <u>32399-0250</u>
Additional Documentation	
Submit the following items with the completed form:	
Continuation Sheets	
Maps	

A USGS map (7.5 or 15 minute series) indicating the property's location.

A Sketch map for historic districts and properties having large acreage or numerous resources.

Photographs

D

Representative black and white photographs of the property.

Additional items

(Check with the SHPO or FPO for any additional items)

Property Owne	er		
	n at the request of SHPO or FPO.)		
nameG	. Herbert Butterworth		
street & numbe	er <u>P.O. Box 61</u>	telephone (904) 288-2587	
city or town	East Lake Weir	state zip code	

Paperwork Reduction Act Statement: This information is being collected for applications to the National Register of Historic Places to nominate properties for listing or determine eligibility for listing, to list properties, and to amend existing listings. Response to this request is required to obtain a benefit in accordance with the National Historic Preservation Act, as amended (16 U.S.C. 470 et seq.).

Estimated Burden Statement: Public reporting burden for this form is estimated to average 18.1 hours per response including time for reviewing instructions, gathering and maintaining data, and completing and reviewing the form. Direct comments regarding this burden estimate or any aspect of this form to the Chief, Administrative Services Division, National Park Service, P.O. Box 37127, Washington, DC 20013-7127; and the Office of Management and Budget, Paperwork Reductions Projects (1024-0018), Washington, DC 20503.

National Register of Historic Places Continuation Sheet

Section number _____ Page ____ James Riley Josselyn House, East Lake Weir, Marion Co., FL

SUMMARY

The James Riley Josselyn House is a two and a half story, frame vernacular residence with Colonial Revival influences, constructed c1895 in East Lake Weir, Marion County, Florida. The exterior is horizontal weatherboard and the front gabled roof is covered with asphalt shingles. Fenestration is generally 2/2, double hung sash. Exterior decoration is simple, consisting primarily of cornice returns and some porch detailing. The house is in excellent condition and is little changed since it was originally constructed. It contributes to the **Early Residences** of Rural Marion County, Florida Multiple Property Listing under Associated Property Type F.1 Residential Buildings: c1870-c1940. A noncontributing outbuilding is located on the west side of the property.

PRESENT AND ORIGINAL PHYSICAL APPEARANCE

SETTING

East Lake Weir was first settled in 1874. Located on the east bank of Lake Weir, it, like much of the surrounding area, began substantial development upon the arrival of the Florida Southern Railway during the early 1880s. Originally called Eastlake, it was situated on a bluff and commanded a magnificent view of the lake. Its pristine natural setting provided residents and visitors the opportunity for numerous recreational activities, including hunting, fishing, boating, swimming, and sailing.

The land surrounding the Josselyn House was planted in orange grove and sparsely populated. Buildings were limited to several small hotels and boarding houses, scattered grove house and outbuildings, a few lakeside cottages and a packing house. Aside from the construction of scattered single-family residences, the setting of the Josselynn House has been relatively unchanged since it was originally constructed (Photo 1).

PRESENT AND ORIGINAL PHYSICAL APPEARANCE

The James Riley Josselyn House is two and a half stories in height (Photo 2). The ground plan of the building is rectangular with a front facing gable oriented toward Alternate US 27/441.

National Register of Historic Places Continuation Sheet

Section number _____ Page ____ James Riley Josselyn House, East Lake Weir, Marion Co., FL

It has a one story kitchen wing in the rear and a small one story ell on the south elevation (Photos 3 & 4).

The regularly massed Josselyn House has a balloon frame structural system resting on brick piers. The exterior finish is horizontal, wood, weatherboard. The building has a front facing gable roof with cornice returns. The roof is pierced by a massive, brick, corbelled chimney centrally placed in the ridge of the gable roof. The roofing material is asphalt shingles. The fenestration of the building is regular. Windows are generally single, 2/2, double-hung sash. With the exception of jalousie windows in the front gable end, all the original windows remain.

A one story wraparound porch spans the <u>main (west) facade</u> (Photo 2) facing Lake Weir, and extends around the north and south elevations (Photos 2, 4 & 5), sheltering the main and side entrances to the house. The main entrance (Photo 6), glazed double doors, is located at the south end. North of the entry are two single, 2/2, double hung sash windows. Three irregularly placed, 2/2, double hung sash windows are located at the second story, and a double jalousie is in the gable end (Photo 2).

The <u>interior</u> of the Josselyn House has a foyer (Photo 7) and central hallway which leads back to a large kitchen and utility room. A living room/parlor (Photo 8) and dining room are located off the north side of the hall, and a family room and bedroom are located off the south side. A stairway in the central hall (Photo 9) leads to the second floor which has three bedrooms and a bath. A smaller stairway leads to the third level which has a large bedroom in the rear and a living area and bath in the front.

ALTERATIONS

The overall integrity of the exterior of the building is largely intact. The kitchen at the rear of the house was once a detached building connected to the house by a breezeway. The breezeway was enclosed at an unknown date. The window in the attic front has been changed to a jalousie type. The porch decking has been largely replaced and a balustrade has been added.

National Register of Historic Places Continuation Sheet

Section number <u>8</u> Page <u>3</u> James Riley Josselyn House, East Lake Weir, Marion Co., FL

SUMMARY:

The James Riley Josselyn House at Eastlake, Marion County, Florida, is locally significant under **Criterion A** in the area of **Exploration and Settlement** because of its association with the early development of Eastlake. The house is also locally significant under **Criterion C** as an early surviving example of the substantial, frame vernacular houses that were being constructed by grove owners in the late nineteenth century. The Josselyn House contributes to the **Early Residences of Rural Marion County, Florida** Multiple Property Listing under Associated Context Marion County, 1847-1900 and Associated Property Type F.1, Residential Buildings: c1870-c1940.

STATEMENT OF SIGNIFICANCE:

James Riley Josselyn was one of Marion County's most successful citrus growers during the late nineteenth century. Josselyn and his brother were the first settlers of Eastlake, when they arrived in 1874. Like many early settlers of Marion County, the Josselyn brothers were from the North. They were natives of Brookfield, Massachusetts. Upon his arrival in Florida, James Josselyn applied for and received a one hundred sixty acre homestead tract.

Located on the east bank of Lake Weir, Eastlake, like much of the surrounding area, began sustantive development after the arrival of the Florida Southern Railway during the early 1880s. By this time, Josselyn had planted several groves, and in 1885 he employed B. B. Whitman, a local carpenter and builder, to construct this house. Among his contributions to the citrus industry was the development of the Josselyn Grapefruit. Gradually Josselyn sold small parcels of his land to other pioneer settlers of Eastlake, and finally sold one hundred and fifty acres to Samuel Hodgson, a major real estate developer. Josselyn retained the three acre parcel, on which the house still stands.

The Josselyn House is one of the best surviving examples of the grove houses built around Lake Weir during the late nineteenth century. With only minor alteration, it retains its integrity of location, setting and design, and continues to exhibit the quality of workmanship and materials that reflect its historic association with the early development of East Lake Weir and Marion County.

National Register of Historic Places Continuation Sheet

Section number _____9 Page ___4 James Riley Josselyn House, East Lake Weir, Marion Co., FL

Bibliography

- B. B. Whitman, Sr. to J. R. Josselyn, Eastlake, March 31, 1885. Carpenter's invoice for construction of the James Riley Josselyn House.
- Florida State Gazetteer and Business Directory, 1886-1887, Vol. 1. South Publishing Co., 1887.
- Marion County. Clerk of the Circuit Court. Deed Books. Marion County Courthouse, Ocala, Florida.
- Marion County. Clerk of the Circuit Court. Plat Books. Marion County Courthouse, Ocala, Florida.
- Marion County. Tax Assessor. Tax Rolls. Marion County Courthouse, Ocala, Florida.
- Ott, Eloise Robinson and Louise Hickman Chazel. <u>Ocala Country:</u> <u>Kingdom of the Sun, A History of Marion County, Florida</u>. Ocala, FL: Marion Publishers, Inc., 1966.

Shackleford, T. M. Lake Weir, Florida. Self-published, 1883.

National Register of Historic Places Continuation Sheet

		Photos 6
Section num	ber	James Riley Josselyn House, East Lake Weir, Marion Co., FL
1	2) 3) 4) 5) 6)	James Riley Josselyn House, 13845 Alt. U.S. 27 East Lake Weir, Marion County, Florida Paul Weaver August 1990 Historic Property Associates, St. Augustine, FL Setting, showing main (W) elevation, facing E 1 of 10
Items	5 1-	-5 are the same for the remaining photographs.
2		Main (W) elevation, facing E 2 of 10
3		E (rear) elevation, facing W 3 of 10
4		N elevation, facing S 4 of 10
5		S elevation, showing kitchen wing, facing N 5 of 10
6		Main entrance on W elevation, facing E 6 of 10
7		First floor stairhall, entrance detail, facing E 7 of 10
8		Living Room, showing fireplace and mantel 8 of 10
9		First floor stairhall and stairway 9 of 10
10		Noncontributing outbuilding on W side of property 10 of 10

National Register of Historic Places Continuation Sheet

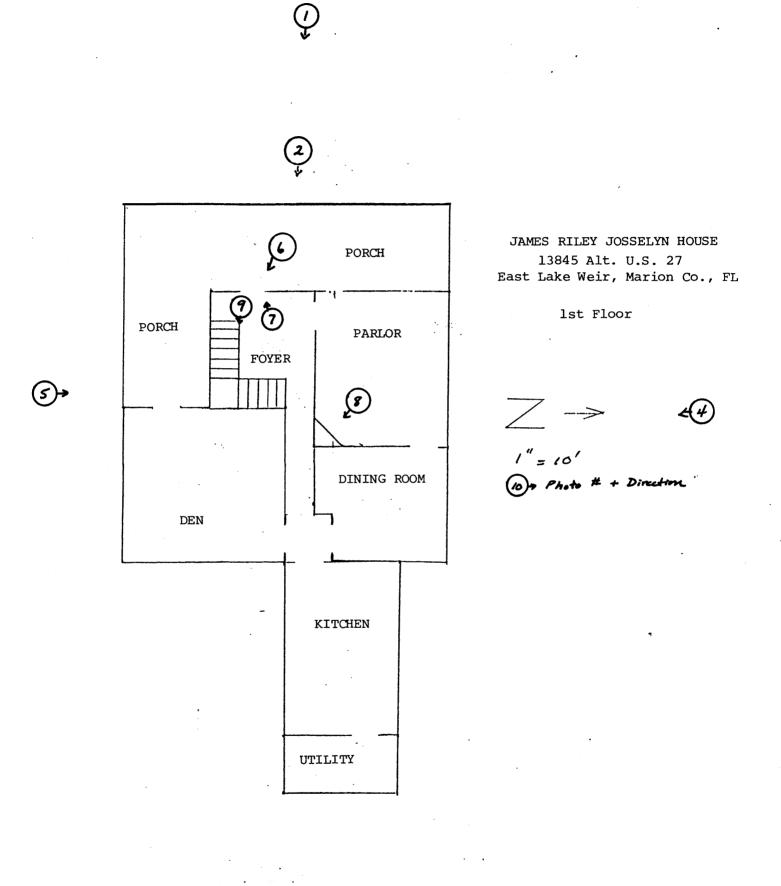
Section number 10 Page 5 James Riley Josselyn House, East Lake Weir, Marion Co., FL

VERBAL BOUNDARY DESCRIPTION

The boundaries of the James Riley Josselyn House encompass a three acre tract described as parcel #49198, Marion County Property Appraisor's records. The legal description is as follows: Section 9 Township 17, Range 24, commencing 12 1/2 chains N of SE corner, Thence W. 20 chains, N 3 chns., E 20 chns, S 3chs Ex E 652.31 ft.

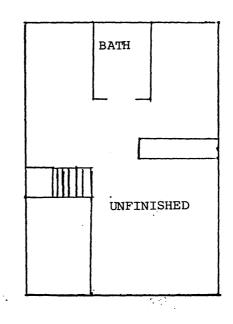
BOUNDARY JUSTIFICATION

The boundaries are based on the historic division of the property. The present boundaries encompass a land area which has been transferred intact to a series of land owners since the parcel was first developed during the mid-1880s.



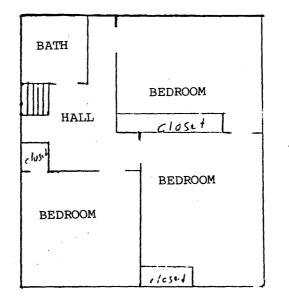
Č

(3



Attic

∠ → |''= 10'



2nd Floor

JAMES RILEY JOSSELYN HOUSE 13845 Alt. U.S. 27 East Lake Weir, Marion Co., FL