


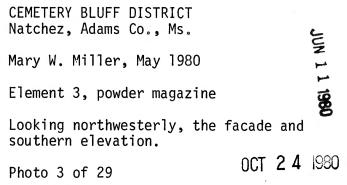
```
CEMETERY BLUFF DISTRICT
Natchez, Adams Co., Ms.
Library of Congress (Drawer 138, Sheet 39)
Map of the Defenses of Natchez and Vicinity,
Capt. John M. Wilson, Chief Engineer, ...
1864
```

OCT 2 4 1980 Photo 1 of 29



CEMETERY BLUFF DISTRICT Natchez, Adams Co., Ms. 星 Mary W. Miller, May 1980 Element 1 Looking southwesterly, the facade and eastern elevation. OCT 24 1980 Photo 2 of 29







```
CEMETERY BLUFF DISTRICT
Natchez, Adams Co., Ms.
```

Mary w. Miller, May 1980 Looking southwesterly, 1st Zurhellen plat of

Natchez City Cemetery (element 14) with Weymouth Hall (element 13) and Charity Hospital (element 6) in the distance.

nct 2 4 1980 Photo 4 of 29



```
OBEL I I NUL
Natchez, Adams Co., Ms.
Mary W. Miller, May 1980
Looking northwesterly, a cistern house of the
Natchez City Cemetery and the Fields Addition
```

CEMETERY BLUFF DISTRICT


of the cemetery beyond.

Photo 5 of 29



aser I I MUL CEMETERY BLUFF DISTRICT Natchez, Adams Co., Ms. Mary W. Miller, May 1980 OCT 2 4 1980 Looking northerly, the Fields Addition of the

Natchez City Cemetery in the foreground. In the background are The Gardens, element 30, (right); 28 Cemetery Road, element 27, (left front); and Kings Daughter's Home, element 29, (left rear). Photo 6 of 29



```
CEMETERY BLUFF DISTRICT
Natchez, Adams Co., Miss.

Mary W. Miller, May 1980
```

Looking southwesterly, from a point on Jewish Hill in the Natchez City Cemetery, the Mississippi River.

Photo 7 of 29

nct 2 4 1980



```
CEMETERY BLUFF DISTRICT
                              OCT 24 1980
Natchez, Adams Co., Miss.
Mary W. Miller, May 1980
```

Looking northwesterly, Plat 2 (right), Plat 3 (left), and one of the paved avenues of the Natchez City Cemetery. OSEL T T HAY

(Photo 8 of 29)



```
JOHN T T 1980
Natchez, Adams Co., Miss.
Mary W. Miller, May 1980
Looking northwesterly, the facade and souther-
ly elevation of 20 Cemetery Road (element #24).
```

CEMETERY BLUFF DISTRICT

Photo 9 of 29

OCT 2 4 1980



DBGL I I NUL Natchez, Adams Co., Miss. Mary W. Miller, May 1980 Looking westerly, the facade of 10 Cemetery Road (element # 19).

CEMETERY BLUFF DISTRICT

Photo 10 of 29 OCT 2 4 1980



CEMETERY BLUFF DISTRICT
Natchez, Adams Co., Miss.

0861 1 NOT

Looking easterly, the facade of the Shelter House of the Natchez City Cemetery.

Photo 11 of 29

Mary W. Miller, May 1980

nct **2 4** 1980




CEMETERY BLUFF DISTRICT Natchez, Adams Co., Miss.

Mary W. Miller, May 1980

Looking southeasterly, the Learned mausoleum located on the westerly edge of the Case Addition in the Natchez City Cemetery.

Photo 12 of 29



CEMETERY BLUFF DISTRICT
Natchez, Adams Co., Miss.
Mary W. Miller, May 1980

Looking southwesterly, Charity Hospital (element 6) in the background and the 2nd Zurhellen plat of the Natchez City Cemetery in the foreground.

Photo 13 of 29



```
CEMETERY BLUFF DISTRICT
Natchez, Adams Co., Miss.

Mary W. Miller, May 1980
```

Looking northeasterly, the bronze monument of the Andrew Brown, Jr. plot in Plat 2 of the Natchez City Cemetery.

Photo 14 of 29 **JUN 1 1980**



THE CEMETERY BLUFF DISTRICT Natchez, Adams Co., Miss.

Mary W. Miller, May 1980

Looking southerly, Plat 2 in the foreground and Plat 1 with its wooded bayou in the background. Tall monument to the far left was created by Natchez sculptor Edwin Lyon for Dr. McPheeters.

Photo 15 of 29



CEMETERY BLUFF DISTRICT Natchez, Adams Co., Miss. OCT 2 4 1980

Mary W. Miller, May 1980

Looking southwesterly, the tombstone of Mrs. Robert Rawes sculpted by her husband Robert Rawes located in Plat 3 of the Natchez City Cemetery. Charity Hospital in background.


Photo 16 of 29 **JUN 1 1 7980**



Natchez, Adams Co., Ms. OCT 24 1980
Mary W. Miller, May 1980

CEMETERY BLUFF DISTRICT

Looking northeasterly, the bronze bust sculpted by Hathaway atop the tombstone of Negro Louis Winston, a clerk during Reconstruction. Located in Sullivan's Addition of the Natchez City Cemetery. Photo 17 of 29



CEMETERY BLUFF DISTRICT Natchez, Adams Co., Ms.

OCT 24 1980

Mary W. Miller, May 1980

Looking easterly, the facade of The Gardens located at 35 Cemetery Road (element # 30). DBBI I I WAL

Photo 18 of 29



CEMETERY BLUFF DISTRICT The I I been Natchez, Adams Co., Ms. Mary W. Miller, May 1980 Looking northwesterly, the Natchez National

Cemetery with its grassed, circular burial mound in the background.

Photo 19 of 29

OCT 2 4 1980



CEMETERY BLUFF DISTRICT OBEL I I HUR Natchez, Adams Co., Ms. Mary W. Miller, May 1980 Looking northwesterly, the office/residence of the Natchez National Cemetery with the cemetery evident in the background.

the cemetery evident in the background.

Photo 20 of 29

OCT 24 1980



OBEL T T WAL CEMETERY BLUFF DISTRICT Natchez. Adams Co., Ms. Mary W. Miller, May 1980 Looking northwesterly, the facade and part of the southerly elevation of 60 Cemetery Road (element #35).

(element # 35).

Photo 21 of 29

OCT 2 4 1980



```
17 J 1380
Natchez, Adams Co., Ms.
Mary W. Miller, May 1980
Looking northeasterly, the cast-iron mauso-
leum located in the Helm plot in Plat 3 of
```

CEMETERY BLUFF DISTRICT

the Natchez City Cemetery. Photo 22 of 29 OCT 2 4 1980



Natchez, Adams Co., Ms. OCT 24 1980 Mary W. Miller, May 1980

Looking northwesterly, the Salvo monument, sculpted and ordered from Italy, located in Catholic Hill.

Photo 23 of 29

CEMETERY BLUFF DISTRICT



```
Natchez, Adams Co., Ms.

Mary W. Miller, May 1980 OCT 2 4 1980
```

CEMETERY BLUFF DISTRICT

Looking westerly, the Lisso tombstone sculpted by A. Weiblen, New Orleans, La., located at the western edge of Jewish Hill in the Natchez City Cemetery with the Mississippi River in the background. JUN 1 1 1980 Photo 24 of 29



Natchez, Adams Co., Ms.

OCT 2 4 1980

Mary W. Miller, May 1980

CEMETERY BLUFF DISTRICT

Photo 25 of 29

Looking southwesterly, the Schwartz monument located in the center of the 1st Zurhellen Addition of the Natchez City Cemetery with Weymouth Hall visible in the background.

JUN 1 1 1980



Natchez, Adams Co., Ms.

OCT 24 1980

Mary W. Miller, May 1980

Looking northerly, the cast-iron fountain

CEMETERY BLUFF DISTRICT

located adjacent to the Schwartz monument in the center of the 1st Zurhellen Addition of the Natchez City Cemetery with the terraced bank of Jewish Hill at the rear.


Photo 26 of 29

JUN 1 1 1000



CEMETERY BLUFF DISTRICT Natchez, Adams Co., Ms. OCT 24 1930 Mary W. Miller, May 1980 Looking westerly, a tombstone of the type found more commonly in Plat 1 of the Natchez City Cemetery. This stone marks the grave of Alexander Hardie, brother of Natchez architect James Hardie.

Photo 27 of 29




CEMETERY BLUFF DISTRICT OCT 24 1980 Natchez, Adams Co., Ms. Mary W. Miller, May 1980 Looking westerly, the facade of 4 Cemetery

Road (element # 17) showing vernacular bracketed trim.

Photo 28 of 29

WH 1 1 1980



```
CEMETERY BLUFF DISTRICT
Natchez, Adams Co., Ms.

Mary W. Miller, May 1980
```

Looking westerly, the facade of 800 Maple Street (element # 4), an intrusive element within the district.

Photo 29 of 29

OCT 2 4 1980