


Form No. 10-301a (Rev. 10-74)

> UNITED STATES DEPARTMENT OF THE INTERIOR NATIONAL PARK SERVICE

NATIONAL REGISTER OF HISTORIC PLACES PROPERTY PHOTOGRAPH FORM



SEE INSTRUCTIONS IN HOW TO COMPLETE NATIONAL REGISTER FORMS TYPE ALL ENTRIES -- ENCLOSE WITH PHOTOGRAPH

1 NAME

HISTORIC BONNEYVILLE MILLS

AND/OR COMMON BONNEYVILLE MILLS

 2
 LOCATION
 2.5 Miles east of Bristol on County Road 131, between State Road 120

 and County Road 9. Northwest Quarter Section 30, Township 38 North, Range 7 East, York

 Townhy, Elkhart County
 X_VICINITY OF

 Bristol
 COUNTY

 State

 Indiana

PHOTO REFERENCE

PHOTO CREDIT LEROY TROYER AND ASSOCIATES

DATE OF PHOTO February 1975

NEGATIVE FILED AT LeRoy Troyer and Associates

112-1/2 Lincolnway East, Mishawaka, Indiana 46544

IDENTIFICATION

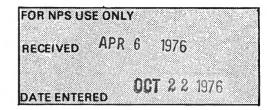
DESCRIBE VIEW, DIRECTION, ETC. IF DISTRICT, GIVE BUILDING NAME & STREET South Elevation of Bonneyville Mills. Photograph taken on South Side of Mill Race looking North. View of flume gates.



Form No. 10-301a (Rev. 10-74)

> UNITED STATES DEPARTMENT OF THE INTERIOR NATIONAL PARK SERVICE

NATIONAL REGISTER OF HISTORIC PLACES PROPERTY PHOTOGRAPH FORM



SEE INSTRUCTIONS IN HOW TO COMPLETE NATIONAL REGISTER FORMS TYPE ALL ENTRIES -- ENCLOSE WITH PHOTOGRAPH

1 NAME

HISTORIC BONNEYVILLE MILLS

AND/OR COMMON BONNEYVILLE MILLS

PHOTO REFERENCE

PHOTO CREDIT LEROY TROYER AND ASSOCIATES

DATE OF PHOTO June 1975

NEGATIVE FILED AT LeRoy Troyer and Associates

112-1/2 Lincolnway East, Mishawaka, Indiana 46544

IDENTIFICATION


DESCRIBE VIEW, DIRECTION, ETC. IF DISTRICT, GIVE BUILDING NAME & STREET Interior photo of mill and grind stone - main visitor area. Photo taken on first floor level at north end of main structure looking south. West grind stone at center with water powered ground corn sieve (cleaner) at right in photo. Visitor



Form No. 10-301a (Rev. 10-74)

UNITED STATES DEPARTMENT OF THE INTERIOR NATIONAL PARK SERVICE

NATIONAL REGISTER OF HISTORIC PLACES PROPERTY PHOTOGRAPH FORM



SEE INSTRUCTIONS IN HOW TO COMPLETE NATIONAL REGISTER FORMS TYPE ALL ENTRIES -- ENCLOSE WITH PHOTOGRAPH

1 NAME

HISTORIC BONNEYVILLE MILLS

AND/OR COMMON BONNEYVILLE MILLS

LOCATION 2.5 miles east of Bristol on County Road 131, between State Road 120 and County Road 9. Northwest Quarter Section 30, Township 38 North, Range 7 East, Yorkownship, Elkhart County X_VICINITY OF COUNTY STATE

Bristol

Elkhert Indiana



PHOTO REFERENCE

PHOTO CREDIT LEROY TROYER AND ASSOCIATES

DATE OF PHOTO June 1975

NEGATIVE FILED AT LeRoy Troyer and Associates

112-1/2 Lincolnway East, Mishawaka, Indiana 46544



IDENTIFICATION

DESCRIBE VIEW, DIRECTION, ETC. IF DISTRICT, GIVE BUILDING NAME & STREET PHOTO NO. 3 West elevation of Bonneyville Mills. Photo shows original stone foundation as restored and lower level entrance for visitors.