


Photographer: Pamela Kennedy Date: July, 1980

Rhode Island Historical Preservation Negative:


Commission

Albion Mill, School Street from the east. View:



Photographer: Kay Westhues Date: June, 1981

View: Albion Mill Gatehouse (c. 1916) from the south.



Photographer: Susan Dynes Date: November 1981

Negative: Rhode Island Historical Preservation

Commission


View: Albion Blackstone Canal Bridge from the south.

Photo #3.



Photographer: Susan Dynes Date: November, 1981

View: Albion Blackstone River Bridge from the southwest.




Photographer: Susan Dynes Date: November, 1981

Negative: Rhode Island Historical Preservation

Commission

View: Saint Ambrose Church (1895 et seq.)
191 School Street, from the south.



Photographer: Susan Dynes Date: November, 1981

View: The Long House (1840's), 41-45 Main Street, from the southwest



Photographer: Susan Dynes Date: November, 1981

Negative: R.I. Historical Preservation Commission

Albion Mill Houses, (c. 1880), 67, 61 and 55 School Street, from the southwest. View:



Photographer: Susan Dynes Date: November, 1981

View: Albion Mill Houses, 49 School Street (c. 1910) 41 School Street (c. 1908), from the southwest



Photographer: Susan Dynes Date: November, 1981

Negative: R.I. Historical Preservation Commission

Albion Mill Houses (1949), 28, 36 and 42 Berkshire Drive, from the east. View:



Photographer: Susan Dynes Date: November, 1981

View: General view up School Street from the

east.