

UNITED STATES DEPARTMENT OF THE INTERIOR NATIONAL PARK SERVICE

NATIONAL REGISTER OF HISTORIC PLACES PROPERTY PHOTOGRAPH FORM

FOR NPS USE ONLY

RECEIVED JUL 1 5 1975

DATE ENTERED JUL 3 0 1975

SEE INSTRUCTIONS IN HOW TO COMPLETE NATIONAL REGISTER FORMS

TYPE ALL ENTRIES -- ENCLOSE WITH PHOTOGRAPH

1 NAME

HISTORIC

Licking Riverside Historic District

AND/OR COMMON

Same

2 LOCATION

CITY, TOWN

__VICINITY OF

COUNTY

STATE

Covington

Kenton

Kentucky

3 PHOTO REFERENCE

PHOTO CREDIT

DATE OF PHOTO

Charles B. Eilerman

1975

NEGATIVE FILED AT

22 Swain Court, Covington, Kentucky

4 IDENTIFICATION

DESCRIBE VIEW, DIRECTION, ETC. IF DISTRICT, GIVE BUILDING NAME & STREET

PHOTO NO.

View of Licking River looking toward the



UNITED STATES DEPARTMENT OF THE INTERIOR NATIONAL PARK SERVICE

NATIONAL REGISTER OF HISTORIC PLACES PROPERTY PHOTOGRAPH FORM

FOR NPS USE ONLY

RECEIVED JUL 15 1975

JUL 3 0 1975

SEE INSTRUCTIONS IN HOW TO COMPLETE NATIONAL REGISTER FORMS

TYPE ALL ENTRIES -- ENCLOSE WITH PHOTOGRAPH

NAME HISTORIC Licking Riverside Historic District AND/OR COMMON Same LOCATION VICINITY OF COUNTY STATE CITY, TOWN Covington Kentucky Kenton **PHOTO REFERENCE** DATE OF PHOTO PHOTO CREDIT Charles B. Eilerman 1975 NEGATIVE FILED AT 22 Swain Court, Covington, Kentucky

4 IDENTIFICATION

DESCRIBE VIEW, DIRECTION, ETC. IF DISTRICT, GIVE BUILDING NAME & STREET

PHOTO NO.

2

Senator Richard P. Ernst House on corner of Fourth and Garrard Streets,



UNITED STATES DEPARTMENT OF THE INTERIOR NATIONAL PARK SERVICE

NATIONAL REGISTER OF HISTORIC PLACES PROPERTY PHOTOGRAPH FORM

FOR NPS USE ONLY

RECEIVED JUL 1 5 1975

DATE ENTERED JUL 3 0 1975

SEE INSTRUCTIONS IN HOW TO COMPLETE NATIONAL REGISTER FORMS

TYPE ALL ENTRIES -- ENCLOSE WITH PHOTOGRAPH

1	NAME
-	

HISTORIC

Licking Riverside Historic District

AND/OR COMMON

Same

2 LOCATION

Covington

CITY, TOWN

_VICINITY OF

COUNTY

STATE

Kenton

Kentucky

3 PHOTO REFERENCE

PHOTO CREDIT

DATE OF PHOTO

Charles B. Eilerman

1975

22 Swain Court, Covington, Ky

4 IDENTIFICATION

DESCRIBE VIEW, DIRECTION, ETC. IF DISTRICT, GIVE BUILDING NAME & STREET

Richard P. Ernst House facing east on Garrard Street.

PHOTO NO.



UNITED STATES DEPARTMENT OF THE INTERIOR NATIONAL PARK SERVICE

NATIONAL REGISTER OF HISTORIC PLACES PROPERTY PHOTOGRAPH FORM

FOR NPS USE ONLY

RECEIVED JUL 15 1975

DATE ENTERED JUL 3 0 1975

SEE INSTRUCTIONS IN HOW TO COMPLETE NATIONAL REGISTER FORMS	
TYPE ALL ENTRIES ENCLOSE WITH PHOTOGRAPH	

1 NAME

HISTORIC

Licking Riverside Historic District

AND/OR COMMON

Same

2 LOCATION

CITY, TOWN

_VICINITY OF

COUNTY

STATE

Covington

Kenton

Kentucky

3 PHOTO REFERENCE

PHOTO CREDIT

Charles B. Eilerman

NEGATIVE FILED AT

DATE OF PHOTO

1975

22 Swain Court, Covinston, Kentucky

4 IDENTIFICATION

DESCRIBE VIEW, DIRECTION, ETC. IF DISTRICT, GIVE BUILDING NAME & STREET

PHOTO NO.

Southward view of east side of Garrard Street between Fourth and Fifth Streets.



UNITED STATES DEPARTMENT OF THE INTERIOR
NATIONAL PARK SERVICE

NATIONAL REGISTER OF HISTORIC PLACES PROPERTY PHOTOGRAPH FORM

RECEIVED JUL 1 5 1975

SEE INSTRUCTIONS IN HOW TO COMPLETE NATIONAL REGISTER FORMS

TYPE ALL ENTRIES -- ENCLOSE WITH PHOTOGRAPH

1 NAME

HISTORIC

Licking Riverside Historic District

AND/OR COMMON

Same

2 LOCATION

CITY, TOWN

_VICINITY OF

COUNTY

STATE

Covington

Kenton

Kentucky.

3 PHOTO REFERENCE

PHOTO CREDIT

DATE OF PHOTO

DATE ENTERED

Charles B. Eilerman

1975

22 Swain Street Covington Kentucky

IDENTIFICATION

DESCRIBE VIEW, DIRECTION, ETC. IF DISTRICT, GIVE BUILDING NAME & STREET

PHOTO NO.

Galvin-Averbeck House (c. 1885) facing east on Garrard Street.



> UNITED STATES DEPARTMENT OF THE INTERIOR NATIONAL PARK SERVICE

NATIONAL REGISTER OF HISTORIC PLACES PROPERTY PHOTOGRAPH FORM

FOR NPS USE ONLY

RECEIVED JUL 1 5 1975

DATE ENTERED

JUL 3 0 1975

SEE INSTRUCTIONS IN HOW TO COMPLETE	
TYPE ALL ENTRIES IENCLO	OSE WITH PHOTOGRAPH

NAME

HISTORIC

Licking Riverside Historic District

AND/OR COMMON

Same

LOCATION

CITY, TOWN

VICINITY OF

COUNTY

STATE

Covington

Kenton

Kentucky

PHOTO REFERENCE

PHOTO CREDIT

DATE OF PHOTO

Charles B. Eilerman

1975

NEGATIVE FILED AT

22 Swain Court, Covington, Ky.

IDENTIFICATION

DESCRIBE VIEW, DIRECTION, ETC. IF DISTRICT, GIVE BUILDING NAME & STREET

PHOTO NO.

Judge Tracy House (undergoing restoration) facing east on Garrard Street



UNITED STATES DEPARTMENT OF THE INTERIOR NATIONAL PARK SERVICE

NATIONAL REGISTER OF HISTORIC PLACES PROPERTY PHOTOGRAPH FORM

FOR NPS USE ONLY

RECEIVED JUL 15 1975

DATE ENTERED JUL 3 0 1975

SEE INSTRUCTIONS IN HOW TO COMPLETE NATIONAL REGISTER FORMS

TYPE ALL ENTRIES -- ENCLOSE WITH PHOTOGRAPH

1 NAME

HISTORIC

Licking Riverside Historic District

AND/OR COMMON

Same

2 LOCATION

CITY, TOWN

__VICINITY OF

COUNTY

STATE

Covington

Kenton

Kentucky

3 PHOTO REFERENCE

PHOTO CREDIT

Charles B. Eilerman

NEGATIVE FILED AT

DATE OF PHOTO

1975


22 Swain Court, Covington, Ky,

IDENTIFICATION

DESCRIBE VIEW, DIRECTION, ETC. IF DISTRICT, GIVE BUILDING NAME & STREET

PHOTO NO.

Maurice Galvin House on corner of Fifth and Garrard Streets.



UNITED STATES DEPARTMENT OF THE INTERIOR NATIONAL PARK SERVICE

NATIONAL REGISTER OF HISTORIC PLACES PROPERTY PHOTOGRAPH FORM

FOR NPS USE ONLY

RECEIVEDIN 15 1975

DATE ENTERED

JUL 3 0 1975

SEE INSTRUCTIONS IN HOW TO COMPLETE NATIONAL REGISTER FORMS TYPE ALL ENTRIES -- ENCLOSE WITH PHOTOGRAPH

1 NAME

HISTORIC

Licking Riverside Historic District

AND/OR COMMON

Same

2 LOCATION

CITY, TOWN

_VICINITY OF

COUNTY

STATE

Covington

Kenton

Kentucky

3 PHOTO REFERENCE

PHOTO CREDIT

DATE OF PHOTO

Charles B. Eilerman

1975

NEGATIVE FILED AT

22 Swain Court, Covington, Kv

IDENTIFICATION

DESCRIBE VIEW, DIRECTION, ETC. IF DISTRICT, GIVE BUILDING NAME & STREET

PHOTO NO.

8

Jonathan David Hearne House facing west at intersection of Fifth and Garrard Streets.



UNITED STATES DEPARTMENT OF THE INTERIOR
NATIONAL PARK SERVICE

NATIONAL REGISTER OF HISTORIC PLACES PROPERTY PHOTOGRAPH FORM

FOR NPS USE ONLY

RECEIVED JUL 15 1975

DATE ENTERED JUL 3 0 1975

SEE INSTRUCTIONS IN HOW TO COMPLETE NATIONAL REGISTER FORMS

TYPE ALL ENTRIES -- LENCLOSE WITH PHOTOGRAPH

1 NAME

HISTORIC

Licking Riverside Historic District

AND/OR COMMON

Same

2 LOCATION

CITY, TOWN

Covington

___VICINITY OF

Kenton

Kentucky

3 PHOTO REFERENCE

PHOTO CREDIT

DATE OF PHOTO

1974

Charles B. Eilerman
22 Swain Court, Covington, Ky.

IDENTIFICATION

DESCRIBE VIEW, DIRECTION, ETC. IF DISTRICT, GIVE BUILDING NAME & STREET

рното NO. 8a

Jonathan David Hearne House facing west at intersection of Fifth and Garrard Streets.



> UNITED STATES DEPARTMENT OF THE INTERIOR NATIONAL PARK SERVICE

NATIONAL REGISTER OF HISTORIC PLACES PROPERTY PHOTOGRAPH FORM

FOR NPS USE ONLY RECEIVED JUL 15 1975 JUL 3 0 1975 DATE ENTERED

SEE INSTRUCTIONS IN HOW TO COMPLETE NATIONAL REGISTER FORMS TYPE ALL ENTRIES -- IENCLOSE WITH PHOTOGRAPH

NAME

Licking Riverside Historic District

AND/OR COMMON Same

LOCATION

CITY, TOWN

VICINITY OF

COUNTY

STATE

Kenton

Kentucky

Covington **PHOTO REFERENCE**

PHOTO CREDIT

Charles B. Eilerman

NEGATIVE HILLUAT

22 Swain Court, Covington, Ky.

DATE OF PHOTO

1975

IDENTIFICATION

DESCRIBE VIEW, DIRECTION, ETC. IF DISTRICT, GIVE BUILDING NAME & STREET

John P. Ernst House (undergoing restoration) facing east

on Garrard Street.



UNITED STATES DEPARTMENT OF THE INTERIOR NATIONAL PARK SERVICE

NATIONAL REGISTER OF HISTORIC PLACES PROPERTY PHOTOGRAPH FORM

FOR NPS USE ONLY

RECEIVED JUL 15 1975

DATE ENTERED JUL 3 0 1975

SEE INSTRUCTIONS IN HOW TO COMPLETE NATIONAL REGISTER FORMS TYPE ALL ENTRIES -- ENCLOSE WITH PHOTOGRAPH

1 NAME

HISTORIC

Licking Riverside Historic District

AND/OR COMMON

Same

2 LOCATION

CITY, TOWN

__VICINITY OF

COUNTY

STATE

Covington

Kenton

Kentucky

3 PHOTO REFERENCE

PHOTO CREDIT

Charles B. Eilerman

NEGATIVE FILED AT

22 Swain Court, Covington, Kentucky

DATE OF PHOTO

1975

4 IDENTIFICATION

DESCRIBE VIEW, DIRECTION, ETC. IF DISTRICT, GIVE BUILDING NAME & STREET

PHOTO NO. 10

Southward view of west side of Garrard Street between Fifth and Sixth Streets.



Form No. 10-301a

UNITED STATES DEPARTMENT OF THE INTERIOR
NATIONAL PARK SERVICE

NATIONAL REGISTER OF HISTORIC PLACES PROPERTY PHOTOGRAPH FORM

FOR NPS USE ONLY

RECEIVED JUL 15 1975

DATE ENTERED JUL 3 0 1975

SEE INSTRUCTIONS IN HOW TO COMPLETE NATIONAL REGISTER FORMS

TYPE ALL ENTRIES -- ENCLOSE WITH PHOTOGRAPH

1 NAME

HISTORIC

Licking Riverside Historic District

AND/OR COMMON

Same

2 LOCATION

CITY, TOWN

_VICINITY OF

COUNTY

STATE

Covington

Kenton

Kentucky

3 PHOTO REFERENCE

PHOTO CREDIT

DATE OF PHOTO

Charles B. Eilerman

1975

22 Swain Court, Covington, Ky

4 IDENTIFICATION

DESCRIBE VIEW, DIRECTION, ETC. IF DISTRICT, GIVE BUILDING NAME & STREET

PHOTO NO. 11

Two houses on west side of Garrard Street (Eilerman house to the right).



UNITED STATES DEPARTMENT OF THE INTERIOR NATIONAL PARK SERVICE

NATIONAL REGISTER OF HISTORIC PLACES PROPERTY PHOTOGRAPH FORM

FOR NPS USE ONLY

RECEIVED
JUL 1 5 1975

DATE ENTERED JUL 3 0 1975

SEE INSTRUCTIONS IN HOW TO COMPLETE NATIONAL REGISTER FO	
TYPE ALL ENTRIES ENCLOSE WITH PHOTOGRAPH	

1 NAME

HISTORIC

Licking Riverside Historic District

AND/OR COMMON

Same

2 LOCATION

CITY TOWN

__VICINITY OF

COUNTY

STATE

Covington

Kenton

Kentucky

3 PHOTO REFERENCE

PHOTO CREDIT

DATE OF PHOTO

Charles B. Eilerman

1975

22 Swain Court, Covington, Ky.

4 IDENTIFICATION

DESCRIBE VIEW, DIRECTION, ETC. IF DISTRICT, GIVE BUILDING NAME & STREET

PHOTO NO.

Northward view of west side of Garrard Street from Sixth almost to Fourth Street.



UNITED STATES DEPARTMENT OF THE INTERIOR NATIONAL PARK SERVICE

NATIONAL REGISTER OF HISTORIC PLACES PROPERTY PHOTOGRAPH FORM

RECEIVED JUL 15 1975

DATE ENTERED MIN S 9 1975

SEE INSTRUCTIONS IN HOW TO COMPLETE NATIONAL REGISTER FORMS

TYPE ALL ENTRIES -- ENCLOSE WITH PHOTOGRAPH

1 NAME

HISTORIC

Licking Riverside Historic District

AND/OR COMMON

Same

2 LOCATION

COVINGTON

_VICINITY OF

COUNTY

STATE

Kenton

Kentucky

3 PHOTO REFERENCE

PHOTO CREDIT

Charles B. Eilerman

NEGATIVE FILED AT

22 Swain Court, Covington, Ky.

DATE OF PHOTO

1975

4 IDENTIFICATION

DESCRIBE VIEW, DIRECTION, ETC. IF DISTRICT, GIVE BUILDING NAME & STREET

PHOTO NO.

Building on southeast corner of Sixth and Garrard Streets.



UNITED STATES DEPARTMENT OF THE INTERIOR NATIONAL PARK SERVICE

NATIONAL REGISTER OF HISTORIC PLACES PROPERTY PHOTOGRAPH FORM

RECEIVED JUL 15 1975

D'ATE ENTERED JUL 3 0 1975

SEE INSTRUCTIONS IN HOW TO COMPLETE NATIONAL REGISTER FORMS

TYPE ALL ENTRIES -- ENCLOSE WITH PHOTOGRAPH

1 NAME

HISTORIC

Licking Riverside Historic District

AND/OR COMMON

Same

2 LOCATION

CITY, TOWN

__VICINITY OF

COUNTY

STATE Kentucky

3 PHOTO REFERENCE

PHOTO CREDIT Charles B. Eilerman

Covington

DATE OF PHOTO 1975

NEGATIVE FILED AT 22 Swain Court, Covington, Kentucky

4 IDENTIFICATION

DESCRIBE VIEW, DIRECTION, ETC. IF DISTRICT, GIVE BUILDING NAME & STREET

РНОТО NO. 14

Appel House (c. 1900), faces west on Garrard Street. Undergoing restoration.



> UNITED STATES DEPARTMENT OF THE INTERIOR NATIONAL PARK SERVICE

NATIONAL REGISTER OF HISTORIC PLACES PROPERTY PHOTOGRAPH FORM

FOR NPS USE ONLY RECEIVED III 15 1975 JUL 3 0 1975

SEE INSTRUCTIONS IN HOW TO COMPLETE NATIONAL REGISTER FORMS TYPE ALL ENTRIES -- ENCLOSE WITH PHOTOGRAPH

NAME

HISTORIC

Licking Riverside Historic District

AND/OR COMMON

Same

LOCATION

CITY, TOWN

VICINITY OF

COUNTY Kenton

STATE Kentucky

PHOTO REFERENCE

PHOTO CREDIT Charles B. Eilerman

Covington

1975 DATE OF PHOTO

DATE ENTERED

NEGATIVE FILED AT 22 Swain Court, Covington, Kentucky

IDENTIFICATION

DESCRIBE VIEW, DIRECTION, ETC. IF DISTRICT, GIVE BUILDING NAME & STREET

РНОТО NO. 15

Home for Aged and Indigent Women on corner of Seventh and Garrard facing south.



UNITED STATES DEPARTMENT OF THE INTERIOR NATIONAL PARK SERVICE

NATIONAL REGISTER OF HISTORIC PLACES PROPERTY PHOTOGRAPH FORM

FOR NPS USE ONLY

RECEIVEDUL 15 1975

DATE ENTERED JUL 8 0 1875

SEE INSTRUCTIONS IN HOW TO COMPLETE NATIONAL REGISTER FORMS

TYPE ALL ENTRIES -- ENCLOSE WITH PHOTOGRAPH

1 NAME

HISTORIC

Licking Riverside Historic District

AND/OR COMMON Same

2 LOCATION

CITY, TOWN

__VICINITY OF

COUNTY

STATE

Kentucky

3 PHOTO REFERENCE

Covington

PHOTO CREDIT Charles B. Eilerman

DATE OF PHOTO 1975

NEGATIVE FILED AT 22 Swain Court, Covington, Kentucky

4 IDENTIFICATION

DESCRIBE VIEW, DIRECTION, ETC. IF DISTRICT, GIVE BUILDING NAME & STREET

PHOTO NO. 16

Northward view of east side of Garrard between 7th and 6th.



UNITED STATES DEPARTMENT OF THE INTERIOR
NATIONAL PARK SERVICE

NATIONAL REGISTER OF HISTORIC PLACES PROPERTY PHOTOGRAPH FORM

FOR NPS USE ONLY

RECEIVED JUL 15 1975

DATE ENTERED

MIL 3 0 1975

SEE INSTRUCTIONS IN HOW TO COMPLETE NATIONAL REGISTER FORMS TYPE ALL ENTRIES -- ENCLOSE WITH PHOTOGRAPH

1 NAME

HISTORIC

Licking Riverside Historic District

AND/OR COMMON Same

2 LOCATION

CITY, TOWN

__VICINITY OF

COUNTY

STATE

Kentucky

3 PHOTO REFERENCE

Covington

PHOTO CREDIT Charles B. Eilerman

DATE OF PHOTO 1975

NEGATIVE FILED AT

22 Swain Court, Covington, Kentucky

4 IDENTIFICATION

DESCRIBE VIEW, DIRECTION, ETC. IF DISTRICT, GIVE BUILDING NAME & STREET

Rear of building featured in photo 15.

РНОТО NO. 17



UNITED STATES DEPARTMENT OF THE INTERIOR NATIONAL PARK SERVICE

NATIONAL REGISTER OF HISTORIC PLACES PROPERTY PHOTOGRAPH FORM

RECEIVED JUL 1 5 1975

TE ENTERED JUL 3 0 1975

DATE ENTERED

SEE INSTRUCTIONS IN HOW TO COMPLETE NATIONAL REGISTER FORMS TYPE ALL ENTRIES ENCLOSE WITH PHOTOGRAPH

1 NAME

HISTORIC

Licking Riverside Historic District

AND/OR COMMON

Same

2 LOCATION

Covington

___VICINITY OF

Kenton

STATE Kentucky

3 PHOTO REFERENCE

PHOTO CREDIT Charles B. Eilerman

DATE OF PHOTO 1975

NEGATIVE FILED AT

22 Swain Court, Covington, Kentucky

4 IDENTIFICATION

DESCRIBE VIEW, DIRECTION, ETC. IF DISTRICT, GIVE BUILDING NAME & STREET

Northward view of west side of Garrard from 8th to 7th.



UNITED STATES DEPARTMENT OF THE INTERIOR NATIONAL PARK SERVICE

NATIONAL REGISTER OF HISTORIC PLACES PROPERTY PHOTOGRAPH FORM

FOR NPS USE ONLY

RECEIVED JUL 15 1975

DATE ENTERED

MH 3 0 1975

SEE INSTRUCTIONS IN HOW TO COMPLETE NATIONAL REGISTER FORMS TYPE ALL ENTRIES ENCLOSE WITH PHOTOGRAPH

1 NAME

HISTORIC

Licking Riverside Historic District

AND/OR COMMON

Same

2 LOCATION

CITY, TOWN

__VICINITY OF

COUNTY

STATE

Kentucky

3 PHOTO REFERENCE

PHOTO CREDIT Charles B. Eilerman

Covington

DATE OF PHOTO 1975

NEGATIVE FILED AT 22 Swain Court, Covington, Kentucky

4 IDENTIFICATION

DESCRIBE VIEW, DIRECTION, ETC. IF DISTRICT, GIVE BUILDING NAME & STREET

РНОТО NO. 19

Building on corner of Eight and Garrard Streets facing west.



> UNITED STATES DEPARTMENT OF THE INTERIOR NATIONAL PARK SERVICE

NATIONAL REGISTER OF HISTORIC PLACES PROPERTY PHOTOGRAPH FORM

FOR NPS USE ONLY RECEIVED JUL 1 5 1975 JUL 3 0 1975

SEE INSTRUCTIONS IN HOW TO COMPLETE NATIONAL REGISTER FORMS TYPE ALL ENTRIES -- IENCLOSE WITH PHOTOGRAPH

NAME

HISTORIC

Licking Riverside Historic District

AND/OR COMMON Same

LOCATION

CITY, TOWN

VICINITY OF

COUNTY Kenton STATE

Kentucky

PHOTO REFERENCE

Covington

Charles B. Eilerman PHOTO CREDIT


DATE OF PHOTO 1975

DATE ENTERED

NEGATIVE FILED AT 22 Swain Court, Covington, Kentucky

IDENTIFICATION

DESCRIBE VIEW, DIRECTION, ETC. IF DISTRICT, GIVE BUILDING NAME & STREET Collins and Lee Houses facing west on Sanford Street.



Form No. 10-301a

UNITED STATES DEPARTMENT OF THE INTERIOR
NATIONAL PARK SERVICE

NATIONAL REGISTER OF HISTORIC PLACES PROPERTY PHOTOGRAPH FORM

FOR NPS USE ONLY

RECEIVEDUL 1 5 1975

DATE ENTERED JUL 8 0 1975

SEE INSTRUCTIONS IN HOW TO COMPLETE NATIONAL REGISTER FORMS TYPE ALL ENTRIES -- ENCLOSE WITH PHOTOGRAPH

1 NAME

HISTORIC

Licking Riverside Historic District

AND/OR COMMON Same

2 LOCATION

CITY TOWN

__VICINITY OF

COUNTY

STATE Kentucky

Covington

PHOTO REFERENCE

PHOTO CREDIT Charles B. Eilerman

DATE OF PHOTO 1975

NEGATIVE FILED AT

22 Swain Court, Covington, Kentucky

4 IDENTIFICATION

DESCRIBE VIEW, DIRECTION, ETC. IF DISTRICT, GIVE BUILDING NAME & STREET

рното но. 21

Rugby School facing west on Sanford Street.



UNITED STATES DEPARTMENT OF THE INTERIOR NATIONAL PARK SERVICE

NATIONAL REGISTER OF HISTORIC PLACES PROPERTY PHOTOGRAPH FORM

FOR NPS USE ONLY

RECEIVED JUL 15 1975

DATE ENTERED

UL 3 0 1975

SEE INSTRUCTIONS IN HOW TO COMPLETE NATIONAL REGISTER FORMS TYPE ALL ENTRIES -- ENCLOSE WITH PHOTOGRAPH

1 NAME

HISTORIC

Licking Riverside Historic District

AND/OR COMMON Same

2 LOCATION

CITY, TOWN

__VICINITY OF

COUNTY

STATE Kentucky

3 PHOTO REFERENCE

PHOTO CREDIT Charles B. Eilerman

Covington

DATE OF PHOTO 1975

NEGATIVE FILED AT 22 Swain Court, Covington, Kentucky

4 IDENTIFICATION

DESCRIBE VIEW, DIRECTION, ETC. IF DISTRICT, GIVE BUILDING NAME & STREET

РНОТО NO. 22

Exhibition hall of Baker-Hunt Foundation.

INT: 2983-75



UNITED STATES DEPARTMENT OF THE INTERIOR NATIONAL PARK SERVICE

NATIONAL REGISTER OF HISTORIC PLACES PROPERTY PHOTOGRAPH FORM

RECEIVEBUL 1 5 1975

SEE INSTRUCTIONS IN HOW TO COMPLETE NATIONAL REGISTER FORMS

TYPE ALL ENTRIES ENCLOSE WITH PHOTOGRAPH

1	NAME
---	------

HISTORIC

Licking Riverside Historic District

AND/OR COMMON

Same

2 LOCATION

CITY, TOWN

__VICINITY OF

Kenton

STATE Kentucky

3 PHOTO REFERENCE

Covington

PHOTO CREDIT Charles B. Eilerman

DATE OF PHOTO 1975

NEGATIVE FILED AT 22 Swain Court, Covington, Kentucky

4 IDENTIFICATION

DESCRIBE VIEW, DIRECTION, ETC. IF DISTRICT, GIVE BUILDING NAME & STREET

House on east side of Sanford.



UNITED STATES DEPARTMENT OF THE INTERIOR NATIONAL PARK SERVICE

NATIONAL REGISTER OF HISTORIC PLACES PROPERTY PHOTOGRAPH FORM

FOR NPS USE ONLY RECEIVEDIN 15 1975 JUL 3 0 1975

SEE INSTRUCTIONS IN HOW TO COMPLETE NATIONAL REGISTER FORMS TYPE ALL ENTRIES ENCLOSE WITH PHOTOGRAPH

NAME

HISTORIC

Licking Riverside Historic District

AND/OR COMMON

Same

LOCATION

CITY, TOWN

VICINITY OF

COUNTY Kenton

STATE Kentucky

PHOTO REFERENCE

Covington

Charles B. Eilerman PHOTO CREDIT

1975 DATE OF PHOTO

DATE ENTERED

NEGATIVE FILED AT 22 Swain Court, Covington, Kentucky

IDENTIFICATION

DESCRIBE VIEW, DIRECTION, ETC. IF DISTRICT, GIVE BUILDING NAME & STREET

РНОТО NO. 24

Southward view of east side of Sanford from 6th to 7th.



UNITED STATES DEPARTMENT OF THE INTERIOR NATIONAL PARK SERVICE

NATIONAL REGISTER OF HISTORIC PLACES PROPERTY PHOTOGRAPH FORM

FOR NPS USE ONLY

RECEIVED 11 15 197

DATE ENTERED

JUL 3 0 1975

SEE INSTRUCTIONS IN HOW TO COMPLETE NATIONAL REGISTER FORMS TYPE ALL ENTRIES ENCLOSE WITH PHOTOGRAPH

1 NAME

HISTORIC

Licking Riverside Historic District

AND/OR COMMON

Same

2 LOCATION

CITY, TOWN

___VICINITY OF

COUNTY

STATE Kentucky

3 PHOTO REFERENCE

PHOTO CREDIT Charles B. Eilerman

Covington

DATE OF PHOTO 1975

NEGATIVE FILED AT 22 Swain Court, Covington, Kentucky

4 IDENTIFICATION

DESCRIBE VIEW, DIRECTION, ETC. IF DISTRICT, GIVE BUILDING NAME & STREET Northwest corner of 5th and Sanford.

рното NO. 25



UNITED STATES DEPARTMENT OF THE INTERIOR
NATIONAL PARK SERVICE

NATIONAL REGISTER OF HISTORIC PLACES PROPERTY PHOTOGRAPH FORM

FOR NPS USE ONLY

RECEIVED JUL 1 5 1975

DATE ENTERED JUL 3 0 1975

SEE INSTRUCTIONS IN HOW TO COMPLETE NATIONAL REGISTER FORMS

TYPE ALL ENTRIES ENCLOSE WITH PHOTOGRAPH

1 NAME

HISTORIC

Licking Riverside Historic District

AND/OR COMMON

Same

2 LOCATION

CITY, TOWN

VICINITY OF

COUNTY

STATE

Kentucky

3 PHOTO REFERENCE

PHOTO CREDIT Charles B. Eilerman

Covington

DATE OF PHOTO 1975

NEGATIVE FILED AT

22 Swain Court, Covington, Kentucky

4 IDENTIFICATION

DESCRIBE VIEW, DIRECTION, ETC. IF DISTRICT, GIVE BUILDING NAME & STREET

РНОТО NO. 26

Rear view of house on Garrard Street.



UNITED STATES DEPARTMENT OF THE INTERIOR NATIONAL PARK SERVICE

NATIONAL REGISTER OF HISTORIC PLACES PROPERTY PHOTOGRAPH FORM

FOR NPS USE ONLY

RECEIVED JUL 15 1975

DATE ENTERED JUL 3 0 1975

SEE INSTRUCTIONS IN HOW TO COMPLETE NATIONAL REGISTER FORMS

TYPE ALL ENTRIES -- ENCLOSE WITH PHOTOGRAPH

1 NAME

HISTORIC

Licking Riverside Historic District

AND/OR COMMON

Same

2 LOCATION

CITY, TOWN

Covington

___VICINITY OF

COUNTY

STATE Kentucky

3 PHOTO REFERENCE

PHOTO CREDIT Charles B. Eilerman

DATE OF PHOTO 1975

NEGATIVE FILED AT 22 Swain Court, Covington, Ky.

IDENTIFICATION

DESCRIBE VIEW, DIRECTION, ETC. IF DISTRICT, GIVE BUILDING NAME & STREET

PHOTO NO.

27

Houses facing east on Sanford Street (note parapets).



UNITED STATES DEPARTMENT OF THE INTERIOR NATIONAL PARK SERVICE

NATIONAL REGISTER OF HISTORIC PLACES PROPERTY PHOTOGRAPH FORM

FOR NPS USE ONLY

RECEIVED JUL 1 5 1975

DATE ENTERED JUL 3 0 1975

SEE INSTRUCTIONS IN HOW TO COMPLETE NATIONAL REGISTER FORMS

TYPE ALL ENTRIES ENCLOSE WITH PHOTOGRAPH

1 NAME

HISTORIC

Licking Riverside Historic District

AND/OR COMMON

Same

Covington

2 LOCATION

CITY, TOWN

__VICINITY OF

COUNTY Kenton STATE

Kentucky

3 PHOTO REFERENCE

PHOTO CREDIT

Charles B. Eilerman

DATE OF PHOTO

1975

NEGATIVE FILED AT

22 Swain Court, Covington, Kentucky

4 IDENTIFICATION

DESCRIBE VIEW, DIRECTION, ETC. IF DISTRICT, GIVE BUILDING NAME & STREET

РНОТО NO. 28

East and south sides of building to left in photo 27.



UNITED STATES DEPARTMENT OF THE INTERIOR NATIONAL PARK SERVICE

NATIONAL REGISTER OF HISTORIC PLACES PROPERTY PHOTOGRAPH FORM

RECEIVED JUL 1 5 1975

SEE INSTRUCTIONS IN HOW TO COMPLETE NATIONAL REGISTER FORMS

TYPE ALL ENTRIES ENCLOSE WITH PHOTOGRAPH

1 NAME

HISTORIC

Licking Riverside Historic District

AND/OR COMMON

Same

2 LOCATION

CITY, TOWN

__VICINITY OF

COUNTY

STATE Kentucky

3 PHOTO REFERENCE

Covington

PHOTO CREDIT Charles B. Eilerman

DATE OF PHOTO 1975

NEGATIVE FILED AT

22 Swain Court, Covington, Kentucky

4 IDENTIFICATION

DESCRIBE VIEW, DIRECTION, ETC. IF DISTRICT, GIVE BUILDING NAME & STREET

РНОТО NO. 29

Building facing east on Greenup Street.



UNITED STATES DEPARTMENT OF THE INTERIOR NATIONAL PARK SERVICE

NATIONAL REGISTER OF HISTORIC PLACES PROPERTY PHOTOGRAPH FORM

FOR NPS USE ONLY

RECEIVED JUL 15 1975

DATE ENTERED N

MIL 3 0 1975

SEE INSTRUCTIONS IN HOW TO COMPLETE NATIONAL REGISTER FORMS TYPE ALL ENTRIES ENCLOSE WITH PHOTOGRAPH

1 NAME

HISTORIC

Licking Riverside Historic District

AND/OR COMMON

Same

Covington

2 LOCATION

CITY, TOWN

__VICINITY OF

COUNTY

STATE

Kentucky

3 PHOTO REFERENCE

PHOTO CREDIT

Charles B. Eilerman

DATE OF PHOTO 1975

NEGATIVE FILED AT

22 Swain Court, Covington, Kentucky

4 IDENTIFICATION

DESCRIBE VIEW, DIRECTION, ETC. IF DISTRICT, GIVE BUILDING NAME & STREET

рното по. 30

Northeast corner of 5th and Greenup.



UNITED STATES DEPARTMENT OF THE INTERIOR NATIONAL PARK SERVICE

NATIONAL REGISTER OF HISTORIC PLACES PROPERTY PHOTOGRAPH FORM

FOR NPS USE ONLY

RECEIVED JUL 1 5 1975

DATE ENTERED

JUL 8 0 1975

SEE INSTRUCTIONS IN HOW TO COMPLETE NATIONAL REGISTER FORMS TYPE ALL ENTRIES -- ENCLOSE WITH PHOTOGRAPH

1 NAME

HISTORIC

Licking Riverside Historic District

AND/OR COMMON

Same

2 LOCATION

CITY, TOWN

___VICINITY OF

Kenton

STATE Kentucky

3 PHOTO REFERENCE

PHOTO CREDIT Charles B. Eilerman

Covington

DATE OF PHOTO 1975

NEGATIVE FILED AT

22 Swain Court, Covington, Kentucky

4 IDENTIFICATION

DESCRIBE VIEW, DIRECTION, ETC. IF DISTRICT, GIVE BUILDING NAME & STREET United Methodist Church.



UNITED STATES DEPARTMENT OF THE INTERIOR NATIONAL PARK SERVICE

NATIONAL REGISTER OF HISTORIC PLACES PROPERTY PHOTOGRAPH FORM

FOR NPS USE ONLY

RECEIVEDUL 15 1975

DATE ENTERED JUL 8 0 1975

SEE INSTRUCTIONS IN HOW TO COMPLETE NATIONAL REGISTER FORMS

TYPE ALL ENTRIES -- ENCLOSE WITH PHOTOGRAPH

1 NAME

HISTORIC

Licking Riverside Historic District

AND/OR COMMON

Same

2 LOCATION

CITY, TOWN

___VICINITY OF

COUNTY

STATE Kentucky

3 PHOTO REFERENCE

Covington

PHOTO CREDIT Charles B. Eilerman

DATE OF PHOTO 1975

NEGATIVE FILED AT

22 Swain Court, Covington, Kentucky

4 IDENTIFICATION

DESCRIBE VIEW, DIRECTION, ETC. IF DISTRICT, GIVE BUILDING NAME & STREET

РНОТО NO. 32

Southward view of west side of Greenup.



UNITED STATES DEPARTMENT OF THE INTERIOR
NATIONAL PARK SERVICE

NATIONAL REGISTER OF HISTORIC PLACES PROPERTY PHOTOGRAPH FORM

RECEIVED JUL 15 1975

SEE INSTRUCTIONS IN HOW TO COMPLETE NATIONAL REGISTER FORMS

TYPE ALL ENTRIES ENCLOSE WITH PHOTOGRAPH

1 NAME

HISTORIC

Licking Riverside Historic District

AND/OR COMMON Same

2 LOCATION

CITY, TOWN

___VICINITY OF

COUNTY

STATE Kentucky

3 PHOTO REFERENCE

PHOTO CREDIT Charles B. Eilerman

Covington

DATE OF PHOTO 1975

DATE ENTERED

NEGATIVE FILED AT 22 Swain Court, Covington, Kentucky

4 IDENTIFICATION

Buildings at 517 - 515 Greenup Street, facing east.



UNITED STATES DEPARTMENT OF THE INTERIOR NATIONAL PARK SERVICE

NATIONAL REGISTER OF HISTORIC PLACES PROPERTY PHOTOGRAPH FORM

FOR NPS USE ONLY

RECEIVEDJUL 15 1975

DATE ENTERED MIL 3 0 1975

SEE INSTRUCTIONS IN HOW TO COMPLETE NATIONAL REGISTER FORMS

TYPE ALL ENTRIES ENCLOSE WITH PHOTOGRAPH

1 NAME

HISTORIC

Licking Riverside Historic District

AND/OR COMMON

Same

2 LOCATION

CITY TOWN

__VICINITY OF

COUNTY

STATE Kentucky

Covington

PHOTO REFERENCE

PHOTO CREDIT Charles B. Eilerman

DATE OF PHOTO 1975

NEGATIVE FILED AT

22 Swain Court, Covington, Kentucky

4 IDENTIFICATION

DESCRIBE VIEW, DIRECTION, ETC. IF DISTRICT, GIVE BUILDING NAME & STREET Rear view of building featured in photo 33.



Form No. 10-301a (Pev 10-7 a)

UNITED STATES DEPARTMENT OF THE INTERIOR NATIONAL PARK SERVICE

NATIONAL REGISTER OF HISTORIC PLACES PROPERTY PHOTOGRAPH FORM

FOR NPS USE ONLY

RECEIVED JUL 1 5 1975

DATE ENTERED JUL 8 0 1975

SEE INSTRUCTIONS IN HOW TO COMPLETE NATIONAL REGISTER FORMS

TYPE ALL ENTRIES ENCLOSE WITH PHOTOGRAPH

1 NAME

HISTORIC

Licking Riverside Historic District

AND/OR COMMON

Same

2 LOCATION

CITY, TOWN

__VICINITY OF

COUNTY Kenton STATE Kentucky

3 PHOTO REFERENCE

PHOTO CREDIT Charles B. Eilerman

Covington

DATE OF PHOTO 1975

NEGATIVE FILED AT

22 Swain Court, Covington, Kentucky

4) IDENTIFICATION

DESCRIBE VIEW, DIRECTION, ETC. IF DISTRICT, GIVE BUILDING NAME & STREET

РНОТО NO. 35

Jesse Root Grant House.



UNITED STATES DEPARTMENT OF THE INTERIOR NATIONAL PARK SERVICE

NATIONAL REGISTER OF HISTORIC PLACES PROPERTY PHOTOGRAPH FORM

FOR NPS USE ONLY

RECEIVED 11 1 1975

DATE ENTERED

nn 3 n 1975

SEE INSTRUCTIONS IN HOW TO COMPLETE NATIONAL REGISTER FORMS

TYPE ALL ENTRIES ENCLOSE WITH PHOTOGRAPH

1 NAME

HISTORIC

Licking Riverside Historic District

AND/OR COMMON

Same

LOCATION

CITY, TOWN

VICINITY OF

COUNTY

STATE Kentucky

3 PHOTO REFERENCE

PHOTO CREDIT Charles B. Eilerman

Covington

DATE OF PHOTO 1975

NEGATIVE FILED AT

22 Swain Court, Covington, Kentucky

4 IDENTIFICATION

DESCRIBE VIEW, DIRECTION, ETC. IF DISTRICT, GIVE BUILDING NAME & STREET Entranceway of Grant House (photo No. 35).

рното но. 35а



> UNITED STATES DEPARTMENT OF THE INTERIOR NATIONAL PARK SERVICE

NATIONAL REGISTER OF HISTORIC PLACES PROPERTY PHOTOGRAPH FORM

FOR NPS USE ONLY RECEIVED JUL 15 1975 JUL 3 0 1975 DATE ENTERED

SEE INSTRUCTIONS IN HOW TO COMPLETE NATIONAL REGISTER FORMS TYPE ALL ENTRIES -- IENCLOSE WITH PHOTOGRAPH

4	NIANIE
	NAME
_	

HISTORIC

Licking Riverside Historic District

AND/OR COMMON

Same

LOCATION

CITY, TOWN

VICINITY OF

COUNTY Kenton STATE

Kentucky

Covington

PHOTO REFERENCE

PHOTO CREDIT

DATE OF PHOTO

Unknown

pre-1973

NEGATIVE FILED AT UNKNOWN

IDENTIFICATION

DESCRIBE VIEW, DIRECTION, ETC. IF DISTRICT, GIVE BUILDING NAME & STREET

PHOTO NO.

View of front of Jesse Grant House before restoration

355



Form No. 10-301a

UNITED STATES DEPARTMENT OF THE INTERIOR NATIONAL PARK SERVICE

NATIONAL REGISTER OF HISTORIC PLACES PROPERTY PHOTOGRAPH FORM

FOR NPS USE ONLY

RECEIVEDJUL 1 5 1975

DATE ENTERED JUL 3 0 1975

SEE INSTRUCTIONS IN HOW TO COMPLETE NATIONAL REGISTER FORMS

TYPE ALL ENTRIES ENCLOSE WITH PHOTOGRAPH _____

1 NAME

HISTORIC

Licking Riverside Historic District

AND/OR COMMON Same

2 LOCATION

Covington

___VICINITY OF

COUNTY Kenton STATE Kentucky

3 PHOTO REFERENCE

PHOTO CREDIT Charles B. Eilerman

DATE OF PHOTO 1975

NEGATIVE FILED AT 22 Swain Court, Covington, Kentucky

4 IDENTIFICATION

DESCRIBE VIEW, DIRECTION, ETC. IF DISTRICT, GIVE BUILDING NAME & STREET

рното но. 36

Building facing east on Greenup Street.



UNITED STATES DEPARTMENT OF THE INTERIOR NATIONAL PARK SERVICE

NATIONAL REGISTER OF HISTORIC PLACES PROPERTY PHOTOGRAPH FORM

FOR NPS USE ONLY

RECEIVE 1 1 5 1975

DATE ENTERED JUL 3 0 1975

SEE INSTRUCTIONS IN HOW TO COMPLETE NATIONAL REGISTER FORMS

TYPE ALL ENTRIES ENCLOSE WITH PHOTOGRAPH

1 NAME

HISTORIC

Licking Riverside Historic District

AND/OR COMMON

Same

2 LOCATION

CITY, TOWN

__VICINITY OF

COUNTY

STATE

Kentucky

3 PHOTO REFERENCE

PHOTO CREDIT Charles B. Eilerman

Covington

DATE OF PHOTO 1975

NEGATIVE FILED AT 22 Swain Court, Covington, Kentucky

4 IDENTIFICATION

DESCRIBE VIEW, DIRECTION, ETC. IF DISTRICT, GIVE BUILDING NAME & STREET

рното по. 37

Clayton-Bullock House facing east on Greenup Street.



UNITED STATES DEPARTMENT OF THE INTERIOR NATIONAL PARK SERVICE

NATIONAL REGISTER OF HISTORIC PLACES PROPERTY PHOTOGRAPH FORM

FOR NPS USE ONLY

RECEIVED WIL 15 1975

DATE ENTERED JUL 3 0 1975

SEE INSTRUCTIONS IN HOW TO COMPLETE NATIONAL REGISTER FORMS

TYPE ALL ENTRIES ENCLOSE WITH PHOTOGRAPH _____

1 NAME

HISTORIC

Licking Riverside Historic District

AND/OR COMMON

Same

2 LOCATION

CITY, TOWN

___VICINITY OF

COUNTY

STATE Kentucky

Covington 3 PHOTO REFERENCE

PHOTO CREDIT Charles B. Eilerman

DATE OF PHOTO 1975

NEGATIVE FILED AT

22 Swain Court, Covington, Kentucky

4 IDENTIFICATION

DESCRIBE VIEW, DIRECTION, ETC. IF DISTRICT, GIVE BUILDING NAME & STREET

РНОТО NO. 38

Loomis House facing east on Greenup Street.



UNITED STATES DEPARTMENT OF THE INTERIOR
NATIONAL PARK SERVICE

NATIONAL REGISTER OF HISTORIC PLACES PROPERTY PHOTOGRAPH FORM

RECEIVED JUL 1 5 1975

DATE ENTERED JUL 3 0 1975

SEE INSTRUCTIONS IN HOW TO COMPLETE NATIONAL REGISTER FORMS

TYPE ALL ENTRIES ENCLOSE WITH PHOTOGRAPH

1 NAME

HISTORIC

Licking Riverside Historic District

AND/OR COMMON Same

2 LOCATION

CITY, TOWN

__VICINITY OF

COUNTY

STATE Kentucky

3 PHOTO REFERENCE

PHOTO CREDIT Charles B. Eilerman

Covington

DATE OF PHOTO 1975

NEGATIVE FILED AT 22 Swain Court, Covington, Kentucky

4 IDENTIFICATION

DESCRIBE VIEW, DIRECTION, ETC. IF DISTRICT, GIVE BUILDING NAME & STREET

рното по. 38а

View of front portico of Loomis House.



UNITED STATES DEPARTMENT OF THE INTERIOR NATIONAL PARK SERVICE

NATIONAL REGISTER OF HISTORIC PLACES PROPERTY PHOTOGRAPH FORM

RECEIVED JUL 1 5 1975

DATE ENTERED ML 3 0 1975

SEE INSTRUCTIONS IN HOW TO COMPLETE NATIONAL REGISTER FORMS

TYPE ALL ENTRIES ENCLOSE WITH PHOTOGRAPH

1 NAME

HISTORIC

Licking Riverside Historic District

AND/OR COMMON

Same

2 LOCATION

CITY, TOWN

__VICINITY OF

COUNTY

STATE Kentucky

3 PHOTO REFERENCE

PHOTO CREDIT Charles B. Eilerman

Covington

DATE OF PHOTO 1975

NEGATIVE FILED AT 22 Swain Court, Covington, Kentucky

4 IDENTIFICATION

Northward view of east side of Greenup from 6th. Bullock House in middle of picture.

РНОТО NO. 39



UNITED STATES DEPARTMENT OF THE INTERIOR NATIONAL PARK SERVICE

NATIONAL REGISTER OF HISTORIC PLACES PROPERTY PHOTOGRAPH FORM

RECEIVEDUL 15 1975

SEE INSTRUCTIONS IN HOW TO COMPLETE NATIONAL REGISTER FORMS

TYPE ALL ENTRIES ENCLOSE WITH PHOTOGRAPH

1 NAME

HISTORIC

Licking Riverside Historic District

AND/OR COMMON

Same

2 LOCATION

CITY, TOWN

__VICINITY OF

COUNTY Kenton

STATE Kentucky

Covington

PHOTO REFERENCE
PHOTO CREDIT Charles B. Eilerman

DATE OF PHOTO 1975

NEGATIVE FILED AT


22 Swain Court, Covington, Kentucky

4 IDENTIFICATION

DESCRIBE VIEW, DIRECTION, ETC. IF DISTRICT, GIVE BUILDING NAME & STREET

РНОТО NO. 40

Modern structure at 6th and Greenup.



UNITED STATES DEPARTMENT OF THE INTERIOR NATIONAL PARK SERVICE

NATIONAL REGISTER OF HISTORIC PLACES PROPERTY PHOTOGRAPH FORM

FOR NPS USE ONLY

RECEIVED JUL 15 1975

DATE ENTERED

MIII 9 0 1975

SEE INSTRUCTIONS IN HOW TO COMPLETE NATIONAL REGISTER FORMS

TYPE ALL ENTRIES ENCLOSE WITH PHOTOGRAPH

1 NAME

HISTORIC

Licking Riverside Historic District

AND/OR COMMON

Same

2 LOCATION

CITY, TOWN

VICINITY OF

COUNTY

STATE

Kentucky

3 PHOTO REFERENCE

PHOTO CREDIT Charles B. Eilerman

Covington

DATE OF PHOTO 1975

NEGATIVE FILED AT 22 Swain Court, Covington, Kentucky

4 IDENTIFICATION

DESCRIBE VIEW, DIRECTION, ETC. IF DISTRICT, GIVE BUILDING NAME & STREET

PHOTO NO.

Covington Art Club, facing east on Greenup Street.



> UNITED STATES DEPARTMENT OF THE INTERIOR NATIONAL PARK SERVICE

NATIONAL REGISTER OF HISTORIC PLACES PROPERTY PHOTOGRAPH FORM

FOR NPS USE ONLY

RECEIVED JUL 1 5 1975

DATE ENTERED

JUL 3 0 1975

SEE INSTRUCTIONS IN HOW TO COMPLETE NATIONAL REGISTER FORMS TYPE ALL ENTRIES **ENCLOSE WITH PHOTOGRAPH**

NAME

HISTORIC

Licking Riverside Historic District

AND/OR COMMON

Same

Covington

LOCATION

CITY, TOWN

VICINITY OF

COUNTY Kenton STATE

Kentucky

PHOTO REFERENCE

PHOTO CREDIT

Charles B. Eilerman

DATE OF PHOTO 1975

NEGATIVE FILED AT

22 Swain Court, Covington, Kentucky

IDENTIFICATION

DESCRIBE VIEW, DIRECTION, ETC. IF DISTRICT, GIVE BUILDING NAME & STREET

PHOTO NO. 42

Buildings on west side of Greenup between 6th and 7th.



Form No. 10-301a (Pev. 10-7'+)

UNITED STATES DEPARTMENT OF THE INTERIOR
NATIONAL PARK SERVICE

NATIONAL REGISTER OF HISTORIC PLACES PROPERTY PHOTOGRAPH FORM

FOR NPS USE ONLY

RECEIVED JUL 1 5 1975

DATE ENTERED

JUL 3 0 1975

SEE INSTRUCTIONS IN HOW TO COMPLETE NATIONAL REGISTER FORMS TYPE ALL ENTRIES ENCLOSE WITH PHOTOGRAPH

1 NAME

HISTORIC

Licking Riverside Historic District

AND/OR COMMON

Same

2 LOCATION

CITY, TOWN

___VICINITY OF

COUNTY

STATE Kentucky

3 PHOTO REFERENCE

Covington

PHOTO CREDIT Charles B. Eilerman

DATE OF PHOTO 1975

NEGATIVE FILED AT

22 Swain Court, Covington, Kentucky

4 IDENTIFICATION

DESCRIBE VIEW, DIRECTION, ETC. IF DISTRICT, GIVE BUILDING NAME & STREET

РНОТО NO. 43

Baker · Hunt Foundation facing east on Greenup.



UNITED STATES DEPARTMENT OF THE INTERIOR
NATIONAL PARK SERVICE

NATIONAL REGISTER OF HISTORIC PLACES PROPERTY PHOTOGRAPH FORM

FOR NPS USE ONLY
RECEIVED JUL 15 1975

DATE ENTERED

UL 9 0 1978

SEE INSTRUCTIONS IN HOW TO COMPLETE NATIONAL REGISTER FORMS TYPE ALL ENTRIES -- ENCLOSE WITH PHOTOGRAPH

1 NAME

HISTORIC

Licking Riverside Historic District

AND/OR COMMON

Same

2 LOCATION

CITY, TOWN

_VICINITY OF

COUNTY

STATE Kentucky

3 PHOTO REFERENCE

PHOTO CREDIT Charles B. Eilerman

Covington

DATE OF PHOTO 1975

NEGATIVE FILED AT

22 Swain Court, Covington, Kentucky

4 IDENTIFICATION

DESCRIBE VIEW, DIRECTION, ETC. IF DISTRICT, GIVE BUILDING NAME & STREET

PHOTO NO. 4

East (front) and south view of Baker Hunt Foundation.



UNITED STATES DEPARTMENT OF THE INTERIOR
NATIONAL PARK SERVICE

NATIONAL REGISTER OF HISTORIC PLACES PROPERTY PHOTOGRAPH FORM

FOR NPS USE ONLY

RECEIVED JUL 15 1975

DATE ENTERED

JUL 3 0 1975

SEE INSTRUCTIONS IN HOW TO COMPLETE NATIONAL REGISTER FORMS

TYPE ALL ENTRIES -- ENCLOSE WITH PHOTOGRAPH

1 NAME

HISTORIC

Licking Riverside Historic District

AND/OR COMMON

Same

2 LOCATION

CITY, TOWN

VICINITY OF

COUNTY

STATE

Kentucky

3 PHOTO REFERENCE

PHOTO CREDIT Charles B. Eilerman

Covington

DATE OF PHOTO 1975

NEGATIVE FILED AT

22 Swain Court, Covington, Kentucky

4 IDENTIFICATION

DESCRIBE VIEW, DIRECTION, ETC. IF DISTRICT, GIVE BUILDING NAME & STREET

PHOTO NO. 4

Rear view of Baker Hunt Foundation, including back of building featured in photo 22.



UNITED STATES DEPARTMENT OF THE INTERIOR NATIONAL PARK SERVICE

NATIONAL REGISTER OF HISTORIC PLACES PROPERTY PHOTOGRAPH FORM

FOR NPS USE ONLY

RECEIVEDJUL 15 1975

DATE ENTERED UL 3 0 1975

SEE INSTRUCTIONS IN HOW TO COMPLETE NATIONAL REGISTER FORMS

TYPE ALL ENTRIES -- ENCLOSE WITH PHOTOGRAPH

1 NAME

HISTORIC

Licking Riverside Historic District

AND/OR COMMON Same

2 LOCATION

CITY, TOWN

__VICINITY OF

COUNTY

STATE Kentucky

3 PHOTO REFERENCE

Covington

PHOTO CREDIT Charles B. Eilerman

DATE OF PHOTO 1975

NEGATIVE FILED AT 22 Swain Court, Covington, Kentucky

4 IDENTIFICATION

bescribe view, direction, etc. if district, give building name & street Northward view of Greenup from 7th to 6th.

РНОТО NO. 46



> UNITED STATES DEPARTMENT OF THE INTERIOR NATIONAL PARK SERVICE

NATIONAL REGISTER OF HISTORIC PLACES PROPERTY PHOTOGRAPH FORM

FOR NPS USE ONLY

RECEIVED JUL 1 5 1975

DATE ENTERED

JUL 3 0 1975

SEE INSTRUCTIONS IN HOW TO COMPLETE NATIONAL REGISTER FORMS TYPE ALL ENTRIES -- IENCLOSE WITH PHOTOGRAPH

NAME

HISTORIC

Licking Riverside Historic District

AND/OR COMMON

Same

LOCATION

CITY, TOWN

VICINITY OF

COUNTY

STATE

Covington

Kenton.

Kentucky

PHOTO REFERENCE

PHOTO CREDIT

DATE OF PHOTO

Charles B. Eilerman

1975

NEGATIVE FILED AT

22 Swain Court, Covington, Ky

IDENTIFICATION

DESCRIBE VIEW, DIRECTION, ETC. IF DISTRICT, GIVE BUILDING NAME & STREET

Building on east side of Greenup Street

PHOTO NO.

47



UNITED STATES DEPARTMENT OF THE INTERIOR NATIONAL PARK SERVICE

NATIONAL REGISTER OF HISTORIC PLACES PROPERTY PHOTOGRAPH FORM

FOR NPS USE ONLY

RECEIVED JUL 15 1975

DATE ENTERED JUL 3 0 1975

SEE INSTRUCTIONS IN HOW TO COMPLETE NATIONAL REGISTER FORMS

TYPE ALL ENTRIES -- ENCLOSE WITH PHOTOGRAPH

1 NAME

HISTORIC

Licking Riverside Historic District

AND/OR COMMON Same

Covington

2 LOCATION

CITY, TOWN

_VICINITY OF

COUNTY

STATE

Vantuaku

3 PHOTO REFERENCE

PHOTO CREDIT

DATE OF PHOTO

Charles B. Eilerman

1975

22 Swain Count, Covington, Ky,

4 IDENTIFICATION

DESCRIBE VIEW, DIRECTION, ETC. IF DISTRICT, GIVE BUILDING NAME & STREET

PHOTO NO. 48

Northward view of east side of Greenup Street between 7th and 6th Streets.



> UNITED STATES DEPARTMENT OF THE INTERIOR NATIONAL PARK SERVICE

NATIONAL REGISTER OF HISTORIC PLACES PROPERTY PHOTOGRAPH FORM

FOR NPS USE ONLY RECEIVED MM 15 1975 3 0 1975 DATE ENTERED

SEE INSTRUCTIONS IN HOW TO COMPLETE NATIONAL REGISTER FORMS TYPE ALL ENTRIES -- IENCLOSE WITH PHOTOGRAPH

NAME

HISTORIC

Licking Riverside Historic District

AND/OR COMMON

Same

LOCATION

CITY, TOWN

VICINITY OF

COUNTY Kenton STATE

Kentucky

PHOTO REFERENCE

Covington

PHOTO CREDIT

DATE OF PHOTO 1975

Charles B. Eilerman

NEGATIVE FILED AT

22 Swain Court, Covington, Ky.

IDENTIFICATION

DESCRIBE VIEW, DIRECTION, ETC. IF DISTRICT, GIVE BUILDING NAME & STREET

РНОТО NO. 49

LaSalette Academy on corner of Seventh and Garrard Streets (Home for Aged and Indigent Women can be seen in distance).

INT: 2983-75



UNITED STATES DEPARTMENT OF THE INTERIOR NATIONAL PARK SERVICE

NATIONAL REGISTER OF HISTORIC PLACES PROPERTY PHOTOGRAPH FORM

FOR NPS USE ONLY

RECEIVEDUL 15 1975

DATE ENTERED

JUL 3 0 1975

SEE INSTRUCTIONS IN HOW TO COMPLETE NATIONAL REGISTER FORMS TYPE ALL ENTRIES -- ENCLOSE WITH PHOTOGRAPH

1 NAME

HISTORIC

Licking Riverside Historic District

AND/OR COMMON

Same

2 LOCATION

CITY, TOWN

__VICINITY OF

COUNTY

STATE

Kentucky

3 PHOTO REFERENCE

PHOTO CREDIT Charles B. Eilerman

Covington

DATE OF PHOTO 1975

NEGATIVE FILED AT

22 Swain Court, Covington, Kentucky

4 IDENTIFICATION

DESCRIBE VIEW, DIRECTION, ETC. IF DISTRICT, GIVE BUILDING NAME & STREET

РНОТО NO. 50

Northeast view of 8th and Greenup. (City of Covington presently constructing a new parking lot at right.)



UNITED STATES DEPARTMENT OF THE INTERIOR NATIONAL PARK SERVICE

NATIONAL REGISTER OF HISTORIC PLACES PROPERTY PHOTOGRAPH FORM

RECEIVED JUL 1 5 1975

DATE ENTERED JUL 3 0 1975

SEE INSTRUCTIONS IN HOW TO COMPLETE NATIONAL REGISTER FORMS

TYPE ALL ENTRIES -- ENCLOSE WITH PHOTOGRAPH

1 NAME

HISTORIC

Licking Riverside Historic District

AND/OR COMMON Same

2 LOCATION

CITY, TOWN

__VICINITY OF

COUNTY

STATE Kentucky

Covington

3 PHOTO REFERENCE

PHOTO CREDIT

Charles B. Eilerman

DATE OF PHOTO 1975

NEGATIVE FILED AT

22 Swain Court, Covington, Kentucky

4 IDENTIFICATION

DESCRIBE VIEW, DIRECTION, ETC. IF DISTRICT, GIVE BUILDING NAME & STREET

РНОТО NO. 51

Northwest view of rear of buildings on Greenup from 6th to 5th. The large buildings in background are the Arthur Apartments. United Methodist Church is to the left.