

UNITED STATES DEPARTMENT OF THE INTERIOR NATIONAL PARK SERVICE

## NATIONAL REGISTER OF HISTORIC PLACES PROPERTY PHOTOGRAPH FORM

RECEIVED MAR 2 2 1976

SEE INSTRUCTIONS IN HOW TO COMPLETE NATIONAL REGISTER FORMS

TYPE ALL ENTRIES -- ENCLOSE WITH PHOTOGRAPH

1 NAME

Andrew Hearn House

AND/OR COMMON Charles G. Hearn Property

2 LOCATION

three miles from Jett

\_\_VICINITY OF

county Franklin

DATE ENTERED

STATE Kentucky

3 PHOTO REFERENCE

PHOTO CREDIT William J. Hearn

DATE OF PHOTO February 1976

NEGATIVE FILED AT Kentucky Heritage Commission, 104 Bridge Street, Frankfort

4 IDENTIFICATION

DESCRIBE VIEW, DIRECTION, ETC. IF DISTRICT, GIVE BUILDING NAME & STREET

РНОТО NO. 1

View of house and outbuildings from the northwest. House is in center; barn with stone foundations at far left; strippinghouse to right of log house.

INT: 2983-75



> UNITED STATES DEPARTMENT OF THE INTERIOR NATIONAL PARK SERVICE

### NATIONAL REGISTER OF HISTORIC PLACES PROPERTY PHOTOGRAPH FORM

FOR NPS USE ONLY RECEIVED AUG 1 1 1976 DATE ENTERED

SEE INSTRUCTIONS IN HOW TO COMPLETE NATIONAL REGISTER FORMS TYPE ALL ENTRIES -- ENCLOSE WITH PHOTOGRAPH

1 NAME	1	N	Al	ME
--------	---	---	----	----

HISTORIC

Andrew Hearn House

AND/OR COMMON

Charles G. Hearn Property

#### LOCATION

CITY, TOWN

left.

VICINITY OF

COUNTY

STATE

three miles from Jett

Franklin

Kentucky

PHOTO NO. 2

#### **PHOTO REFERENCE**

PHOTO CREDIT Public Information

DATE OF PHOTO

July 1975

NEGATIVE FILED AT Kentucky Heritage Commission

### **IDENTIFICATION**

DESCRIBE VIEW, DIRECTION FTC. IF DISTRICT GIVE BUILDING NAME & STREET

The house in its setting from the east; the c. 1900 addition is at the



UNITED STATES DEPARTMENT OF THE INTERIOR NATIONAL PARK SERVICE

## NATIONAL REGISTER OF HISTORIC PLACES PROPERTY PHOTOGRAPH FORM

FOR NPS USE ONLY

RECEIVED MAR 2 2 1976

DATE ENTERED AUG 1 1 1976

SEE INSTRUCTIONS IN HOW TO COMPLETE NATIONAL REGISTER FORMS

TYPE ALL ENTRIES -- ENCLOSE WITH PHOTOGRAPH

1 NAME

HISTORIC

(Andrew Hearn House

AND/OR COMMON Charles G. Hearn Property

2 LOCATION

CITY, TOWN

\_\_\_VICINITY OF

COUNTY Franklin STATE Kentucky

3 PHOTO REFERENCE

Three miles from Jett

PHOTO CREDIT William J. Hearn

DATE OF PHOTO February 1976

NEGATIVE FILED AT Kentucky Heritage Commission, 104 Bridge Street, Frankfort

4 IDENTIFICATION

DESCRIBE VIEW, DIRECTION, ETC. IF DISTRICT, GIVE BUILDING NAME & STREET

рното по. 3

North (front) and west sides of house, with ell extending from the south (rear). Tool shed is at right.



UNITED STATES DEPARTMENT OF THE INTERIOR
NATIONAL PARK SERVICE

## NATIONAL REGISTER OF HISTORIC PLACES PROPERTY PHOTOGRAPH FORM

RECEIVED MAN 1976

DATE ENTERED AUG 17 1976

SEE INSTRUCTIONS IN HOW TO COMPLETE NATIONAL REGISTER FORMS

TYPE ALL ENTRIES -- ENCLOSE WITH PHOTOGRAPH

1 NAME

HISTORIC

Andrew Hearn House

AND/OR COMMON Charles G. 1

Charles G. Hearn Property

2 LOCATION

CITY, TOWN

three miles from Jett

\_\_VICINITY OF

COUNTY Franklin STATE Kentucky

3 PHOTO REFERENCE

PHOTO CREDIT William J. Hearn

DATE OF PHOTO February 1976

NEGATIVE FILED AT Kentucky Heritage Commission, 104 Bridge Street, Frankfort

4 IDENTIFICATION

DESCRIBE VIEW, DIRECTION, ETC. IF DISTRICT, GIVE BUILDING NAME & STREET

PHOTO NO. 4

West and south (rear) sides of house.



UNITED STATES DEPARTMENT OF THE INTERIOR NATIONAL PARK SERVICE

# NATIONAL REGISTER OF HISTORIC PLACES PROPERTY PHOTOGRAPH FORM

FOR NPS USE ONLY

RECEIVED MAR 2 2 1976

DATE ENTERED AUG 1 1 1976

SEE INSTRUCTIONS IN HOW TO COMPLETE NATIONAL REGISTER FORMS

TYPE ALL ENTRIES -- IENCLOSE WITH PHOTOGRAPH

1 NAME

HISTORIC

Andrew Hearn House

AND/OR COMMON Charles G. Hearn Property

2 LOCATION

CITY, TOWN

\_\_VICINITY OF

COUNTY Franklin STATE Kentucky

three miles from Jett

3 PHOTO REFERENCE

PHOTO CREDIT William J. Hearn

DATE OF PHOTO February 1976

NEGATIVE FILED AT Kentucky Heritage Commission, 104 Bridge Street, Frankfort

4 IDENTIFICATION

DESCRIBE VIEW, DIRECTION, ETC. IF DISTRICT, GIVE BUILDING NAME & STREET

PHOTO NO.

Close-up of east side of house and stone chimney. Note change in level of foundations (and interior floor) between loghouse and addition. Corn crib at right of house.

5



#### UNITED STATES DEPARTMENT OF THE INTERIOR NATIONAL PARK SERVICE

### NATIONAL REGISTER OF HISTORIC PLACES PROPERTY PHOTOGRAPH FORM

FOR NPS USE ONLY RECEIVED MAR 2 2 1976 AUG 1 1 1976 DATE ENTERED

SEE INSTRUCTIONS IN HOW TO COMPLETE NATIONAL REGISTER FORMS TYPE ALL ENTRIES -- IENCLOSE WITH PHOTOGRAPH

1 NAME
--------

HISTORIC -

Andrew Hearn House

AND/OR COMMON

Charles G. Hearn Property

#### **LOCATION**

CITY, TOWN

VICINITY OF

COUNTY

STATE

three miles from Jett

Franklin

Kentucky

#### **PHOTO REFERENCE**

PHOTO CREDIT

Dept. of Public Information

DATE OF PHOTO July 1975

NEGATIVE FILED AT

Kentucky Heritage Commission

### IDENTIFICATION

DESCRIBE VIEW DIRECTION FTC IF DISTRICT, GIVE BUILDING NAME & STREET Front (north) elevation.

PHOTO NO.



UNITED STATES DEPARTMENT OF THE INTERIOR
NATIONAL PARK SERVICE

## NATIONAL REGISTER OF HISTORIC PLACES PROPERTY PHOTOGRAPH FORM

FOR NPS USE ONLY

RECEIVED

MAR 2 2 1976

DATE ENTERED AUG 1 1 1976

SEE INSTRUCTIONS IN HOW TO COMPLETE NATIONAL REGISTER FORMS

TYPE ALL ENTRIES -- LENCLOSE WITH PHOTOGRAPH

1 NAME

Andrew Hearn House

AND/OR COMMON Charles G. Hearn Property

2 LOCATION

three miles from Jett

\_\_VICINITY OF

county Franklin STATE Kentucky

3 PHOTO REFERENCE

PHOTO CREDIT William J. Hearn

рате обриото February 1976

NEGATIVE FILED AT Kentucky Heritage Commission, 104 Bridge Street, Frankfort

4 IDENTIFICATION

DESCRIBE VIEW, DIRECTION, ETC. IF DISTRICT, GIVE BUILDING NAME & STREET

PHOTO NO.

Close-up of cross beam on stone foundation (northeast corner of log house).

INT: 2983-75



UNITED STATES DEPARTMENT OF THE INTERIOR
NATIONAL PARK SERVICE

## NATIONAL REGISTER OF HISTORIC PLACES PROPERTY PHOTOGRAPH FORM

FOR NPS USE ONLY

RECEIVED MAR 2 2 1976

DATE ENTERED AUG 1 1 1976

SEE INSTRUCTIONS IN HOW TO COMPLETE NATIONAL REGISTER FORMS

TYPE ALL ENTRIES -- ENCLOSE WITH PHOTOGRAPH

1 NAME

Andrew Hearn House

AND/OR COMMON Charles G. Hearn Proper

2 LOCATION

three miles from Jett

\_VICINITY OF

COUNTY Franklin STATE Kentucky

3 PHOTO REFERENCE

PHOTO CREDIT William J. Hearn

DATE OF PHOTO February 1976

NEGATIVE FILED AT Kentucky Heritage Commission, 104 Bridge Street, Frankfort

4 IDENTIFICATION

bescribe view, direction, etc. if district, give building name & street

Close-up of bargeboard on front (north) side of house. Note hewn log joined by large dowel pen peg.



UNITED STATES DEPARTMENT OF THE INTERIOR NATIONAL PARK SERVICE

## NATIONAL REGISTER OF HISTORIC PLACES PROPERTY PHOTOGRAPH FORM

FOR NPS USE ONLY

RECEIVED

MAR 2 2 1976

DATE ENTERED AUG 1 1 1976

SEE INSTRUCTIONS IN HOW TO COMPLETE NATIONAL REGISTER FORMS

TYPE ALL ENTRIES -- ENCLOSE WITH PHOTOGRAPH

1 NAME

Historic Andrew Hearn House

AND/OR COMMON Charles G. Hearn Property

2 LOCATION

three miles from Jett

\_\_\_VICINITY OF

COUNTY

STATE Kentucky

3 PHOTO REFERENCE

PHOTO CREDIT William J. Hearn

DATE OF PHOTO February 1976

NEGATIVE FILED AT Kentucky Heritage Commission, 104 Bridge Street, Frankfort

4 IDENTIFICATION

DESCRIBE VIEW, DIRECTION, ETC. IF DISTRICT, GIVE BUILDING NAME & STREET

PHOTO NO.

Outbuildings to south of house. Privy is at left front, tool shed at foreground; smokehouse at center rear.

INT: 2983-75



UNITED STATES DEPARTMENT OF THE INTERIOR NATIONAL PARK SERVICE

## NATIONAL REGISTER OF HISTORIC PLACES PROPERTY PHOTOGRAPH FORM

RECEIVED

MAR 2 2 1976

DATE ENTERED AUG 1 1 1976

SEE INSTRUCTIONS IN HOW TO COMPLETE NATIONAL REGISTER FORMS

TYPE ALL ENTRIES -- ENCLOSE WITH PHOTOGRAPH

1 NAME

HISTORIC

Andrew Hearn House

AND/OR COMMON

Charles G. Hearn Property

2 LOCATION

CITY, TOWN

three miles from Jett

\_\_VICINITY OF

COUNTY Franklin STATE Kentucky

3 PHOTO REFERENCE

PHOTO CREDIT William J. Hearn

DATE OF PHOTO February 1976

NEGATIVE FILED AT Kentucky Heritage Commission, 104 Bridge Street, Frankfort

4 IDENTIFICATION

DESCRIBE VIEW, DIRECTION, ETC. IF DISTRICT, GIVE BUILDING NAME & STREET

**РНОТО NO.** 10

Smokehouse. Note board-and-batten door on side of building.



UNITED STATES DEPARTMENT OF THE INTERIOR NATIONAL PARK SERVICE

## NATIONAL REGISTER OF HISTORIC PLACES PROPERTY PHOTOGRAPH FORM

FOR NPS USE ONLY

RECEIVED MAR 2 2 1976

DATE ENTERED AUG 1 1 1976

SEE INSTRUCTIONS IN HOW TO COMPLETE NATIONAL REGISTER FORMS
TYPE ALL ENTRIES -- ENCLOSE WITH PHOTOGRAPH

1 NAME

Andrew Hearn House

AND/OR COMMON Charles G. Hearn Property

2 LOCATION

three miles from Jett.

\_\_\_VICINITY OF

county Franklin

STATE Kentucky

3 PHOTO REFERENCE

PHOTO CREDIT William J. Hearn

DATE OF PHOTO February 1976

NEGATIVE FILED AT Kentucky Heritage Commission, 104 Bridge Street, Frankfort

4 IDENTIFICATION

DESCRIBE VIEW, DIRECTION, ETC. IF DISTRICT, GIVE BUILDING NAME & STREET

PHOTO NO.

Barns on hill opposite house (oldest barn with dry-laid stone foundation at far right).

INT: 2983-75



UNITED STATES DEPARTMENT OF THE INTERIOR NATIONAL PARK SERVICE

## NATIONAL REGISTER OF HISTORIC PLACES PROPERTY PHOTOGRAPH FORM

FOR NPS USE ONLY

RECEIVED

MAR 2 2 1976

DATE ENTERED AUG 1 1 1976

SEE INSTRUCTIONS IN HOW TO COMPLETE NATIONAL REGISTER FORMS

TYPE ALL ENTRIES -- ENCLOSE WITH PHOTOGRAPH

1 NAME

Andrew Hearn House

AND/OR COMMON Charles G. Hearn Property

2 LOCATION

three miles from Jett

\_\_VICINITY OF

COUNTY Franklin STATE Kentucky

3 PHOTO REFERENCE

PHOTO CREDIT William J. Hearn

рате обриото February 1976

NEGATIVE FILED AT Kentucky Heritage Commission, 104 Bridge Street, Frankfort

4 IDENTIFICATION

DESCRIBE VIEW, DIRECTION, ETC. IF DISTRICT, GIVE BUILDING NAME & STREET

рното NO. <sup>12</sup>

Corn crib approximately 300 feet from west side of house. (Opening faces toward east.)



UNITED STATES DEPARTMENT OF THE INTERIOR
NATIONAL PARK SERVICE

## NATIONAL REGISTER OF HISTORIC PLACES PROPERTY PHOTOGRAPH FORM

RECEIVED

MAR 2 2 1976

DATE ENTERED AUG 1 1 1976

SEE INSTRUCTIONS IN HOW TO COMPLETE NATIONAL REGISTER FORMS

TYPE ALL ENTRIES -- LENCLOSE WITH PHOTOGRAPH

#### 1 NAME

HISTORIC

Andrew Hearn House

AND/OR COMMON

Charles G. Hearn Property

#### 2 LOCATION

CITY, TOWN

\_\_VICINITY OF

COUNTY

STATE

Franklin Kentucky

### 3 PHOTO REFERENCE

three miles from Jett

PHOTO CREDIT Public Information

DATE OF PHOTO

July 1975

NEGATIVE FILED AT Kentucky Heritage Commission

#### 4 IDENTIFICATION

DESCRIBE VIEW, DIRECTION, ETC. IF DISTRICT, GIVE BUILDING NAME & STREET

Flat board mantel piece in the large (east) room on the first floor of the log house.

рното NO. 13

No. too

UNITED STATES DEPARTMENT OF THE INTERIOR NATIONAL PARK SERVICE

## NATIONAL REGISTER OF HISTORIC PLACES PROPERTY PHOTOGRAPH FORM

FOR NPS USE ONLY

RECEIVED

MAR 2 2 1976

DATE ENTERED AUG 1 1 1976

SEE INSTRUCTIONS IN HOW TO	<b>COMPLETE NATIONAL</b>	REGISTER FORMS
TYPE ALL ENTRIE	S IENCLOSE WITH PH	IOTOGRAPH

1	N	AN	Æ

HISTORIC

Andrew Hearn House

AND/OR COMMON

Charles G. Hearn Property

#### 2 LOCATION

CITY, TOWN

\_\_VICINITY OF

COUNTY

STATE

3 miles from

Jett

Franklin

Kentucky

### 3 PHOTO REFERENCE

PHOTO CREDIT

Department of Public Information

DATE OF PHOTO

July 1975

NEGATIVE FILED AT

Kentucky Heritage Commission

### 4 IDENTIFICATION

DESCRIBE VIEW, DIRECTION, ETC. IF DISTRICT, GIVE BUILDING NAME & STREET

PHOTO NO. 14

Beaded-board floor boards and joists of the loft in the log house.



BUTTOM

UNITED STATES DEPARTMENT OF THE INTERIOR
NATIONAL PARK SERVICE

## NATIONAL REGISTER OF HISTORIC PLACES PROPERTY PHOTOGRAPH FORM

FOR NPS USE ONLY

RECEIVED

MAR 2 2 1976

DATE ENTERED

AUG 1 1 1976

SEE INSTRUCT	IONS IN HO	W TO COM	PLETE NA	ATIONAL	REGISTER	FORMS
	TYPE ALL E	NTRIES	NCLOSE	WITH DH	OTOCRADI	LI.

1	<b>NAME</b>

HISTORIC

Andrew Hearn House

AND/OR COMMON

Charles G. Hearn Property

#### 2 LOCATION

CITY, TOWN

\_\_\_VICINITY OF

COUNTY

STATE

three miles from Jett

Franklin

Kentucky

### 3 PHOTO REFERENCE

PHOTO CREDIT

Dept. of Public Information

DATE OF PHOTO

**NEGATIVE FILED AT** 


July 1975

Kentucky Heritage Commission

### 4 IDENTIFICATION

DESCRIBE VIEW, DIRECTION, ETC. IF DISTRICT, GIVE BUILDING NAME & STREET Vertical beaded-board partition in first floor of log house.

<sub>РНОТО NO.</sub> 15



UNITED STATES DEPARTMENT OF THE INTERIOR
NATIONAL PARK SERVICE

## NATIONAL REGISTER OF HISTORIC PLACES PROPERTY PHOTOGRAPH FORM

RECEIVED MAR 2 2 1976

DATE ENTERED AUG 1 1 1976

SEE INSTRUCTIONS IN HOW TO COMPLETE NATIONAL REGISTER FORMS
TYPE ALL ENTRIES ENCLOSE WITH PHOTOGRAPH

1 NAME
--------

Andrew Hearn House

AND/OR COMMON-

Charles G. Hearn Property

#### 2 LOCATION

CITY, TOWN

\_\_\_VICINITY OF

COUNTY Franklin STATE Kentucky

three miles from Jett

#### PHOTO REFERENCE

PHOTO CREDIT Public Information

DATE OF PHOTO

NEGATIVE FILED AT

July 1975


Kentucky Heritage Commission

### 4 IDENTIFICATION

DESCRIBE VIEW, DIRECTION, ETC. IF DISTRICT, GIVE BUILDING NAME & STREET

рното NO. 16

Boxed-in stairs leading to the loft from the first floor of the main room.



> UNITED STATES DEPARTMENT OF THE INTERIOR NATIONAL PARK SERVICE

### NATIONAL REGISTER OF HISTORIC PLACES PROPERTY PHOTOGRAPH FORM

FOR NPS USE ONLY RECEIVED MAR 2 2 1976 AUG 1 1 1976 DATE ENTERED

SEE INSTRUCTIONS IN HOW TO COMPLETE NATIONAL REGISTER FORMS TYPE ALL ENTRIES -- ENCLOSE WITH PHOTOGRAPH

### **NAME**

HISTORIC

Andrew Hearn House

AND/OR COMMON

Charles G. Hearn Property

#### LOCATION

CITY, TOWN

VICINITY OF

COUNTY

STATE

three miles from Jett

Franklin

Kentucky

## **PHOTO REFERENCE**

PHOTO CREDIT

Public Information

DATE OF PHOTO July 1975

NEGATIVE FILED AT


Kentucky Heritage Commission

### **IDENTIFICATION**

remains of mud-dauber.)

DESCRIBE VIEW, DIRECTION, ETC. IF DISTRICT, GIVE BUILDING NAME & STREET Detail of wooden latch on cherry batten door in the left. (Light area is

**PHOTO NO** 17



> UNITED STATES DEPARTMENT OF THE INTERIOR NATIONAL PARK SERVICE

### NATIONAL REGISTER OF HISTORIC PLACES PROPERTY PHOTOGRAPH FORM

FOR NPS USE ONLY RECEIVED MAR 2 2 1976 DATE ENTERED MIG

SEE INSTRUCTIONS IN HOW TO COMPLETE NATIONAL REGISTER FORMS TYPE ALL ENTRIES -- ENCLOSE WITH PHOTOGRAPH

**NAME** 

HISTORIC. Andrew Hearn House

AND/OR COMMON

Charles G. Hearn Property

LOCATION

CITY, TOWN

three miles from Jett

VICINITY OF

COUNTY Franklin

STATE Kentucky

**PHOTO REFERENCE** 

PHOTO CREDIT Public Information DATE OF PHOTO July 1975

NEGATIVE FILED AT

Kentucky Heritage Commission

**IDENTIFICATION** 

of the log house.

DESCRIBE VIEW, DIRECTION, ETC. IF DISTRICT, GIVE BUILDING NAME & STREET Detail of hand-carved door knob on cherry batten door in the loft

PHOTO NO 18



BOTTOM

UNITED STATES DEPARTMENT OF THE INTERIOR
NATIONAL PARK SERVICE

NATIONAL REGISTER OF HISTORIC PLACES
PROPERTY PHOTOGRAPH FORM

FOR NPS USE ONLY
RECEIVED MAR 2 2 1976

AUG 1 1 1976

SEE INSTRUCTIONS IN HOW TO COMPLETE NATIONAL REGISTER FORMS

TYPE ALL ENTRIES -- LENCLOSE WITH PHOTOGRAPH

#### 1 NAME

Andrew Hearn House

Charles G. Hearn Property

2 LOCATION

CITY, TOWN

3 miles from

Jett

COUNTY Franklin

DATE ENTERED

Kentucky

### 3 PHOTO REFERENCE

Public Information

DATE OF PHOTO July 1975

NEGATIVE FILED AT

Kentucky Heritage Commission

#### 4 IDENTIFICATION

DESCRIBE VIEW, DIRECTION, ETC. IF DISTRICT, GIVE BUILDING NAME & STREET

рното по. 19

Detail of beaded floor boards and joist. Note the white-wash remains.



> UNITED STATES DEPARTMENT OF THE INTERIOR NATIONAL PARK SERVICE

### NATIONAL REGISTER OF HISTORIC PLACES PROPERTY PHOTOGRAPH FORM

FOR NPS USE ONLY RECEIVED MEND 9 2 1976 DATE ENTERED

SEE INSTRUCTIONS IN HOW TO COMPLETE NATIONAL REGISTER FORMS TYPE ALL ENTRIES -- ENCLOSE WITH PHOTOGRAPH

1	<b>NAME</b>
---	-------------

HISTORIC

Hearn House

Andrew AND/OR COMMON

Charles G. Hearn Property

#### LOCATION

CITY, TOWN

3 miles from

VICINITY OF

Jett

COUNTY

Franklin

STATE

Kentucky

## **PHOTO REFERENCE**

PHOTO CREDIT

NEGATIVE FILED AT

Department of Public Information

Kentucky Heritage Commission

DATE OF PHOTO

July 1975

### IDENTIFICATION

DESCRIBE VIEW, DIRECTION, ETC. IF DISTRICT, GIVE BUILDING NAME & STREET

PHOTO NO 20

Structural support and members of the log house roof.