



0



Civilary Phy



Junius id die

a dir.



in Premium Plus

Premin


rium Ph

aremium all





also⁶



6/1/2

emun Pemi

309





Thin is a ship


A HIGHWAY &







alus .



rhinth 1

PI

mium Plus




Plus Plus



IR Premium Plus

No. of Marie





PAYETTE COUNTY, WEST VIRGINIA PHOTO 18



HR Promium plus

911/5

IUS



HR Premium Plus

@

RIUS RIUS

TU BID



HR Premium Plus

0105



St.

9 Sty






, 48

OW.

anium Plus

HS Broug






Stor.




5

, SINS





Two 1983 Aerial view of Nuttallburg Coal Mining Complex (New River Gorge Archives)





Views of the Nuttallburg Suspension Brige shortly after completion, looking towards South Nuttall, 1899 (C&O Historical Magazine)



Unknown girls from Kaymoor selling magazines. Mine Superintendent's House in background ca. 1930 (NERI Archives)



Stone Pylons, 2005 (NPS)





Original Nuttallburg tipple, wooden structure with tower in middle of frame. Banks of coke ovens lie perpendicular to the river. (NERI 315)



View of Nuttallburg from the Keeney's Creek Branchline, date unknown (West Virginia State Archives #CL08-0031)






View of White Church, ca. 1895 (West Virginia Archive #CL08-0012)



Jackson Taylor House in Nuttallburg, ca. 1900 (West Virginia State Archive #CL08-0002)





Nuttallburg circa 1926



Nuttallburg Tipple, ca. 1983 (NERI Archives)



Nuttallburg Tipple, ca. 1947 (NERI Archives)





Panoramic view of workers at mine opening, Dubree Mine No. 4 (name of Nuttallburg from 1928-1953). (NERI Archives)



Panorama detail showing substation and foreman's office.



Panorama detail showing headhouse in background. Notice extended beam that supports the roof. This was removed after the mine closed causing the roof to collapse at that corner (see modern photo #4).

