

(1) Ranger's Residence, NPS Bldg #22, (C), front looking NE. Rattlesnake Springs Historic District Carlsbad vicinity, New Mexico

Betsy Swanson 825 Calle Mejia #1223 Santa Fe, N.M. 87501



```
(1) Ranger's Residence, NPS Bldg #22,
   (C). rear looking SE.
Rattlesnake Springs Historic District
Carlsbad vicinity, New Mexico
Betsy Swanson
825 Calle Mejia #1223
Santa Fe. N.M. 87501
December 1985
```



 Ranger's Residence, NPS Bldg #22, (C), SE corner of portal showing chamfered box columns with Doric caps, wooden entablature, brick denticulated cornice, and wooden canale.

Rattlesnake Springs Historic District Carlsbad vicinity, New Mexico

Betsy Swanson 825 Calle Mejia #1223 Santa Fe, N.M. 87501



```
(1) Ranger's Residence, NPS Bldg #22.
    (C), front looking NW.
Rattlesnake Springs Historic District
Carlsbad vicinity, New Mexico
Betsy Swanson
825 Calle Mejia #1223
Santa Fe, N.M. 87501
December 1985
```



(1) Ranger's Residence, NPS Bldg #22, (C). portal looking W. Rattlesnake Springs Historic District Carlsbad vicinity, New Mexico Betsy Swanson 825 Calle Mejia #1223 Santa Fe. N.M. 87501 December 1985



 Ranger's Residence, NPS Bldg #22,
 (C), <u>portal</u> ceiling showing tongueand-grove planks supported by small cross-beams, and pedimented lintel of window in facade.

Rattlesnake Springs Historic District Carlsbad vicinity, New Mexico

Betsy Swanson 825 Calle Mejia #1223 Santa Fe, N.M. 87501




 (1) Ranger's Residence, NPS Bldg #22,
 (C), looking E along front facade showing window of garage, denticulated brick cornice, and portal.

Rattlesnake SpringsHistoric District Carlsbad vicinity, New Mexico

Betsy Swanson 825 Calle Mejia #1223 Santa Fe, N.M. 87501 December 1985




```
(2) Pump House, NPS Bldg #20, (C),
   front looking SW.
Rattlesnake Springs Historic District
Carlsbad vicinity, New Mexico
Betsy Swanson
825 Calle Mejia #1223
Santa Fe, N.M. 87501
December 1985
```



(2) Pump House, NPS Bldg #20, (C) rear looking NE showing 1986 addition to house chlorine tank.
(3) Pond (C) at right
(12) Shed (NC) at left.

Rattlesnake Springs Historic District Carlsbad vicinity, New Mexico

Betsy Swanson 825 Calle Mejia #1223 Santa Fe, N.M. 87501



(2) Pump House, NPS Bldg #20, (C), entrance, north facade, showing doors, lintel and vigas. Rattlesnake Springs Historic District Carlsbad vicinity, New Mexico Betsy Swanson 825 Calle Mejia #1223 Santa Fe, N.M. 87501



(2) Pump House, NPS Bldg #20, (C), ceiling of recessed entrance or narthex, showing <u>vigas</u>, planks laid in herringbone pattern, adzed lintel.

Rattlesnake Springs Historic District Carlsbad vicinity, New Mexico

Betsy Swanson 825 Calle Mejia #1223 Santa Fe, N.M. 87501



(3) Rattlesnake Springs Pond, spring house (C), looking SW. Rattlesnake Springs Historic District Carlsbad vicinity. New Mexico Betsy Swanson 825 Calle Mejia #1223 Santa Fe. N.M. 87501 December 1985



 (3) Rattlesnake Springs Pond in winter, looking NE, showing spring house, pump house, ranger's residence, all (C).

Rattlesnake Springs Historic District Carlsbad vicinity, New Mexico

Betsy Swanson 825 Calle Mejia #1223 Santa Fe, N.M. 87501



(3) Rattlesnake Springs Pond in summer looking NE, showing spring house, pump house, ranger's residence, all (C).

Rattlesnake Springs Historic District Carlsbad vicinity, New Mexico

Betsy Swanson 825 Calle Mejia #1223 Santa Fe, N.M. 87501



 (3) Rattlesnake Springs Pond, limestone block wall of east side of pond, showing iron headgate,
 (C). Looking S.

Rattlesnake Springs Historic District Carlsbad vicinity, New Mexico

Betsy Swanson 825 Calle Mejia #1223 Santa Fe, N.M. 87501



 (3) Rattlesnake Springs irrigation ditches, looking NE toward (1) ranger residence from pond. (C) Headgate in foreground; orchard (4) in background at right. (C).

Rattlesnake Springs Historic District Carlsbad vicinity, New Mexico


Betsy Swanson 825 Calle Mejia #1223 Santa Fe, N.M. 87501 December 1985



Service road, looking E from fruit orchard toward CCC camp area, showing irrigation ditch (3) and horse pasture (6) at right, Western soapberry thicket at left. All (C).

Rattlesnake Springs Historic District Carlsbad vicinity, New Mexico

Betsy Swanson 825 Calle Mejia #1223 Santa Fe, N.M. 87501



(4) Orchard, looking SW.

Rattlesnake Springs Historic District Carlsbad vicinity, New Mexico

Betsy Swanson 825 Calle Mejia #1223 Santa Fe, N.M. 87501



(5) Weeping willows on North Irrigation Ditch, behind orchard, looking NW.(C)

Rattlesnake Springs Historic District Carlsbad vicinity, New Mexico

Betsy Swanson 825 Calle Mejia #1223 Santa Fe, N.M. 87501

October 1986



(6) Pasture at east end of property, looking E toward Guadalupe Mountains and cottonwood trees of Civilian Conservation Corps camp (7), showing road, position of old CCC road (at center) and position of buried swimming pool (in distance at left).(C)

Rattlesnake Springs Historic District Carlsbad vicinity, New Mexico

Betsy Swanson 825 Calle Mejia #1223 Santa Fe. N.M. 87501

October 1986



(6) Pasture west of CCC camp area, looking W. (C) North irrigation ditch (3) at right (C).

Rattlesnake Springs Historic District Carlsbad vicinity, New Mexico

Betsy Swanson 825 Calle Mejia #1223 Santa Fe, N.M. 87501 June 1986




(7) Civilian Conservation Corps camp site with rows of cottonwood trees looking E. (C)

Rattlesnake Springs Historic District Carlsbad vicinity, New Mexico

Betsy Swanson 825 Calle Mejia #1223 Santa Fe, N.M. 87501

June 1986



Horse corral area on stone foundations of CCC Utility Building (7) (C), showing Horse Feed Storage Shed at left (10) (NC), Tack Shed behind it (11) (NC), metal corral (NC), Stone loading ramp at right (7) (C). Looking SE toward Rattlesnake Springs Seep.

Rattlesnake Springs Historic District Carlsbad vicinity, New Mexico

Betsy Swanson 825 Calle Mejia #1223 Santa Fe, N.M. 87501

October 1986



 (8) Henry Harrison homestead house site, in pasture area (6), looking S from yard of ranger residence(C)

Rattlesnake Springs Historic District Carlsbad vicinity, New Mexico

Betsy Swanson 825 Calle Mejia #1223 Santa Fe, N.M. 87501 June 1986



```
(8) Henry Harrison homestead house
   site, Ranger Kim Watson examin-
   ing artifacts, looking W. (C)
Rattlesnake Springs Historic District
Carlsbad vicinity, New Mexico
Betsy Swanson
825 Calle Mejia #1223
Santa Fe, N.M. 87501
 June 1986
```



```
12. Storage shed, looking NE. (NC)
Rattlesnake Springs Historic District
Carlsbad vicinity, New Mexico
Betsy Swanson
825 Calle Mejia #1223
Santa Fe, N.M. 87501
December 1985
```



View of Rattlesnake Springs Historic District, looking west toward Guadalupe Mountains.

Carlsbad vicinity, New Mexico. Betsy Swanson 825 Calle Mejia #1223 Santa Fe, N.M. 87501 October 1986