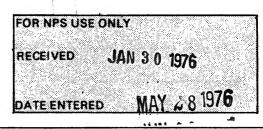


UNITED STATES DEPARTMENT OF THE INTERIOR NATIONAL PARK SERVICE

NATIONAL REGISTER OF HISTORIC PLACES PROPERTY PHOTOGRAPH FORM



SEE INSTRUCTIONS IN HOW TO COMPLETE NATIONAL REGISTER FORMS TYPE ALL ENTRIES ENCLOSE WITH PHOTOGRAPH

1 NAME

HISTORIC

Rockport Historic District

AND/OR COMMON

	VICINITY OF	COUNTY	STATE
Rockport		Knox	Maine
PHOTO REFERENCE		DATE OF PHOTO	November, 1975
NEGATIVE FILED AT Maine Histori	c Preservation Con	mission	

IDENTIFICATION

DESCRIBE VIEW, DIRECTION, ETC. IF DISTRICT. GIVE BUILDING NAME & STREET Rockport Harbor and Waterfront looking north PHOTO NO. 1 0/10



> UNITED STATES DEPARTMENT OF THE INTERIOR NATIONAL PARK SERVICE

NATIONAL REGISTER OF HISTORIC PLACES **PROPERTY PHOTOGRAPH FORM**

FOR NPS US				
RECIEVED	JAN 3	⁰ , 1976	1	
DATE ENTER	IED	MAY	2 8 1976	6

SEE INSTRUCTIONS IN HOW TO COMPLETE NATIONAL REGISTER FORMS **TYPE ALL ENTRIES -- ENCLOSE WITH PHOTOGRAPH**

NAME

HISTORIC

Rockport Historic District

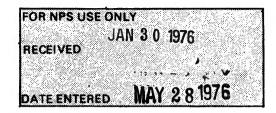
AND/OR COMMON

CITY. TOWNVICINITY OF Rockport	STATE Knox	COUNTY Maine
PHOTO REFERENCE		
PHOTO CREDIT Frank A. Beard	DATE OF PHOTO	November, 197
NEGATIVE FILED AT Maine Historic Preservation	n Commission	
DESCRIBE VIEW, DIRECTION, ETC. IF DISTRICT, GIVE BUILDING NAME	& STREET	ΡΗΟΤΟ ΝΟ.



> UNITED STATES DEPARTMENT OF THE INTERIOR NATIONAL PARK SERVICE

NATIONAL REGISTER OF HISTORIC PLACES PROPERTY PHOTOGRAPH FORM



SEE INSTRUCTIONS IN HOW TO COMPLETE NATIONAL REGISTER FORMS TYPE ALL ENTRIES ENCLOSE WITH PHOTOGRAPH

1	NAME
---	------

HISTORIC

Rockport Historic District

AND/OR COMMON

LOCAT	ION			
CITY, TOWN	Rockport		COUNTY Knox	state Maine
	REFERENCE Frank A. Beard		DATE OF PHOTO	November, 1975
	DAT Maine Histo	oric Preservation Con	mission	

DESCRIBE VIEW, DIRECTION, ETC. IF DISTRICT, GIVE BUILDING NAME & STREET

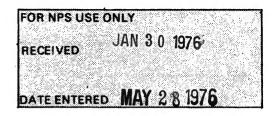
Houses # 18,19,20,21 looking northwest

PHOTO NO.



> UNITED STATES DEPARTMENT OF THE INTERIOR NATIONAL PARK SERVICE

NATIONAL REGISTER OF HISTORIC PLACES PROPERTY PHOTOGRAPH FORM



SEE INSTRUCTIONS IN HOW TO COMPLETE NATIONAL REGISTER FORMS TYPE ALL ENTRIES ENCLOSE WITH PHOTOGRAPH

F
г
_

HISTORIC

Rockport Historic District

AND/OR COMMON

2 LOCATION

CITY, TOWN	Rockport	VICINITY OF	county Knox	STATE Maine
3 РНОТО	REFERENCE			
PHOTO CREDIT	Frank A. Beard	•	DATE OF PHOTO	November, 1975

NEGATIVE FILED AT Maine Historic Preservation Commission


IDENTIFICATION

DESCRIBE VIEW, DIRECTION, ETC. IF DISTRICT, GIVE BUILDING NAME & STREET Capt. Oliver Amesbury house (50) doorway looking northeast 4 4 10



UNITED STATES DEPARTMENT OF THE INTERIOR NATIONAL PARK SERVICE

NATIONAL REGISTER OF HISTORIC PLACES PROPERTY PHOTOGRAPH FORM



SEE INSTRUCTIONS IN HOW TO COMPLETE NATIONAL REGISTER FORMS TYPE ALL ENTRIES -- ENCLOSE WITH PHOTOGRAPH

1 NAME

HISTORIC

Rockport Hisotric District

AND/OR COMMON

2 LOCAT	ION			
CITY, TOWN	Rockport	VICINITY OF	STATE Knox	COUNTY Maine
3 РНОТО	REFERENCE			
PHOTO CREDIT	Frank A. Beard DAT Maine Histori	c Preservation Commi	DATE OF PHOTO ssion	November, 1975
	FICATION	CT, GIVE BUILDING NAME & STREE	r	ΡΗΟΤΟ ΝΟ.

Philander J. Carleton House (69) looking east

5 alia

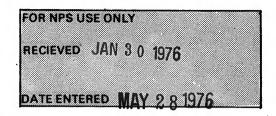
GP0 892-454



BIAB ATT

UNITED STATES DEPARTMENT OF THE INTERIOR NATIONAL PARK SERVICE

NATIONAL REGISTER OF HISTORIC PLACES PROPERTY PHOTOGRAPH FORM



SEE INSTRUCTIONS IN HOW TO COMPLETE NATIONAL REGISTER FORMS TYPE ALL ENTRIES -- ENCLOSE WITH PHOTOGRAPH

HISTORIC Rockport Historic District		
AND/OR COMMON	42.00	
LOCATION		
CITY, TOWNVICINITY OF Rockport	STATE Knox	COUNTY Maine
PHOTO REFERENCE		
PHOTO CREDIT Frank A. Beard	DATE OF PHOTO	November, 1975
NEGATIVE FILED AT Maine Historic Preservation Con	mission	

IDENTIFICATION

DESCRIBE VIEW, DIRECTION, ETC. IF DISTRICT, GIVE BUILDING NAME & STREET Rockport High School (81) looking north

PHOTO NO. 10



> UNITED STATES DEPARTMENT OF THE INTERIOR NATIONAL PARK SERVICE

NATIONAL REGISTER OF HISTORIC PLACES PROPERTY PHOTOGRAPH FORM

RECIEVED	JAN 3 0 1976	

SEE INSTRUCTIONS IN HOW TO COMPLETE NATIONAL REGISTER FORMS TYPE ALL ENTRIES -- ENCLOSE WITH PHOTOGRAPH

1	N	A	N	1]	ŀ
-					

HISTORIC

Rockport Historic District

AND/OR COMMON

LOCATION			
CITY.TOWN Rockport	VICINITY OF	state Knox	COUNTY Maine
PHOTO REFERENCE			·
PHOTO CREDIT Frank A. Beard		DATE OF PHOTO	November,1975

NEGATIVE FILED AT Maine Historic Preservation Commission

IDENTIFICATION

DESCRIBE VIEW, DIRECTION, ETC. IF DISTRICT, GIVE BUILDING NAME & STREET

Rockport Opera House (99) looking southeast

PHOTO NO. 7 MIO



> UNITED STATES DEPARTMENT OF THE INTERIOR NATIONAL PARK SERVICE

NATIONAL REGISTER OF HISTORIC PLACES PROPERTY PHOTOGRAPH FORM

FOR NPS U	SE ONLI	(
RECIEVED	JAN 9	0 1	976		
0 4 7F FM7F	. I	MAY	28	1976	
DATE ENTE	RED				

SEE INSTRUCTIONS IN HOW TO COMPLETE NATIONAL REGISTER FORMS TYPE ALL ENTRIES -- ENCLOSE WITH PHOTOGRAPH

1	NAME

HISTORIC

Rockport Historic District

AND/OR COMMON

2 LOCATION		· · · · · · · · · · · · · · · · · · ·	
CITY, TOWN Rockport	VICINITY OF	state Knox	COUNTY Maine
3 PHOTO REFERENCE PHOTO CREDIT Frank A. Beard		DATE OF PHOTO	November, 1975
NEGATIVE FILED AT Maine Histori	c Preservation Comm	nission	
4 IDENTIFICATION			
DESCRIBE VIEW, DIRECTION, ETC. IF DISTRIC	T, GIVE BUILDING NAME & STRE	ET	PHOTO NO

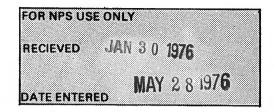
Carleton (Shepherd) Block (96) looking southeast

8 ap 10



UNITED STATES DEPARTMENT OF THE INTERIOR NATIONAL PARK SERVICE

NATIONAL REGISTER OF HISTORIC PLACES PROPERTY PHOTOGRAPH FORM



SEE INSTRUCTIONS IN HOW TO COMPLETE NATIONAL REGISTER FORMS TYPE ALL ENTRIES -- ENCLOSE WITH PHOTOGRAPH

HISTORIC

Rockport Historic District

AND/OR COMMON

CITY, TOWN	Rockport	VICINITY OF	STATE Knox	COUNTY Maine
РНОТО	REFERENCE			
PHOTO CREDIT	Frank A. Beard		DATE OF PHOTO	November, 1975
NEGATIVE FILE		ric Preservation Con	mmission	
IDENTI	FICATION			
DESCRIBE VIEW	V, DIRECTION, ETC. IF DISTRIC	CT, GIVE BUILDING NAME & STREE	T	PHOTO NO.
	Martin Block (9 southeast	5) and Union Block	(94) looking	9 4/10 GPO 85



UNITED STATES DEPARTMENT OF THE INTERIOR NATIONAL PARK SERVICE

NATIONAL REGISTER OF HISTORIC PLACES PROPERTY PHOTOGRAPH FORM

RECIEVED	JAN 3 0 1976
	- 10/0

SEE INSTRUCTIONS IN HOW TO COMPLETE NATIONAL REGISTER FORMS
TYPE ALL ENTRIES ENCLOSE WITH PHOTOGRAPH

1	NAME								
	HISTORIC	Rockport	Historic	District					
	AND/OR COMM	ON		<u> </u>	-43				
2	LOCAT	ON							
	CITY, TOWN	Rockport		VICINITY OF		STATE	Knox	COUNTY Ma:	ine
3	РНОТО	REFERE	NCE						
	PHOTO CREDIT	Frank A. Maine		Preservation		DATE OF	рното	November,	1 97 5
А	IDENTI	FICATIO	N						
				VE BUILDING NAME &	STREET			PHOTO NO.	

Enos E. Ingraham Company Store (30) looking east

10 0p10



MAINE: LINCOLN COUNTY ALNA MEETING HOISE

JUN 1978 PHOTOGRAPH BY WALTER SMALLING, JR.



MANNE: KNOX COUNTY ROCKPORT BAPTIST CHURCH

PROPERTY OF THE NATIONAL REGISTER





PHOTOGRAPH BY WALTER SMALLING, JR.

JUN 7 1079



ROCKPORT NISTORIC DISTRICT VINNEROM HARBOR

ROCKPURT

MAINE: KNOX CONTY