1565

United States Department of the Interior National Park Service

National Register of Historic Places Registration Form



NATIONAL REGISTER

This form is for use in nominating or requesting determinations of eligibility for individual properties or districts. See instructions in *Guidelines* for *Completing National Register Forms* (National Register Bulletin 16). Complete each item by marking "x" in the appropriate box or by entering the requested information. If an item does not apply to the property being documented, enter "N/A" for "not applicable." For functions, styles, materials, and areas of significance, enter only the categories and subcategories listed in the instructions. For additional space use continuation sheets (Form 10-900a). Type all entries.

(Form 10-900a). Type all entries.			
1. Name of Property			
historic name	Christian-Patterson R	ental Property	
other names/site number			
2. Location			
street & number	244 East 16th Avenue		N/A not for publication
city, town	Eugene		N/a vicinity
state Oregon	code OR county	Lane code	2039 zip code 97401
			·····
3. Classification			
Ownership of Property	Category of Property		f Resources within Property
X private	<u>x</u> building(s)	Contributir	ng Noncontributing
public-local	district		buildings
public-State	site		sites
public-Federal	structure		structures
	object		objects
			Total
Name of related multiple prop	perty listing:	Number of	f contributing resources previously
	y Neighborhood Historic	and listed in th	e National Register <u>N/A</u>
Architectural Resource 4. State/Federal Agency	Contilication	······	· · · · · · · · · · · · · · · · · · ·
4. State/Federal Agency	Certification		
	on State Historic Preser	vation Office	September 1, 1991 Date
State or Federal agency and t			
In my opinion, the property	meets does not meet the N	lational Register criteria.	See continuation sheet.
Signature of commenting or o	ther official		Date
State or Federal agency and t	bureau		· · · · · · · · · · · · · · · · · · ·
5. National Park Service	Certification		ed in the
I, hereby, certify that this prop		inter	ed In State
Antered in the National Re	nister /	Natic	nal Regime
See continuation sheet.	Alle	us Area	10/24/41
determined eligible for the		- population	
Register. See continuation			
determined not eligible for			
National Register.			
Hallona Hogister.			
			· · · · · · · · · · · · · · · · · · ·
removed from the National	Register.		
removed from the Nationa other, (explain:)	Register.		
removed from the Nationa other, (explain:)	I Register.		
		ignature of the Keeper	Date of Action

6. Function or Use			
Historic Functions (enter categories from instructions)	Current Functions (enter categories from instructions)		
Domestic: single dwelling	Domestic: multiple dwelling		
7. Description			
Architectural Classification (enter categories from instructions)	Materials (enter categories from instructions)		
	foundation <u>concrete</u>		
Late Victorian: Italianate	foundation <u>concrete</u> walls <u>wood: weatherboard</u>		
Late Victorian: Italianate			

Describe present and historic physical appearance.

X See continuation sheet

National Register of Historic Places Continuation Sheet

Section number _____ Page ____

The Christian-Patterson Rental Property is located at 244 East 16th in Eugene, Oregon. Facing north on 16th, the house was constructed in the late 1800s by Daniel Christian. The Italianate style house is two stories in height with a hip roof and various shed and gable roof additions.

SETTING

Located on Tax Lot 8000 Map number 17033144 in the Pearl Addition of Eugene in the West University Neighborhood, the house has two large Black Locust trees on the front elevation and a Big Leaf Maple is on the back of the lot.

<u>PLAN</u>

The main portion of the house is a square plan measuring 22×22 with various extensions enlarging the house to 52×42 . The square volume, along with a one story wing on the east elevation with an enclosed front porch, are the original portions of the house. The front porch was enclosed sometime after 1925. The house was added onto quite early according to the 1912 Sanborn Maps which show these additions; a single story wing on the rear (south) elevation covered with a hip roof, and a small shed roof projection on the side (west) elevation. Another later addition was made to the east elevation.

EXTERIOR

The exterior of the house is distinguished by shiplap siding, cornerboards, wide water table and frieze board. The deep cornice is embellished with paired scrolled brackets, three sets per elevation.

The front elevation of the original building is comprised of two 1/1 double hung wood sash windows on the second floor and a door and bay window directly below on the first floor. The door and windows are capped with prominent architraves supported by curved brackets. The three sided bay window has a deep cornice supported by brackets, and a wide frieze board. Below the windows in the bay are inset wood panels. The front entrance has an original transom window. The front door is not original nor is the concrete stoop.

Recessed about 1' from the two story portion of the building, the enclosed front porch is covered with shiplap siding. Paired multi-paned windows are on the front elevation and another pair are on the west elevation of the enclosed porch. The front door to the porch on the front elevation is covered with a shed roof.

The east elevation is comprised of a series of volumes, a result of the various additions. The original hip roof one story wing is in the center and is flanked by the enclosed front porch addition and the shed roof addition. The original portion is intact with a single 1/1 double hung wood sash window in the center. The detailing is identical to that of the two story volume including window architrave, brackets, deep cornice and shiplap siding.

National Register of Historic Places Continuation Sheet

Section number 7 Page 3

The east elevation of the enclosed porch is an extension of the front elevation. The shed roof addition which is to the rear of the east elevation, is covered with shiplap siding and has a single multi-paned hinged window in the center. This addition is attached to the rear addition. Internally this addition houses a bedroom.

The rear elevation is almost totally obscured by an ivy covered telephone pole on the east end. The house is very close to the property line which is defined by a concrete block fence. On the other side is a building which is also only a few feet from the fence. The rear elevation of the two story volume exhibits two 1/1 double hung wood sash windows at the second floor. All original detailing is intact. The single story wing has no window openings on the rear elevation. The siding on the addition is shiplap with cornerboards.

The west elevation of the two story volume has four windows two above and two below. All window detailing is intact as is the siding, corner boards, frieze board, brackets and deep cornice. To the south of the two story volume is a small one story shed roofed addition which houses a bathroom. It is covered with board and batten siding and has a single multi-pane over one double hung window.

The side porch on the west elevation has been reduced in size due the extension of the side wall of the rear wing. The porch has a low shiplap sided wall. Two boxed columns sit atop this wall and support the shed porch roof which has a wide frieze board. A door to this porch from a back bedroom has been boarded over.

INTERIOR

Apartment #1

The interior plan of the original two story portion of the house is comprised of a stair hall on the east wall and rooms to the west and south. The front door opens onto a stair hall which has an original staircase leading to the second floor. The turned newel post and balusters are painted as is the handrail. The room retains original 12" high baseboard trim and unadorned door trim. The floor is composed of painted 3 1/2" fir planks. The living room is to the right of the stairs through a paneled door which appears original. The living room is intact with 12" high baseboards, 14' high ceilings with picture railing, and unadorned wood window trim. The floors are painted fir. A bay window is on the front wall of the room and a double hung window is on the west wall. The existing kitchen is accessed off the living room and has an original window on the west wall. The ceiling has been lowered in this room. Further south, behind the kitchen is a bedroom. It is located in the later rear wing and has no windows. A bathroom is located off this bedroom to the west occupying the small shed roof addition on the west elevation. To the east of the kitchen is a large closet which was added and now occupies a portion of the entrance hall. Some original door hardware remains.

The second floor is comprised of three bedrooms and one bath. A double hung window at the top of the stairs on the rear wall is original. The three bedrooms are located on the west and north walls. All second floor windows are original. The base of the double hung windows is almost at floor level. The partition walls of the three bedrooms have been altered several times. The original

National Register of Historic Places Continuation Sheet

Section number ____ Page ____

ceiling height is intact and some of the original wood trim remains. The floor is painted fir. Some original door hardware remains.

A wall added behind the stairs along the east wall now divides the house into two units. Originally there was an opening which provided access to the original single story wing in this location behind the stairs. This single story portion was probably a sitting room.

Apartment #2

Access to the east unit is through the enclosed porch addition. Though enclosed, the original shiplap siding on the east wall of the two story volume, is exposed on the interior. Further identifying this porch addition is a wood frame along the walls and ceiling at the juncture. Also the ceiling in this portion is tongue and groove. This enclosed porch area and the original single story volume comprise the living room for this unit. A closet is on the west wall. The kitchen is located off the living room to the south in the hipped roof rear addition. A bedroom is south of the kitchen and another bedroom is to the east occupying the shed roof addition. A bathroom is to the west of the bedrooms. This bathroom was added when the west wall was extended.

ALTERATIONS

As mentioned before, most of the additions were made to the house prior to 1912. The rear hipped gable wing and the small shed roof addition on the west elevation appear on the 1912 Sanborn Map. A later shed roof addition was made to the east elevation (1943) and is attached to the hipped gable wing. The front porch was enclosed (date unknown) and the side wall of the west elevation was moved forward, reducing the size of the side porch.

The interior partition walls on the second floor have been moved. The first floor plan is intact with the exception of the addition of a wall which divides the house into two units.

<u>CHAIN OF TITLE</u>

Ellsworth Stuckley bought the subject land in 1868 from the United States Government. In 1869 the property was sold to Daniel Christian. Daniel Christian's daughter Etha Christian is shown as owner of the property later in 1869. In 1903, Mrs. Sarah Patterson purchased the property from Etha Christian and her brother John Christian. In 1912 Mrs. Sarah Patterson sold the property to Aaron Stricker and family. In 1940, the Stricker property was sold to T.C. and Inez Bradley. The Bradleys sold the property to M. Patton in 1946. In 1971, Jessie (Bottom) Patton acquired the property. Rex Nicoud purchased the property from Patton later that same year. Nicoud sold the property to M. & C Investment Company in 1978. In 1985, the property was sold to H. Fine Profit Share.

8. Statement of Significance		
Certifying official has considered the significance of this pro	perty in relation to other properties:	
Applicable National Register Criteria A B XC	D	
Criteria Considerations (Exceptions)	D DE F G	
Areas of Significance (enter categories from instructions) Architecture	Period of Significance c.1890 - c.1912	Significant Dates
	Cultural Affiliation	
Significant Person N/A	Architect/Builder Unknown	

State significance of property, and justify criteria, criteria considerations, and areas and periods of significance noted above.

9. Major Bibliographical References

	X See continuation sheet	
Previous documentation on file (NPS):		
preliminary determination of individual listing (36 CFR 67)	Primary location of additional data:	
has been requested	State historic preservation office	
previously listed in the National Register	Other State agency	
previously determined eligible by the National Register	Ederal agency	
designated a National Historic Landmark	Local government	
recorded by Historic American Buildings		
	X Other	
recorded by Historic American Engineering	Specify repository:	
Record #	City of Eugene Department of Planning and Development	
10 Geographical Data		
10. Geographical Data	<u>777 Pearl Street, Eugene OR 97401</u> East, Oregon 1:24000	
Acreage of property 0.09 acres Eugene	East, Oregon 1:24000	
UTM References		
	B	
Zone Easting Northing	Zone Easting Northing	
c L L L L L L L L L L L L L L L L L L L		
	See continuation sheet	
Verbal Boundary Description		
The nominated area is located in SE_4^1 SE_4^1 Sec Meridian, in the City of Eugene, Lane County at said location.	tion 31, Township 17S, Range 3W, Willamette , Oregon, and is identified as Tax Lot 8000	
	See continuation sheet	
Boundary Justification		
The nominated are includes the entire urban building.	tax lot associated with the historic	
	See continuation sheet	
11. Form Prepared By		
name/titleKimberly Demuth, Kimberly Lak	in	
organization Demuth/Glick Consultants for		

organization	Demuth/Glick Consultants for the	<u></u> date	January 15, 1991
street & number	1314 NW Irving St., Suite 510 Of	E Eugenetelephone	(503) 224-0043
•	Portland		Oregon zip code 97209

National Register of Historic Places Continuation Sheet

Section number 8 Page 2

The Italianate style Christian-Patterson Rental Property, constructed in the late 1800s, is architecturally significant under criterion c as an example of the Residential/Single Family property type (historic use) within the West University Neighborhood. There are 339 resources identified as the Residential/Single Family property type within the study area. A total of five resources within this property type are in the Italianate style. There are a total of 11 Italianate buildings in the entire West University Neighborhood. The Christian-Patterson Rental Property is notable for its integrity, distinction and associative value and meets registration requirements for the National Register of Historic Places as identified in the "West University Neighborhood Cultural Resources Survey".

Though current condition of the building is poor, the significant features such as the shiplap siding, corner boards, Italianate brackets, bay window, and original hip roof forms are intact. Though it has been converted into two apartment units, the buildings retains its appearance as a single family residence on the exterior. It is the present owners' intent to rehabilitate the house. The house is an excellent example of the Italianate style. The Italianate style was popular in Oregon between 1855 and 1890. This house was probably constructed around 1890.

The property was owned by various members of the pioneer Christian family from 1869 through 1912. Research has revealed that none of the family members lived at this address. It was apparently always used as income property by the family. The Stricker family, the next property owner, also did not use the house for their residence. Although the chain of title has been researched, no building date has been determined. The house appears on the 1912 Sanborn map. Earlier Sanborn maps did not include this portion of Eugene as it was considered to be the outskirts of the city.

SARAH (CHRISTIAN) PATTERSON

Sarah Patterson was born Sarah Christian, in 1847. In June of 1922 she married Abram S. Christian. Sarah acquired the property from her sister Etha (Ethenda) Christian just two years before Etha died. Not much is known about Mrs. Sarah Patterson except that she owned this property and the one adjacent at 1605 Pearl and lived approximately one or two houses away on Pearl Street. Both properties were used for income purposes. Sarah Patterson's husband, Abraham (sometimes spelled Abram) was a significant person in Eugene history as he was elected to state assembly in 1858 and was the first postmaster in Eugene, a post he held for 17 years. Abram died in 1902, one year prior to Sarah's acquiring the subject property.

National Register of Historic Places Continuation Sheet

Section number ____ Page ____

BIBLIOGRAPHY

Cascade Title Company.

City of Eugene Building Permits.

Lane County and City of Eugene Directories.

Lane County Museum. Vertical Files.

Planning Department, City of Eugene and Land and Community Associates. "West University Neighborhood Cultural Resources Survey", Eugene, Oregon. August 1987.

Sanborn Fire Insurance Maps. 1895, 1902, 1912, 1925.

• • · · · •

OREGON CULTURAL RESOURCE INVENTORY CITY OF EUGENE

FINAN. STATUS: HISTORIC NAME: DATE OF CONSTRUCTION: CA. 1890 COMMON NAME: ORIGINAL USE: One-Family Resid. AVE PRESENT USE: Multi-Unit Resid ADDRESS: 244 E 16TH EARLY AD: 120 E 16TH AVE DATE: S1912 OWNER: M & C Investments ARCH./BLDR.: 1509 Willamette ARCH./STYLE: Italianate ADDR: Eugene, Oregon 97401 T/R/S# 17 3 31 SE 1/4 SE 1/4 **INTEGRITY:** Major Modifications MAP NO.: 17033144 TAXLOT: 8000 THEME: 002 ADD: PEARL BLK: LOT: PROP. GROUP 1 1 ZONING: Community Comm. Dist. PLAN SHAPE: Rectangular #STORIES:2.0 BASEMENT (Y/N/?): N FOUNDATION MATERIAL: Concrete ROOF FORM & MATERIALS: Hipped/composition shingle on main structure WALL CONSTRUCTION: Wood stud STRUCTURAL FRAME: Light wood frame PRIMARY WINDOW TYPE: Wood, double hung, 1/1 EXT. SURFACING MATERIALS: Shiplap siding DECORATIVE FEATURES: Bay windows, roof brackets OTHER: CONDITION: Deteriorated MOVED: N DATE MOVED: EXT. ALTERATIONS/ADDITIONS(DATED): Infill room addition to NE, rear addition to south, east shed NOTEWORTHY LANDSCAPE FEATURES: Bglf mpl in rear, Scotch pine on alley, Bl locust in front & on 16th. ASSOCIATED STRUCTURES: none KNOWN ARCHAELOGICAL FEATURES: none GEOG. LOC. & IMMED. SETTING Mid-block on alley, in mixed use area on quiet st. Located in SW section of survey area. PHYSICAL DESCRIPTION: This 2 story Italianate styled single family res. is

located on the middle of the lot, mid-block, flat site, facing north. In deteriorated condition, it is presently a multi-unit res. with major modifications. A rectangular plan on a concrete wall foundation, it has no basement. The hipped roof is covered with comp. shing. Of light wood framing, the wood stud walls are surfaced with shiplap siding. The windows are wood, double hung, 1/1. Outstanding decorative features include the bay windows, roof brackets. Alterations include infill room addition to NE, rear addition to south, east shed. Noteworthy landscape features, locust street trees.

SOURCES: Polk 1932-38 146e0121; Korstad 1933-38 146e0075; EMR 146e0123 9/17/27 p 12

ROLL NO.:00RECORDED BY:Land & Community Assoc.NEGATIVE NO. 000RESEARCHED BY:RZM, KASSLIDE ROLL#:000DATE RECORDED:0/0/0SLIDE NO:000000FIELD INVENTORY NO:00000STATE INVENTORY NO:3998

OREGON CULTURAL RESOURCE INVENTORY CITY OF EUGENE

HISTORIC NAME: ADDRESS: 244 E 16TH T/R/S# 17 3 31 SE 1/4 SE 1/4 AVE TAXLOT: 8000

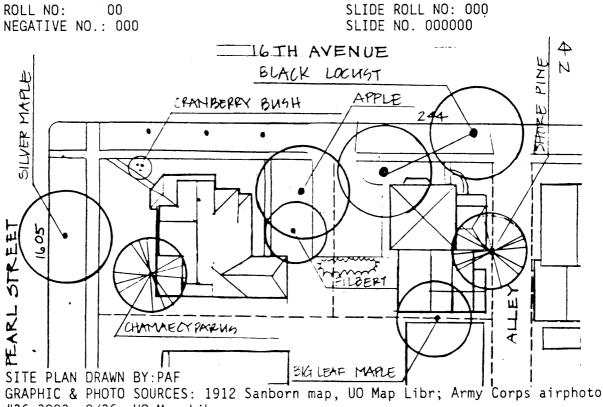
244 East 16th was built before 1912, probably circa 1890, judging by its style. Its original address, changed in 1913, was 120 E.16th. Very little is known about its history. In 1931 it was occupied by Emery C. and Helen Murphy. Murphy was a painter and carpenter. The house was vacant in 1934. By 1938 it was occupied by Donna Peachey, a widow, and her two minor children. This building is a good example of the Italianate style, though lacking much of its early ornament. It has had several additions which predate 1936 and only minor modifications since. Its integrity is high.- ?

> FIELD SURVEY NO: 00000 STATE INVENTORY NO: 3998

OREGON CULTURAL RESOURCE INVENTORY CITY OF EUGENE

HISTORIC NAME: ADDRESS: 244 E 16TH T/R/S# 17 3 31 SE 1/4 SE 1/4 AVE TAXLOT: 8000

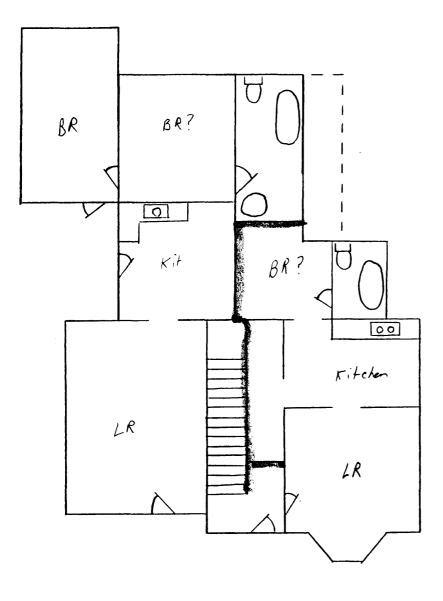




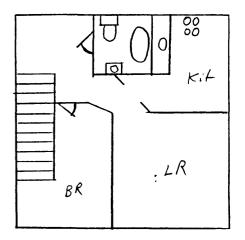
#36-3883, 8/36, UO Map Libr.

FIELD SURVEY NO: 00000 STATE INVENTORY NO: 3998 244 E. 16th Existing

N¥



•



.



