



Historic Newkirk Lodge I.O.O.F., now Stephens Realty and Helmuts Bakery (from Right to Left) Newkirk, Oklahoma Photographer: Laurie Croft Mav. 1983 Oklahoma Historical Preservation Survey Oklahoma State University Front view, facing East



- Houser Hardware and north half of Security 2 Abstract (from Left to Right) Newkirk, OK
- Photographer: Laurie Croft
- May, 1983
- Oklahoma Historical Preservation Survey
- Oklahoma State University
- Front view, facing East and slightly South




- Masonic Temple
- Newkirk, OK
- Photographer: Laurie Croft
- Mav. 1983
- Oklahoma Historical Preservation Survey

- Oklahoma State University
- Front view, facing East



R & G Style Shop, Sooner Federal Savings, and North part of Masonic Temple (from left to right) Newkirk, OK Photographer: Laurie Croft May, 1983 Oklahoma Historical Preservation Survey Oklahoma State University Front view, facing East



- Eastman National Bank Newkirk, OK Photographer: Laurie Croft
- May, 1983
- Oklahoma Historical Preservation Survey
- Oklahoma State University
- View of north side and of front, facing east and slightly south



- Albright Title and Trust Newkirk, OK
- Photographer: Laurie Croft
- May, 1983
- Oklahoma Historical Preservation Survey

- Oklahoma State University
- View of south side and of front, facing northeast



Alvina's and Otasco

- Newkirk, OK
- Photographer: Laurie Croft May, 1983
- Oklahoma Historical Preservation Survey
- Oklahoma State Univeristy
- Front view, facing east



Historic Thomas and Kuchler 8 Buildings, now R & M Cafe, and south half of vacant building (from right to left) Newkirk, OK Photographer: Laurie Croft

Oklahoma Historical Preservation Survey

Oklahoma State University

Front view, facing east



Historic P.S. Mason and Stanley Buildings 9 and north half of vacant building (from left to right)

Newkirk, OK

Photographer: Laurie Croft Oklahoma Historical Preservation Survey

Oklahoma State University

Front view, facing east



Newkirk Body and Paint and storage building (left to right) Newkirk, OK Photographer: Laurie Croft Oklahoma Historical Preservation Survey Oklahoma State University View of north side and front, facing east and slightly south



Endicott Hotel and Historic Cory 11 building, now Doyle's Barber Shop (right to left)

Newkirk, OK

Photographer: Laurie Croft

Oklahoma Historical Preservation Survey

Oklahoma State University

View of north side and front, facing west and slightly south



- Historic Cory building, now Doyle's 12 Barber Shop,
- Historic J.C. Columbia Building, now Bar
- Next Door, and
- Historic C.E. Vogle building
- Newkirk, Oklahoma
- Photographer: Laurie Croft
- Oklahoma Historic Preservation Survey.
- Oklahoma State University
- View of front, facing west



South half of Newkirk Herald Journal, 13 Historic Endicott building, now Char Ron Lounge, and north half of Antique shop (R-L) Photographer: Laurie Croft Oklahoma Historic Preservation Survey Oklahoma State University View of front, facing west



Farmer's National Bank, now under restoration, Antique shop and historic Endicott building, now Char Ron Lounge (L to R) 14

Photographer: Laurie Croft Oklahoma Historic Preservation Survey Oklahoma State University View of south side of bank and fronts, facing west and slightly north




McCleary Hutton Insurance Agency and north half of Endslev's Donuts (R to L) 15 Photographer: Laurie Croft Oklahoma Historic Preservation Survey


Oklahoma State University View of front, facing west



- Historic W.S. Brown building, 16 now Chelsea Fair Antiques and historic First National Bank, now various offices (R to L)
- Photographer: Laurie Croft
- Oklahoma Historic Preservation Survey
- Oklahoma State University
- View of front, facing west




Historic First National Bank, 17 now various offices, and historic Barnes building, now a dental clinique Photographer: Laurie Croft Oklahoma Historic Preservation Survey Oklahoma State University View of front, facing north and slightly west



West corner of Historic First National 18 Bank, now used for various offices; historic Barnes building, now a dental clinique; and Simon's Pharmacy (R to L) Photographer: Laurie Croft Oklahoma Historic Preservation Survey Oklahoma State University View of front, facing north and slightly west



Newkirk Beauty Salon and Crestview Cleaners, and Clip "N" Curl (R to L) Photographer: Laurie Croft Oklahoma Historic Preservation Survey Oklahoma State University View of front, facing north



Newkirk Electronics, vacant building 20 and Clip 'N' Curl (L to R) Photographer: Laurie Croft Oklahoma Historic Preservation Survey Oklahoma State University View of front, facing north



Historic Park Hotel, 21 now the American Legion Hall; Teentown (L to R) Photographer: Laurie Croft Oklahoma Historic Preservation Survey Oklahoma State University View of west side of Park Hotel, and fronts facing northeast