

Dilucto's Mill: Early shotograph shows orginal mult flanked on ether side by sheds of a late of Construction date

Form No. 10-301a

(₽ev. 10-7.+)

UNITED STATES DEPARTMENT OF THE INTERIOR NATIONAL PARK SERVICE

NATIONAL REGISTER OF HISTORIC PLACES PROPERTY PHOTOGRAPH FORM

RECEIVED JAN 1.5 1976

DATE ENTERED MAY 2.8 1976

SEE INSTRUCTIONS IN HOW TO COMPLETE NATIONAL REGISTER FORMS

TYPE ALL ENTRIES ENCLOSE WITH PHOTOGRAPH

1 NAME

HISTORIC

AND/OR COMMON

Gilreath's Millo

2 LOCATION

CITY, TOWN Greer

X_VICINITY OF

COUNTY Greenville

South Carolina

3 PHOTO REFERENCE

PHOTO CREDIT Unknown

DATE OF PHOTO about 1920

NEGATIVE FILED AT


Private files: Earline G. Hungerford White, Rt. 7, Greer, S.C.

4 IDENTIFICATION

DESCRIBE VIEW, DIRECTION, ETC. IF DISTRICT, GIVE BUILDING NAME & STREET

Early photograph-Gilreath's Mill (shows original mill flanked on either side by sheds of a later construction date.)

рното NO 1 4 8



Theath mill the process 161 showing east & noted sides

Form No. 10-301a (Pev. 10-7-)

UNITED STATES DEPARTMENT OF THE INTERIOR
NATIONAL PARK SERVICE

NATIONAL REGISTER OF HISTORIC PLACES PROPERTY PHOTOGRAPH FORM

FOR NPS USE ONLY
RECEIVED JAN 1 5 1976

MAY 2 8 1976

SEE INSTRUCTIONS IN HOW TO COMPLETE NATIONAL REGISTER FORMS

TYPE ALL ENTRIES ENCLOSE WITH PHOTOGRAPH

1 NAME

HISTORIC

AND/OR COMMON reath's Mill

2 LOCATION

CITY, TOWN Greer

X VICINITY OF

Greenville

South Carolina

1 PHOTO REFERENCE

PHOTO CREDITMrs. B.T. Whitmire

November 1971

DATE OF PHOTO

NEGATIVE FILED AJ Private Files: Earline G. Hungerford White, Rt. 7, Greer, S.C.

4 IDENTIFICATION

DESCRIBE VIEW, DIRECTION, ETC. IF DISTRICT, GIVE BUILDING NAME & STREET

scribe view direction etc. if district give building name & street

View of mill from S.C. Highway 101 showing east & north sides

2 48


Loc. Vien of mile from SC. Highway 101

Howing Past worth

HPS Nun

Title:

248



Form No. 10-301a (Pev. 10-7 +)

UNITED STATES DEPARTMENT OF THE INTERIOR NATIONAL PARK SERVICE

NATIONAL REGISTER OF HISTORIC PLACES PROPERTY PHOTOGRAPH FORM

FOR NPS USE ONLY RECEIVED JAN 1.5 1976 MAY 28 1976 DATE ENTERED

SEE INSTRUCTIONS IN HOW TO COMPLETE NATIONAL REGISTER FORMS TYPE ALL ENTRIES ENCLOSE WITH PHOTOGRAPH

NAME

HISTORIC

8 8 L 8 A

NP

Ti

AND/OR COMMON Gilreath's Mill

LOCATION

CITY, TOWN Greer XVICINITY OF

Greenville

South Carolina

PHOTO REFERENCE

PHOTO CREDIT Mrs. B.T. Whitmire

DATE OF PHOTO November, 1971 NEGATIVE FILED AT Private Files: Earline G. Hungerford White, Rt.7, Greer, S.C.

IDENTIFICATION

DESCRIBE VIEW, DIRECTION, ETC. IF DISTRICT, GIVE BUILDING NAME & STREET

View of south end of mill & wheel from S.C. Highway 101

PHOTO NO



GilReath's Mill: lest facade (4)

Form No. 10-301a (Pev. 10-7.)

UNITED STATES DEPARTMENT OF THE INTERIOR
NATIONAL PARK SERVICE

NATIONAL REGISTER OF HISTORIC PLACES PROPERTY PHOTOGRAPH FORM

FOR NPS USE ONLY

RECEIVED JAN 15

MA

DATE ENTERED

SEE INSTRUCTIONS IN HOW TO COMPLETE NATIONAL REGISTER FOR TYPE ALL ENTRIES ENCLOSE WITH PHOTOGRAPH

1 NAME

HISTORIC

AND/OR COMMON Gilreath's Mill

2 LOCATION

CITY, TOWN Greer

X__VICINITY OF

COUNTY Greenville

South C

3 PHOTO REFERENCE

PHOTO CREDIT

DATE OF PHOTO 1972

NEGATIVE FILED AT Private files of photographer

4 IDENTIFICATION

DESCRIBE VIEW. DIRECTION, ETC. IF DISTRICT, GIVE BUILDING NAME & STREET left facade



Form No. 10-301a (Pev. 10-7 i)

> UNITED STATES DEPARTMENT OF THE INTERIOR NATIONAL PARK SERVICE

NATIONAL REGISTER OF HISTORIC PLACES PROPERTY PHOTOGRAPH FORM

FOR NPS USE ONLY RECEIVED JAN 1.5 1976 MAY 28 1976 DATE ENTERED

SEE INSTRUCTIONS IN HOW TO COMPLETE NATIONAL REGISTER FORMS TYPE ALL ENTRIES ENCLOSE WITH PHOTOGRAPH

NAME

HISTORIC

AND/OR COMMON

Gilreath's Mill

LOCATION

CITY. Greer

VICINITY OF

COUNTY Greenville

DATE OF PHOTO

South Carolina

PHOTO REFERENCE

PHOTO CREDIT

Georgianna Graham

NEGATIVE FILED AT S.C. Appalachian Council of Governments

IDENTIFICATION

DESCRIBE VIEW, DIRECTION, ETC. IF DISTRICT, GIVE BUILDING NAME & STREET

1/30/75

Mill wheel on stream directly behind Gilreath's Mill

PHOTO NO

c. mile wheel on Stream directly behan



(1) Stone used for grinding wiew: Gilneath's Mill

Form No. 10-301a (Pev. 10-7-)

UNITED STATES DEPARTMENT OF THE INTERIOR NATIONAL PARK SERVICE

NATIONAL REGISTER OF HISTORIC PLACES PROPERTY PHOTOGRAPH FORM

FOR NPS USE ONLY
RECEIVED JAN 1.5 1976

DATE ENTERED MAY 2.8 1976

SEE INSTRUCTIONS IN HOW TO COMPLETE NATIONAL REGISTER FORMS
TYPE ALL ENTRIES ENCLOSE WITH PHOTOGRAPH

1 NAME

HISTORIC

AND/OR COMMON Gilreath's Mill

2 LOCATION

CITY, TOWN Greer

X_VICINITY OF

Green ville

South CaroThha

3 PHOTO REFERENCE

PHOTO CREDIT Georgianna Graham

DATE OF PHOTO 1/30/75

 $^{\text{NEGATIVE FILED}}\mathring{\text{S.}}\text{C.}$ Appalachian Council of Governments


4 IDENTIFICATION

DESCRIBE VIEW DIRECTION, ETC. IF DISTRICT, GIVE BUILDING NAME & STREET stone used for grinding corn

OTO NO 6 of

Loc. Slone used for granding com

648



UNITED STATES DEPARTMENT OF THE INTERIOR NATIONAL PARK SERVICE

NATIONAL REGISTER OF HISTORIC PLACES PROPERTY PHOTOGRAPH FORM

FOR NPS USE ONLY JAN 15 1976 RECEIVED MAY 28 1976 DATE ENTERED

SEE INSTRUCTIONS IN HOW TO COMPLETE NATIONAL REGISTER FORMS **TYPE ALL ENTRIES ENCLOSE WITH PHOTOGRAPH**

NAME

HISTORIC

AND/OR COMMON Gilreath's Mill

LOCATION

CITY, TOWN Greer X VICINITY OF

Green**v**ille

South Carolina

PHOTO REFERENCE

PHOTO CREDIT Georgianna Graham

DATE OF PHOTO 1/30/75

NEGATIVE FILED AT S.C. Appalachian Council of Governments

IDENTIFICATION

DESCRIBE VIEW, DIRECTION, ETC. IF DISTRICT. GIVE BUILDING NAME & STREET

Mill stone & surrounding works



UNITED STATES DEPARTMENT OF THE INTERIOR NATIONAL PARK SERVICE

NATIONAL REGISTER OF HISTORIC PLACES PROPERTY PHOTOGRAPH FORM

FOR NPS USE ONLY
RECEIVED JAN 1.5 1976

MAY 2.8 1976

SEE INSTRUCTIONS IN HOW TO COMPLETE NATIONAL REGISTER FORMS

TYPE ALL ENTRIES ENCLOSE WITH PHOTOGRAPH

1 NAME

HISTORIC

AND/OR COMMON
Gilreath's Mill

2 LOCATION

city, town X_vicinity of Greer

COUNTY Greenville

South Carolina

PHOTO REFERENCE

PHOTO CREDIT Georgianna Graham

DATE OF PHOTO 1/30/75

NEGATIVE FILED ATS.C. Appalachian Council of Governments

4 IDENTIFICATION

DESCRIBE VIEW, DIRECTION, ETC. IF DISTRICT. GIVE BUILDING NAME & STREET works under the corn mill directly under the stone

PHOTO NO 8 2) 8

Loc. Morks under the cornemile desertly under the stone W: works inder the com mile under the Stone (8