

WESTBROOK-BELL HOUSE/ (OLD MINE ROAD HISTORIC DISTRICT) Sandyston Township, N.J. Photograph by Wayne K. Bodle April, 1977 Negative at DWGNRA Headquarters Bushkill, Pennsylvania View from southeast Photograph # 1/2(C)

JUL 2.8 1980



Sussex & Warren CA.

Old Mine Road, general view, near Westbrook-Bell House OLD MINE ROAD HISTORIC DISTRICT Sandyston Township, N.J. Photograph by Wayne K. Bodle March, 1977 Negative at DWGNRA Headquarters Bushkill, Pennsylvania View from north, Photograph # 2/29

JUL 2 8 1980




ENNIS HOUSE/ OLD MINE ROAD HISTORIC DISTRICT, Sandyston Township, N.J. Photograph by Wayne K. Bodle February, 1977 Negative at DWGNRA Headquarters Bushkill, Pennsylvania JUL 28 1980 View from northwest Photograph # 3/(D)



ENNIS HOUSE/ OLD MINE ROAD HISTORIC DISTRICT Sandyston Township. N.J. Photograph by Wayne K. Bodle February, 1977 Negative at DWGNRA Headquarters Bushkill, Pennsylvania View from southwest Photograph # 4/(D) JUL 2 8 1980 Note: Intrusive modern additions

in foreground.



ANSON-JOHNSON HOUSE OLD MINE ROAD HISTORIC DISTRICT Sandyston Township, N.J. Photograph by Wayne K. Bodle March. 1977 Negative at DWGNRA Headquarters Bushkill, Pennsylvania View from southeast Photograph # 5/(E) DEC 3



Old Mine Road, general view/ OLD MINE ROAD HISTORIC DISTRICT) Sandyston Township, N.J. Photograph by Wayne K. Bodle March, 1977 Negative at DWGNRA Headquarters Bushkill, Pennsylvania View from north JUL 2 8 1980 Photograph # 6/29


DEC 3



DEPUE HOUSE/ Sussex & Waven CA OLD MINE ROAD HISTORIC DISTRICT Sandyston Township, N.J. Photograph by Wayne K. Bodle February, 1977 Negative at DWGNRA Headquarters Bushkill, Pennsylvania View from north Photograph # 7/(F) JUL 2 8 1980

Note: Intrusive additionsin rear.

DEC 3



DEC 3 1980

DEPUE HOUSE/ Sussex & Warren Co OLD MINE ROAD HISTORIC DISTRICT Sandyston Township, N.J. Photograph by Wayne K. Bodle February, 1977 Negative at DWGNRA Headquarters Bushkill, Pennsylvania View from east / JUL 2 8 1980 Photograph  $\# 8/_{29}$ 



Sussex & Uterren Co. INTRUSIVE SAND AND GRAVEL QUARRY/ OLD MINE ROAD HISTORIC DISTRICT Sandyston Township, N.J. Photograph by Wayne K. Bodle March. 1977 Negative at DWGNRA Headquarters Bushkill, Pennsylvania View from east Photograph # 9/(H) JUL 2 8 1980 DEC 3



Jussex & Warren CO Old Mine Road, general view. immediately north of Smith-Roe House/OLD MINE ROAD HISTORIC DISTRICT Sandyston Township, N.J. Photograph by Wayne K. Bodle JUL 2 8 1980 March, 1977 Negative at DWGNRA Headquarters Bushkill, Pennsylvania View from north Photograph # 10/29 DEC 3

198N



Sussex Allarien co

SMITH-ROE HOUSE/ OLD MINE ROAD HISTORIC DISTRICT Sandyston Township, N.J. Photograph by Wayne K. Bodle February, 1977 Negative at DWGNRA Headquarters Bushkill, Pennsylvania View from east Photograph # 11/(K)



YOUNG HOUSE / Susser + Warren Co,

OLD MINE ROAD HISTORIC DISTRICT Sandyston Township, N.J. Photograph by Wayne K. Bodle April, 1977 Negative at DWGNRA Headquarters Bushkill, Pennsylvania View from east Photograph # 12/(L) JUL 2 8 1980



Old Mine Road, general view, south of Young House/ OLD MINE) ROAD HISTORIC DISTRICT Sandyston Township, N.J. Photograph by Wayne K. Bodle March, 1977 Negative at DWGNRA Headquarters Bushkill, Pennsylvania View from south JUL 2 8 1980 Photograph # 13/29



Sussex & Warren CA

Old Mine Road, general view, approximately 3/4 miles north of Isaac Van Campen Inn/OLD MINE ROAD HISTORIC DISTRICT) Walpack Township, N.J. Photograph by Wayne K. Bodle March. 1977 Negative at DWGNRA Headquarters Bushkill, Pennsylvania View from south JUL 2 8 1980 Photograph # 14/29

ground

-

Note: Intrusive summer cabins at left of picture. NFC 3 1980



DEC 3 IS

Old Mine Road, general view, approximately 1/2 mile north of Isaac Van Campen Inn/OLD MINE ROAD HISTORIC DISTRICT ) Walpack Township, N.J. Photograph by Wayne K. Bodle JUL 2 8 1980 March, 1977 Negative at DWGNRA Headquarters Bushkill, Pennsylvania View from north Photograph # 15/29



Sussex Allarren Co.

FORT SHAPANACK RUINS/ OLD MINE ROAD HISTORIC DISTRICT) Walpack Township, N.J. Photograph by Wayne K. Bodle April, 1977 Negative at DWGNRA Headquarters Bushkill, Pennsylvania View from southwest Photograph # 16/29 JUL 2 8 1980



Jussex & Warren Co. Old Mine Road, general view, in front of Isaac Van Campen Inn/ OLD MINE ROAD HISTORIC DISTIRCT. Walpack Township, N.J. Photograph by Wayne K. Bodle Negative at DWGNRA Headquarters Bushkill, Pennsylvania View from North Photograph # 17/(N)March, 1977

DEC·3



Sussex Illarren co. ISAAC VAN CAMPEN INN/ OLD MINE ROAD HISTORIC DISTRICT Walpack Township, N.J. Photograph by Wayne K. Bodle February, 1977 Negative at DWGNRA Headquarters Bushkill, Pennsylvania View from west Photograph # 18/(N)



Sussex & Warren co. Old Mine Road, general view, approximately 14 miles south of Isaac Van Campen Inn, OLD MINE ROAD HISTORIC DISTRICT) Walpack Township, N.J. Photograph by Wayne K. Bodle March, 1977 Negative at DWGNRA Headquarters Bushkill, Pennsylvania View from north Photograph # 19/29

Note: cabin at upper left of picture, partially disguised by tree cover.

DEC 3 1980



Sussex & Warren Co

DEC 3

1986

Intrusive cabins, south of Isaac Van Campen Inn, along river OLD MINE ROAD HISTORIC DISTRICT Walpack Township, N.J. Photograph by Wayne K. Bodle March, 1977 Negative at DWGNRA Headquarters Bushkill, Pennsylvania View from north Photograph # 20/2 9



Sussex & Warren CO. ALBERT KNIGHT FARMHOUSE/OLD MINE ROAD HISTORIC DISTRICT Walpack Township, N.J. Photograph by Wayne K. Bodle March, 1977 Negative at DWGNRA Headquarters Bushkill, Pennsylvania View from West Photograph # 21/(P)

> JUL 2 8 1980 DEC 3 1980



Sussex & Warren Co.

ROSENKRANS HOUSE (FLATBROOKVILLE) OLD MINE ROAD HISTORIC DISTRICT Walpack Township, N.J. Photograph by Wayne K. Bodle April, 1977 Negative at DWGNRA Headquarters Bushkill, Pennsylvania View from south Photograph # 22/(S)

Note: not the same as the nearby Rosenkrans Ferry House, which is not pictured.

JUL 28 1980

DEC 3



Sussel & Warren CO. SALAMOVKA OLD MINE ROAD HISTORIC DISTRICT Walpack Township, N.J. Photograph by Wayne K. Bodle February, 1977 Negative at DWGNRA Headquarters Bushkill, Pennsylvania JUL 2 8 1980 View from west Photograph # 23/(T)DEC 3



GEORGE TRAUGER HOUSE/OLD MINE ROAD HISTORIC DISTRICT Millbrook, Pahaquarry Township, N.J. Photograph by Wayne K. Bodle April, 1977 Negative at DWGNRA Headquarters Bushkill, Pennsylvania JUL 2 8 1981 View from northeast Photograph # 24/(U1) UEC 3



E.L. GARRIS HOUSE/OLD MINE ROAD HISTORIC DISTRICT Pahaquarry Township, N.J. Photograph by Wayne K. Bodle April, 1977 Negative at DWCNRA Headquarters Bushkill, Pennsylvania View from southwest Photograph # 25 (U<sub>2</sub>)

DEC 3 1980



Sussex & Warren Co.

Old Mine Road, general view, on restricted access segment passing through Millbrook village/OLD MINE ROAD HISTORIC DISTRICT Pahaquarry Township, N.J. Photograph by Wayne K. Bodle March, 1977 Negative at DWGNRA Headquarters Bushkill, Pennsylvania View from south Photograph # 26 JUL 2 8 1980


Note: smaller white house in middle distance on left is the Sylvester Hill House  $(U_3)$ 



Sussex & Warren Cl.

DEC: 33 198

Masonry remains at PAHAQUARRY COPPER MINE RUINS/OLD MINE ROAD HISTORIC DISTRICT Pahaquarry Township, N.J. Photograph by Wayne K. Bodle March, 1977 Negative at DWGNRA Headquarters Bushkill, Pennsylvania View from northeast Photograph # 27,(X) JUL 2 8 1980



Sussex Warren CO.

Detail of a shaft opening at the PAHAQUARRY COPPER MINE RUINS/ OLD MINE ROAD HISTORIC DISTRICT Pahaquarry Township, N.J. Photograph by Wayne K. Bodle March, 1977 Negative at DWGNRA Headquarters Bushkill, Pennsylvania View from northeast Photograph # 28 (X) JUL 2 8 1980

DEC 3 1980



Sussex PWarren CO.

JUL 2 8 1980

SHOEMAKER'S UNION HOTEL (now COPPERMINE INN) OLD MINE ROAD HISTORIC DISTRICT Pahaquarry Township, N.J. Photograph by Wayne K. Bodle April, 1977 Negative at DWGNRA Headquarters Bushkill, Pennsylvania View from northeast Photograph # 29/(Y)

DEC 3