175

United States Department of the Interior National Park Service

National Register of Historic Places Registration Form

1. Name of Property
historic name Strode-Morrison-Tabler House and Farm
other names/site number
2. Location
street & number 1270 Jacobs Road not for publication N/A
city or town Hedgesville vicinity 🗸
state <u>West Virginia</u> code <u>WV</u> county <u>Berkeley</u> code <u>003</u> zip code <u>25427</u>
3. State/Federal Agency Certification
As the designated authority under the National Historic Preservation Act of 1986, as amended, I hereby certify that this nomination request for determination of eligibility meets the documentation standards for registering properties in the National Register of Historic Places and meets the procedural and professional requirements set forth in 36 CFR Part 60. In my opinion, the property meets does not meet the National Register Criteria. I recommend that this property be considered significant nationally statewide locally (See continuation sheet for additional comments.) State or Federal agency and bureau In my opinion, the property meets does not meet the National Register criteria. (See continuation sheet for additional comments.)
Signature of commenting official/Title Date
State or Federal agency and bureau
4. National Park Service Certification I hereby certify that this property is:
removed from the National Register
other (explain):

Strode-Morrison-Tabler Ho	ouse and Farm	Berkeley County, WV County and State			
Name of Property		County and	State		
5. Classification					
Ownership of Property (Check as many boxes as apply)	Category of Property (Check only one box)	Number of Resources within Property (Do not include previously-listed resources in the count)			
_X private public-local public-State public-Federal	_X building(s) district site structure object	Contributing Noncontributing 7 1 7	sites structures objects		
Name of related multiple pr (enter "N/A" if property is not part of N/A	a multiple property listing)	Number of contributing resource listed in the National Registence	er		
6. Function or Use					
Historic Functions (Enter categories from instructions) DOMESTIC/single dwellin	g	Current Functions (Enter categories from instructions) DOMESTIC/single dwelling			
DOMESTIC/secondary str	ucture	DOMESTIC/secondary structure			
AGRICULTURE/SUBSISTI	ENCE/agricultural field	AGRICULTURE/SUBSISTENCE/agricultural field			
AGRICULTURE/SUBSISTE	ENCE/storage	AGRICULTURE/SUBSISTENCE/storage			
AGRICULTURE/SUBSISTEN	CE/agricultural outbuilding	AGRICULTURE/SUBSISTENCE/a	ıgricultural outbuilding		
7. Description					
Architectural Classification (Enter categories from instructions) OTHER/hall-and-parlor		Materials (Enter categories from instructions) foundation_STONE/limestone			
		walls STONE/limestone; BRICE	K; ASBESTOS		
		roof METAL			

other STONE/limestone; WOOD; BRICK

Narrative Description

(Describe the historic and current condition of the property on one or more continuation sheets)

Refer to Continuation Sheets

Strode-Morrison-Tabler House and Farm Name of Property	Berkeley County, WV County and State			
8. Statement of Significance				
Applicable National Register Criteria (Mark "x" in one or more boxes for the criteria qualifying the property for National Register listing)	Areas of Significance (Enter categories from instructions)			
✓ A Property is associated with events that have made a significant contribution to the broad patterns of our history.	ARCHITECTURE AGRICULTURE EXPLORATION/SETTLEMENT			
B Property is associated with the lives of persons significant in our past.	Period of Significance c. 1752 -c. 1950			
✓ C Property embodies the distinctive characteristics of a type, period, or method of construction or represents the work of a master, or possesses high artistic values, or represents a significant and distinguishable entity whose components lack individual distinction.	Significant Dates c. 1752; c. 1830			
D Property has yielded, or is likely to yield, information important in prehistory or history.	Significant Person (Complete if Criterion B is marked above) N/A			
Criteria Considerations Mark "X" in all the boxes that apply.)	Cultural Affiliation			
Property is: A owned by a religious institution or used for religious purposes.	<u>N/A</u>			
B removed from its original location.	Architect/Builder Unknown			
C a birthplace or a grave.				
D a cemetery.				
E a reconstructed building, object, or structure.				
F a commemorative property.				
G less than 50 years of age or achieved significance within the past 50 years				
Narrative Statement of Significance (Explain the significance of the property on one or more con	tinuation sheets.)			
9. Major Bibliographical References				
Bibliography (Cite the books, articles, and other sources used in preparing this form on Previous documentation on file (NPS): preliminary determination of individual listing (36	one or more continuation sheets.) Primary location of additional data: State Historic Preservation Office Other state agency			
CFR 67) has been requested previously listed in the National Register	Officer state agency Federal agency			

Local government

Berkeley County Historic Landmarks Commission

University Other

Name of repository:

previously determined eligible by the National Register

designated a National Historic Landmark recorded by Historic American Buildings Survey

recorded by Historic American Engineering

Record # _____

io. Geogr	aphical	Data						
Acreage o	of Prope	rty <u>125 a</u>	acres			U. S. G. S	. Quad map:	Hedgesville, West Virginia
UTM Refe		references on a	continuation shee	t)				and Williamsport, MD-WV
1 2	Zone 18 18	Easting 252535 253216	Northing 4377842 4377507	3 4	Zone 18 18	Easting 253048 252164	Northing 4376811 4377162	
			N/A See o	ontin	uation sł	neet.		
Verbal Bo (See Con		Description on Sheet)						
Boundary (See Cont								
11. Form I	Prepare	d By						
name/title	David	L. Taylor,	Principal		·			
organizatio	on <u>Ta</u>	ylor & Tayl	or Associates,	Inc.			date <u>July</u>	, 2005
		9 Walnut St						314-849-4900
city or towi				*****			,	zip code15825
city of town	11 <u>_D10</u>	<u>okvine</u>				Sic	ite <u>FA</u>	zip code
Additiona	l Docum	nentation						
Submit the fo	ollowing ite	ems with the co	mpleted form:					
Continuat	ion She	ets						
			nute series) ind istricts and prop	,	•			us resources.
Photograp Repres		black and v	vhite photograp	ohs of	the pro	perty.		
Additiona (Check wit		HPO or FPO	for any addition	nal ite	ms)			
Property (the request of t	ne SHPO or FPO.)					
		& Phyllis S						
street & nu	umber	1270 Jacobs l	Road				telep	hone
city or tow	n Hed	gesville			_ state _	WV	zip cod	e <u>25427</u>

United States Department of the Interior National Park Service

National Register of Historic Places Continuation Sheet

Strode-Morrison-Tabler House and Farm Name of Property

Berkeley County, WV County/State

Section Number 7 Page 1

Location and Setting

The Strode-Morrison-Tabler House and Farm (Photos 1-18; Figs. 1-3) lies on a 125-acre tract in the Opequon District of Berkeley County, in West Virginia's rural Eastern Panhandle, approximately two miles northeast of the county seat of Martinsburg and one mile east of the unincorporated village of Bedington, northwest of the unincorporated village of Hedgesville and approximately one mile south of the Potomac River. The property stands at the end of Jacobs Road which runs eastward from Little Georgetown Road. The nominated property consists of a farmhouse, six adjacent contributing agricultural dependencies, and the contributing agricultural fields associated with the property at the close of the period of significance.

Description

Strode-Morrison-Tabler House

c. 1752 and after

1 contributing building

The Strode-Morrison-Tabler House is a farmhouse of brick, limestone, and wood construction. (Photos 1-11). It is a vernacular¹ building which began as a modest c. 1752 single-story, side-gable, two-bay cottage of rubble limestone (Photo 4) and underwent several additions, all within the period of significance. Judging from its appearance, a brick upper story was first added to the original house, soon to be joined by a three-bay c. 1830 limestone addition constructed against the north gable end of the stone and brick house. This limestone addition became the principal section of the house as it presently exists. Later still, likely in the late nineteenth century, a wood frame addition was built along the rear of the house (Photos 1-4), finished in German siding and including a basement, two full stories above and a double-gallery porch. It appears that the roof was raised in conjunction with this latest addition. But for the cladding of the German siding with asbestos shingles (likely dating to the 1930s), all of this construction occurred in the nineteenth century; by the late nineteenth century, the property assumed the overall appearance which it retains.

The Strode-Morrison-Tabler House is modestly detailed and lacks any formally-derived architectural ornament. The main entrance to the house is centered on the west elevation of the c.

¹The term, "vernacular," as applied here, follows the definition found on page 512 of Ward Bucher's **Dictionary of Building Preservation** (New York: John Wiley, 1996) and refers to "a building built without being designed by an architect or someone with similar formal training."

United States Department of the InteriorNational Park Service

National Register of Historic Places Continuation Sheet

<u>Strode-Morrison-Tabler House and Farm</u> Name of Property Berkeley County, WV County/State

Section Number 7 Page 2

1830 3-bay two-story stone section, incorporating a single wood door (Photo 1; Fig. 1). A historic photo (Fig. 1) shows the "ghost" of a front porch which once extended across this stone section; it is not extant. The corners of the three-bay stone section are trimmed with quoin-like stones considerably larger than the rubble used elsewhere in the construction of the house. The gable ends of the house exhibit partial returns of the cornice, somewhat derivative of the Greek Revival style, but more likely merely the result of vernacular building traditions in Berkeley County. Fenestration is flat-topped, with historic wood sash, generally two-over-two but with some six-over-six windows retained. A brick chimney serving the fireplace in the livingroom penetrates the front slope of the gable roof on the north elevation; the aforementioned historic view shows two other chimneys which were removed in the course of re-roofing the house. The east (rear) elevation includes a double-gallery porch, presently screened-in, and a modern wood deck projects outward away from the back porch (Photos 2, 3).

Interior

The interior of the house (Photos 5-11) is simple in its detailing. The earliest sections of the house--encompassing the original eighteenth-century limestone cottage and the brick upper stories-contain two rooms on each floor, while the larger c. 1830 limestone addition includes a room used as a livingroom/diningroom combination on the first story, with a large stone fireplace, and bedrooms above. The wood addition includes a sitting room and the kitchen on the first story and a bedroom and bathroom above, along with the double-gallery porch. The second story is accessed by an enclosed stair in the wood addition, suggesting that the earlier stair in the stone section was removed when the wood section was added. Walls are finished in plaster, except for portions of the sitting room and the second-floor hallway which retain exposed stone finishes. Floors are of wood, some clad in sheet vinyl and others exposed. Window trim and baseboards have simply-molded profiles, doors are of a conventional paneled form (Photo 10), and the window reveals on the stone section are considerably deeper than those on the wood addition. Woodwork finishes vary: some are painted, others are varnished and some are grained. The basement is unfinished throughout.

The following additional properties are associated with the Strode-Morrison-Tabler House and Farm, with numbers keyed to the site plan accompanying the nomination documents:

2. Shed c. 1950

1 contributing building

Tile and concrete block open-sided one-story garage/storage building, long and narrow in form, with

United States Department of the InteriorNational Park Service

National Register of Historic Places Continuation Sheet

<u>Strode-Morrison-Tabler House and Farm</u> Name of Property Berkeley County, WV County/State

Section Number 7 Page 3

a gable roof. It is located immediately north of the house.

3. Central aisle shed

c. 1920

1 contributing building

Two-story gable-roofed central-aisle shed of wood construction

4. Barn complex

c. 1752 and after

1 contributing building

Interconnected agricultural complex which includes a substantial timber frame-and-limestone bank barn set on a limestone foundation. The barn began as a considerably smaller limestone outbuilding, and portions of the limestone walls and gable end remain exposed. The barn was increased in size with a substantial timber frame addition. Appended to the barn are silos and a series of wood and concrete block additions, creating an irregular interconnected "footprint."

5. Garage

c. 1930

1 contributing building

Gable-end-oriented one-story wood garage located about fifty feet west of the house

6.Outbuilding

c. 1920

1 contributing building

Laterally-oriented gable-roofed shed

7. Outbuilding

c. 1920

1 contributing building

Wooden shed located approximately two hundred feet west of the house of indeterminate age and usage.

Agricultural fields

c. 1752 and after

1 contributing site

Agricultural fields, both fallow and in active production, which were historically associated with the subject property; also includes several stands of mature trees

United States Department of the Interior National Park Service

National Register of Historic Places Continuation Sheet

Strode-Morrison-Tabler House and Farm Berkeley County, WV

Section Number 8 Page 4

8. Significance

The Strode-Morrison-Tabler House and Farm is significant under National Register Criterion A for its reflection of *exploration/settlement* and early *agricultural* patterns in Berkeley County, West Virginia, and under Criterion C for *architecture*, as a mid-seventeenth-century Berkeley County vernacular stone farm house which was increased in size over many decades, with immediately adjacent agricultural dependencies. The period of significance of the property begins c. 1752 when it appears that the first part of the house was erected by Edward Strode, and ends c. 1950, the approximate date of the most recently-constructed historic building erected on the farm. The property retains integrity and mirrors the advance of the agricultural industry in the county and the physical expansion both of the house and of its associated dependencies.

The lands associated with the Strode-Morrison-Tabler House and Farm lay in the British colony of Virginia and first passed from royal ownership in 1734 when 360 acres were conveyed by King George to Morgan Bryan. Ten years later, Joseph Bryan acquired the property and later sold it to Edward Strode. It is thought that Edward Strode erected the first section of the house shortly after acquiring the land. In 1773 Edward Strode sold the property to Jeremiah Strode for £100. Jeremiah Strode amassed approximately 1,200 acres before his death c. 1785. In his will he conveyed the property to his children, along with cattle, equipment, and one slave. Lot 3 of his holdings included the nominated tract and contained 227¼ acres; it was bequeathed to his son and namesake. In 1801, William Morrison paid Jeremiah and Elizabeth Strode £1,030 for the 227-acre tract which they had inherited from the elder Jeremiah Strode.

William Morrison likely built the brick upper story onto the earliest part of the house–the small stone cottage–shortly after acquiring the property in 1801, and during his ownership also added the larger three-bay stone addition, along with the original stone barn. Morrison farmed the tract for more than thirty years. He died c. 1836 and in his will left his lands to his widow, to his sons Daniel B. and William, and daughter Hannah Chifley Morrison. Daniel Morrison remained on the home farm and in 1867, following his death, his executors, Thomas T. V. Quigley and A. F. Cramer, where charged with the disposal of his estate. For \$15,000 they sold "a certain tract of land, being the portion of the stone

²Berkeley County Will Book 1, page 377.

United States Department of the InteriorNational Park Service

National Register of Historic Places Continuation Sheet

Strode-Morrison-Tabler House and Farm Berkeley County, WV

Section Number 8 Page 5

house farm lying south of the Scrabble and Lick Road containing 295 acres." The buyer was Levi Tabler, in whose family the property would remain until 1920.

Levi and Ruth Tabler reared their family in the house and likely added the wood section and double-gallery porch as their family grew. They became parents of sons George W., J. Calvin, and Elijah Tabler and daughter Ann, who eventually wed George Lemaster. Elijah Tabler acquired his siblings' interest in the stone house and farm; his widowed mother was permitted to live in the brick portion of the house, described as containing four rooms and a kitchen.⁴

In 1920, the farm passed out of the Tabler family when it was acquired first by John W. Jacobs (for whom Jacobs Road is named) and shortly thereafter by H. H. Emmert. Emmert lost the farm during the Depression and in 1944 it was acquired by Howard Sperow, whose son owned the property at the time of preparation of the nomination materials.

With respect to Criterion A, the Strode-Morrison-Tabler House and Farm is significant as the reflection of the exploration and initial settlement of this portion of Berkeley County, Virginia, as the massive holdings of Lord Fairfax were being partitioned and sold off. The property also represents the agricultural patterns in Berkeley County beginning with the middle decades of the eighteenth century and continuing for two centuries thereafter. The farm was apparently run as a subsistence farm, supplying the needs of the immediate family. The farm produced crops--fodder for animals as well as food for the family--and also served as grazing lands for the farm animals upon which the families depended both for sustenance and as beasts of burden. The house, growing as it did from a modest cottage to a far more substantial farmhouse, illustrates the growth of prosperity of a series of Berkeley County farming families. This growth is also apparent in the main barn, which began as a relatively small limestone dependency and underwent several major additions as the agricultural economy matured.

The property's Criterion C significance is supported by its presence as a mid-eighteenth-century stone dwelling, characteristic of the earliest vernacular building traditions of the Berkeley County section of West Virginia's eastern Panhandle. In addition, the barn, as it originally existed, typified the

³Berkeley County Deed Book 63, Page 538.

⁴Berkeley County Deed Book 78, Page 281.

United States Department of the InteriorNational Park Service

National Register of Historic Places Continuation Sheet

Strode-Morrison-Tabler House and Farm Berkeley County, WV

Section Number 8 Page 6

small-scale agricultural dependencies which were erected by Berkeley County pioneer farmers. As it presently exists, is characteristic of the type of bank barns which were being erected throughout the county during the nineteenth century.

United States Department of the Interior

National Park Service

National Register of Historic Places Continuation Sheet

Section Number 9 Page 7

Strode-Morrison-Tabler House and Farm Berkeley County, WV

9. Major Bibliographical References

BIBLIOGRAPHY

Berkeley County Public Records, Berkeley County Court House, Martinsburg, West Virginia.

Kearfott, J. Baker. "Berkeley County, West Virginia." [map] Martinsburg, 1894.

Kearfott, Jonathan P. "Map of Berkeley County, Virginia." [Martinsburg], 1847.

McMurtry, David C., D. Ed., et al. "In Search of the Strode Orphans."

Varle, Charles. "Map of Frederick, Berkeley, & Jefferson Counties Situated in the State of Virginia." Philadelphia: Benjamin Jones, 1809.

West Virginia Historic Property Inventory Forms, 1973-2001. Collection of the Berkeley County Historical Society, Martinsburg, West Virginia.

Wood, Don C. "William Morrison House," unpublished manuscript in the collection of the Berkeley County Historical Society, Martinsburg, West Virginia.

United States Department of the Interior National Park Service

National Register of Historic Places Continuation Sheet

Strode-Morrison-Tabler House and Farm Berkeley County, WV

Section Number 10 Page 8

10. Geographical Data

VERBAL BOUNDARY DESCRIPTION

Being that 125.12-acre tract depicted as Parcel Number 12 on Opequon District Map 4 of the Tax Assessment Maps for Berkeley County, West Virginia, as filed at the Berkeley County Court House, Martinsburg, West Virginia. This tract is described in Berkeley County Deed Book 528, Pages 23-25.

JUSTIFICATION

The boundaries of this nomination consist of the Strode-Morrison-Tabler house, its associated agricultural and domestic dependencies, and the agricultural fields associated with the property at the close of the period of significance.

United States Department of the InteriorNational Park Service

National Register of Historic Places Continuation Sheet

Strode-Morrison-Tabler House and Farm Berkeley County, WV

Section Number Photo Log Page 9

PHOTOGRAPH LOG

All Photographs:

Strode-Morrison-Tabler House and Farm

Berkeley County, West Virginia Photographer: David L. Taylor

Date: 2005

Negatives filed at: West Virginia SHPO

Charleston, West Virginia

- 1. NW perspective of house, looking SE, showing c. 1830 stone section as well as late nineteenth-century wood addition, fenestration, roof form, etc.
- 2. NE perspective, looking SW and showing rear addition and deck
- 3. E elevation, showing wood addition, double-gallery porch, and deck
- 4. SW perspective, looking NE,. Showing original c. 1752 stone section, brick and wood additions, fenestration, etc.
- 5. Interior, livingroom, looking N toward fireplace and showing overall character, finishes, volume, etc.
- 6. Interior, livingroom, looking S with main door on right
- 7. Interior, wood addition, looking S and showing enclosed stair to second story, typical finishes, doors, etc.
- 8. Interior, wood addition, looking N from stair, showing exposed stone wall on left and door into kitchen in background
- 9. Interior, second story, hall, looking N and showing exposed stone wall on left and door to bathroom on right, bedroom in background

United States Department of the InteriorNational Park Service

Open-sided frame shed E of house, looking E

18.

National Register of Historic Places Continuation Sheet

Strode-Morrison-Tabler House and Farm Berkeley County, WV

Section Number Photo Log Page 10

10. Interior, detail of door on second story, showing characteristic form and finishes Interior, second story, bedroom in brick addition, typical view 11. 12. View of barns and their relationship to house, looking S across agricultural fields View of large barn and silos, looking N and showing central-aisle shed on the left 13. 14. View of large barn, looking S, with original limestone section at left end of barn 15. Open-sided garage, looking NE 16. View of garage and concrete block storage building E of house, looking SE 17. Concrete block storage building E of house, looking E

United States Department of the Interior National Park Service

National Register of Historic Places Continuation Sheet

Section Number Illustrations Page 11

Strode-Morrison-Tabler House and Farm Berkeley County, WV



Fig. 1 This undated photo shows the facade (W elevation) of the house associated with the nominated property, with the "ghost" of the front porch clearly visible.

Strode-Morrison-Tabler House and Farm

United States Department of the Interior National Park Service

National Register of Historic Places Continuation Sheet

Section Number Illustrations Page 12

This undated photo illustrates the SW perspective of the subject property. The

Fig. 2 This undated photo illustrates the SW perspective of the subject property. The pedimental windows of the original stone house appear mid-way up the gable end.

United States Department of the Interior National Park Service

National Register of Historic Places Continuation Sheet

Strode-Morrison-Tabler House and Farm Berkeley County, WV

Section Number Illustrations Page 13




Fig. 3 This c. 1950 photo shows the concrete block open-sided shed) apparently under construction, judging from the sky visible through the window in the pediment of the gable.

United States Department of the InteriorNational Park Service

National Register of Historic Places Continuation Sheet

Strode-Morrison-Tabler House and Farm Berkeley County, WV

Section Number Illustrations Page 14

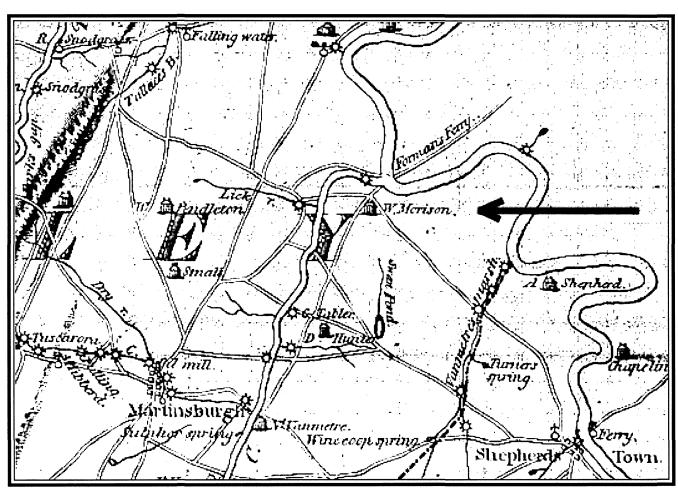


Fig. 4 Charles Varle's 1809 3-county map shows the subject property, indicated by the superimposed arrow, as being under the ownership of William Morrison.

United States Department of the Interior

National Park Service

National Register of Historic Places Continuation Sheet

Strode-Morrison-Tabler House and Farm Berkeley County, WV

Section Number Illustrations Page 15

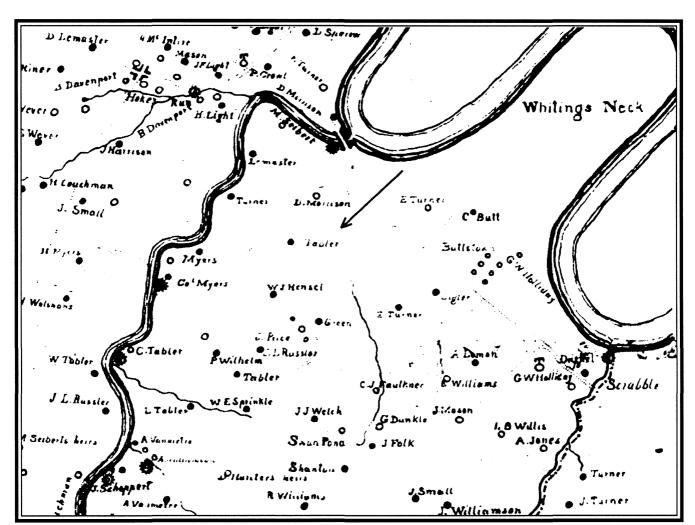


Fig. 5 By 1847, when Jonathan Kearfott produced a new map of Berkeley County, the subject property, sown by the superimposed arrow, was in the ownership of the Tabler family.

United States Department of the InteriorNational Park Service

National Dogistar of Historia Place

National Register of Historic Places Continuation Sheet

Section Number Illustrations Page 16

Strode-Morrison-Tabler House and Farm Berkeley County, WV

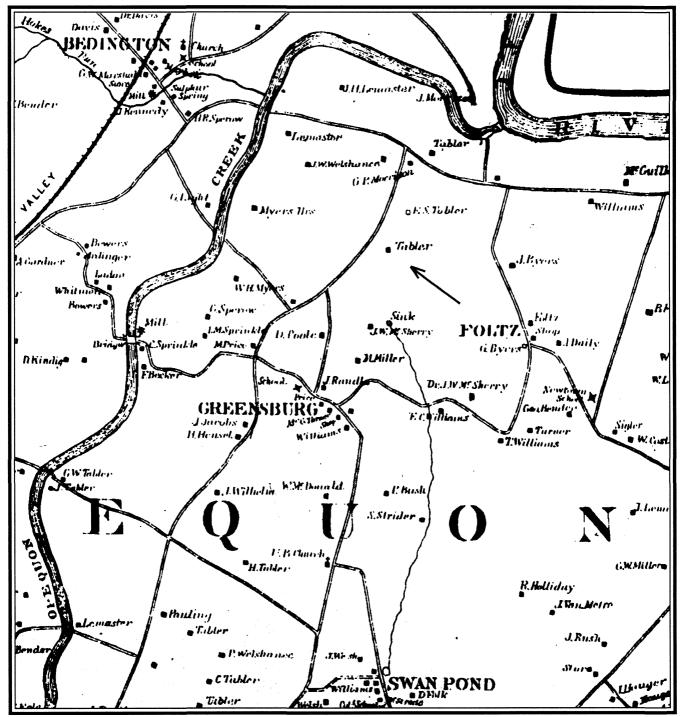
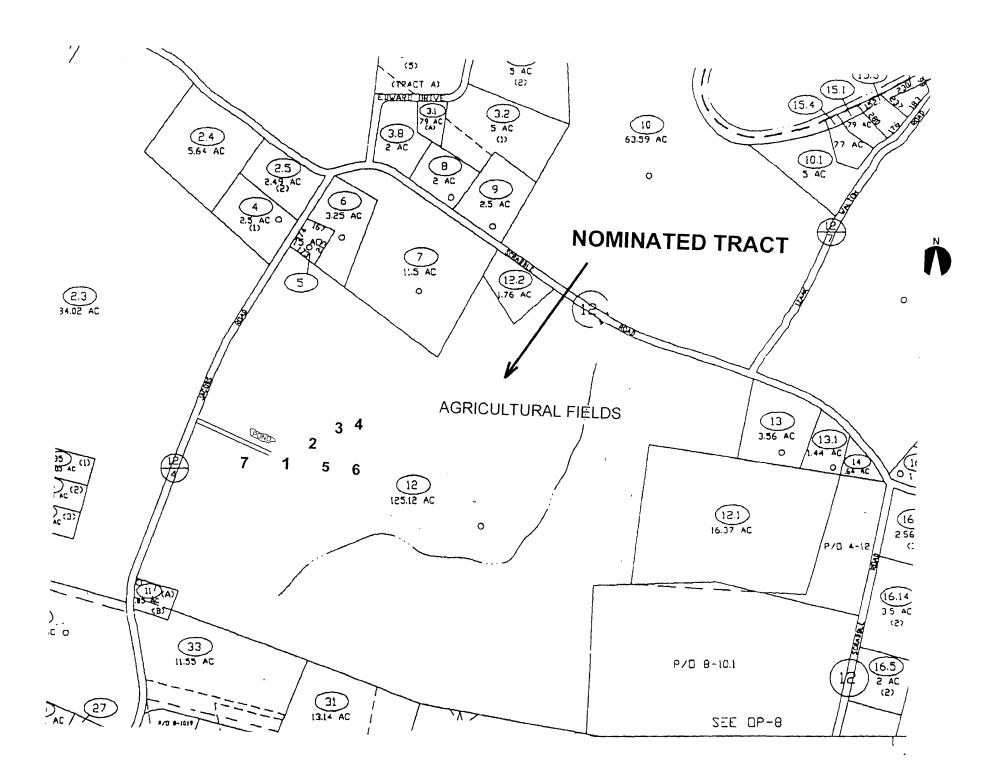


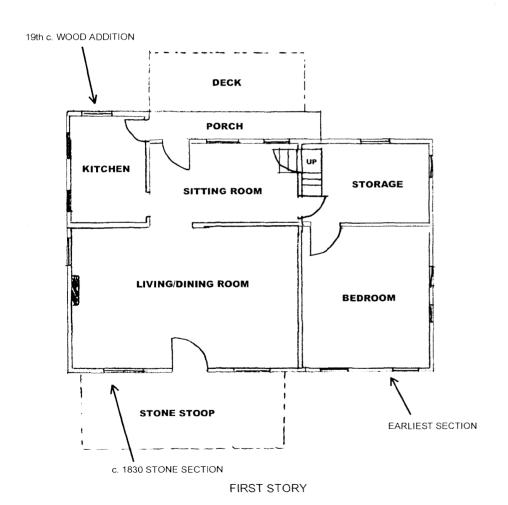
Fig. 6 The 1894 map of Berkeley County by J. Baker Kearfott, shows the property still in the hands of the Tabler family.

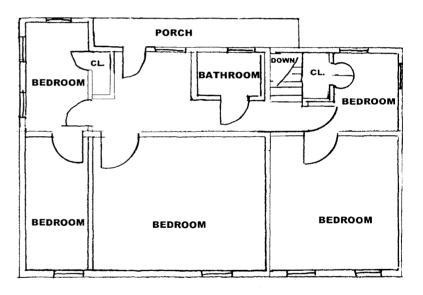


STRODE-MORRISON-TABLER HOUSE & FARM Berkeley County, West Virginia

Scale: 1" = c. 10'

FLOOR PLAN OF HOUSE





SECOND STORY

STRODE-MORRISON-TABLER HOUSE & FARM

Berkeley County, West Virginia

Tract Sketch Plan

Legend:

	•
1	house
1	HOUSE

- tile shed 2
- central-aisle shed
- barn complex

- garage outbuilding outbuilding
- agricultural fields