


1. Bunk House and Mess Hall, NPS Bldg #16. Looking northwest from parking terraces. (Significant)

The Caverns Historic District Carlsbad vicinity, New Mexico

Betsy Swanson 825 Calle Mejia #1223 Santa Fe, N.M. 87501



1. Bunk House and Mess Hall, NPS Bldg #16. West side, rough-cut limestone walls, steel casement windows, halved log lintels. (Sig.)

The Caverns Historic District Carlsbad vicinity, New Mexico Betsy Swanson

825 Calle Mejia #1223 Santa Fe. New Mexico 87501



1. Bunk House and Mess Hall, NPS Bldg #16. Interior of Unit Manager's Office with New Mexican Colonial Style furnishings made for building. (Significant)

The Caverns Historic District Carlsbad vicinity, New Mexico

Betsy Swanson 825 Calle Mejia #1223 Santa Fe, N.M. 87501



1. Bunk House and Mess Hall, NPS Bldg #16. Interior of lobby showing limestone fireplace, beamed, herring bone pattern ceiling. (Significant)

The Caverns Historic District Carlsbad vicinity, New Mexico

Betsy Swanson 825 Calle Mejia #1223 Santa Fe, N.M. 87501



2. Employee Residence, NPS Bldg #6.
(Significant)

Looking N.

The Caverns Historic District Carlsbad vicinity, New Mexico

Betsy Swanson 825 Calle Mejia #1223 Santa Fe, N.M. 87501



2. Employee Residence, NPS Bldg #6.

West side showing random rubble limestone masonry, "broken" masonry at roofline, wooden window with halved log lintel. (Significant

The Caverns Historic District Carlsbad vicinity, New Mexico

Betsy Swanson 825 Calle Mejia #1223 Santa Fe, N.M. 87501



Front entrance, S facade. (Sig.)

The Caverns Historic District Carlsbad vicinity, New Mexico Betsy Swanson 825 Calle Mejia #1223 Santa Fe. N.M. 87501



3. Employee Residence, NPS Bldg #7.
Looking NNW. (Significant)

The Caverns Historic District Carlsbad vicinity, New Mexico Betsy Swanson 825 Calle Mejia #1223 Santa Fe, N.M. 87501 December 1985



4. Employee Residence, NPS Bldg #8. Looking N. (Significant)

The Caverns Historic District Carlsbad vicinity, New Mexico Betsy Swanson 825 Calle Mejia #1223 Santa Fe. N.M. 87501 December 1985



5. Employee Residence. NPS Bldg #9, foreground (Significant).

9. Multiple Dwelling Unit #1, NPS Bldg #25 A,B,C, center, left. (Significant).

10. Multiple Dwelling Unit #2, NPS Bldg #28 A,B,C, center, right. (Significant).

In immediate foreground is service road (Significant).

In background are newer dwelling units not part of district.

Looking NE with telephoto lens from observation deck of Visitor Center.


The Caverns Historic District Carlsbad vicinity, New Mexico

Betsy Swanson 825 Calle Mejia #1223 Santa Fe, N.M. 87501



5. Employee Residence, NPS Bldg #9.
Looking NW. (Significant)
The Caverns Historic District
Carlsbad vicinity, New Mexico

Carlsbad vicinity, New Betsy Swanson 825 Calle Mejia #1223 Santa Fe, N.M. 87501 December 1985



6. Employee Residence, NPS Bldg #13
A & B (at right). (Significant)
4. Employee Residence, NPS Bldg #8
(at left). (Significant)

Looking NW.

The Caverns Historic District Carlsbad vicinity, New Mexico

Betsy Swanson 825 Calle Mejia #1223 Santa Fe, N.M. 87501



Employee Residence, NPS Bldg #13 A & B. Looking NNW. (Significant) The Caverns Historic District. Carlsbad vicinity, New Mexico

Betsy Swanson 825 Calle Mejia #1223 Santa Fe. N.M. 87501

December 1985.



- 7. Employee Residence Duplex, NPS Bldg #15. (at left) (Sig.)
 - 2. Employee Residence, NPS Bldg #6. (center foreground) (Significant)
 - 6. Employee Residence, NPS Bldg #13
 A & B. (center background) (Sig.)
 - 4. Employee Residence, NPS Bldg #8. (at right) (Significant)
 Looking NE

The Caverns Historic District Carlsbad vicinity, New Mexico

Betsy Swanson 825 Calle Mejia #1223 Santa Fe, N.M. 87501



9. Multiple Dwelling Unit #1, NPS
Bldg #25 (foreground) (Significant)
10. Multiple Dwelling Unit #2, NPS
Bldg #28 (background) (Significant)

Looking NE along rock bordered path in front of buildings, showing stone wall terrace.

The Caverns Historic District Carlsbad vicinity, New Mexico

Betsy Swanson 825 Calle Mejia #1223 Santa Fe, N.M. 87501

December 1985

Res. 25 /60 (vies # E along from \$ 25 + 28



9. Multiple Dwelling Unit #1, NPS Bldg #25, Unit A. Looking NE. (Significant)

The Caverns Historic District Carlsbad vicinity, New Mexico

Betsy Swanson 825 Calle Mejia #1223 Santa Fe, N.M. 87501 December 1985



9. Multiple Dwelling Unit #1, NPS
Bldg #25 A,B,C. (right) (Significant
10.Multiple Dwelling Unit #2, NPS
Bldg #28 A,B,C. (left) (Significant)
Rear view from service road, looking
SE.

The Caverns Historic District Carlsbad vicinity, New Mexico

Betsy Swanson 825 Calle Mejia #1223 Santa Fe, N.M. 87501



10. Multiple Dwelling Unit #2, NPS Bldg #28, Unit C. Looking NW. (Significant)
The Caverns Historic District

Carlsbad vininity, New Mexico
Betsy Swanson
825 Calle Mejia #1223
Santa Fe. N.M. 87501



10. Multiple Dwelling Unit #2, NPS Bldg #28 A, B & C. Looking N. (Significant)

The Caverns Historic District Carlsbad vicinity, New Mexico

Betsy Swanson 825 Calle Mejia #1223 Santa Fe, N.M. 87501 December 1985



10. Multiple Dwelling Unit #2, NPS Bldg #28, Unit C. (Significant)

Interior wrought-iron light fixthre.

The Caverns Historic District Carlsbad vicinity, New Mexico

Betsy Swanson 825 Calle Mejia #1223 Santa Fe, N.M. 87501




10. Multiple Dwelling Unit #2, NPS Bldg #28, Unit B. (Significant)

Exterior wrought-iron light fixture.

The Caverns Historic District Carlsbad vicinity, New Mexico

Betsy Swanson 825 Calle Mejia #1223 Santa Fe, N.M. 87501




10. Multiple Dwelling Unit #2, NPS Bldg #28, Unit C. (Significant)

Interior wrought-iron light fixture, <u>vigas</u> and herringbone pattern boards of livingroom ceiling.

The Caverns Historic District Carlsbad vicinity, New Mexico

Betsy Swanson 825 Calle Mejia #1223 Santa Fe, N.M. 87501



10. Multiple Dwelling Unit #2, NPS Bldg #28, Unit B. (Significant)

Door under <u>portal</u>, showing pedimented lintel, <u>vigas</u> in ceiling, wrought-iron light fixture.

The Caverns Historic District Carlsbad vicinity, New Mexico

Betsy Swanson 825 Calle Mejia #1223 Santa Fe, N.M. 87501



11. Power House, NPS Bldg \$10.
Front, looking SW. (Significant)
The Caverns Historic District
Carlsbad vicinity, New Mexico

Betsy Swanson 825 Calle Mejia #1223 Santa Fe, N.M. 87501





Top: front, looking SE. Bottom: rear, looking NW. Photos: 1953.

The Caverns Historic District Carlsbad vicinity, New Mexico Photo files, Carlsbad Caverns National Park Headquarters, Carlsbad, New Mexico



11. Power House, NPS Bldg #10.
Rear, looking NE. (Significant)
The Caverns Historic District
Carlsbad vicinity, New Mexico

Betsy Swanson 825 Calle Mejia #1223 Santa Fe, N.M. 87501



12. Warehouse, NPS Bldg #26.
Looking NE. (Significant)

Caverns Historic District Carlsbad vicinity, New Mexico

Betsy Swanson 825 Calle Mejia #1223 Santa Fe, N.M. 87501 December 1985



12. Warehouse, NPS Bldg #26 (Significant), showing shed (17) (Supporting) at rear. Looking SE.

Caverns Historic District Carlsbad vicinity, New Mexico

Betsy Swanson 825 Calle Mejia #1223 Santa Fe, N.M. 87501

March, 1988



13. Garage, NPS Bldg #27.

The Caverns Historic District Carlsbad vicinity, New Mexico

Looking NE. (Significant)

Betsy Swanson 825 Calle Mejia #1223_

Santa Fe, N.M. 87501 December 1985




- 14. Utility Building, NPS Bldg #41. (left) (Supporting)
- 11. Power House, NPS Bldg #10.
 (right) (Significant)

Looking SW.


The Caverns Historic District Carlsbad vicinity, New Mexico

Betsy Swanson 825 Calle Mejia #1223 Santa Fe, N.M. 87501



15. Paint Shop and Flamables Storage Building, NPS Bldg #42. (Supporting) Looking NW.

The Caverns Historic District Carlsbad Vicinity, New Mexico Betsy Swanson 825 Calle Mejia #1223 Santa Fe, N.M. 87501 December 1985



16. Bat Flight Amphitheater Comfort Station, NPS Bldg #62. (Supporting) Looking N. from parking terraces. On hillside directly above is (2) Employee Residence, NPS Bldg #6. (Significant)

The Caverns Historic District Carlsbad vicinity, New Mexico

Betsy Swanson 825 Calle Mejia #1223 Santa Fe, N.M. 87501



17. Shed. (Supporting) Looking W.
Behind shed is (12) Warehouse,
NPS Bldg #26, rear (Significant).

The Caverns Historic District Carlsbad vicinity, New Mexico


Betsy Swanson 825 Calle Mejia #1223 Santa Fe, N.M. 87501

March, 1988



The Caverns Historic District Carlsbad Vicinity, New Mexico

Looking E down Bat Cave Draw at buildings on slope of draw and parking terraces. (Significant) Betsy Swanson 825 Calle Mejia #1223 Santa Fe, N.M. 87501 June 1986



Switchback trail (Significant), amphitheater, left, (Supporting), and limestone residences on hill (Significant).

Looking NW.

The Caverns Historic District Carlsbad vicinity, New Mexico

Betsy Swanson 825 Calle Mejia #1223 Santa Fe, N.M. 87501



Switchback trail into the natural cave entrance, looking down from rim of roof of cave, showing limestone retaining walls (Significant).

The Caverns Historic District Carlsbad vicinity, New Mexico

Betsy Swanson 825 Calle Mejia #1223 Santa Fe, N.M. 87501



Switchback trail into the natural cave entrance, looking down from rim of roof of cave, showing limestone retaining walls (Significant)

The Caverns Historic District

The Caverns Historic District Carlsbad vicinity, New Mexico Betsy Swanson 825 Calle Mejia #1223 Santa Fe, New Mexico 87501



Switchback trail (Significant), amphitheater, left, (Supporting), and buildings on hill (Significant).

Looking NW.

The Caverns Historic District Carlsbad vicinity, New Mexico Betsy Swanson

825 Calle Mejia #1223 Santa Fe, N.M. 87501 June 1986



Footpaths on north slope of Bat Cave Draw, showing rock borders and asphalted limestone pebble surfaces. In center is parking lot. On opposite slope is footpath to Elevator Bldg (now Visitor Center). At right is (1) Bunk House and Mess Hall, NPS Bldg #16, east end which is an earlier random rubble guide's residence incorporated into the bldg.

(All are Significant)

Looking S.

The Caverns Historic District Carlsbad vicinity, New Mexico

Betsy Swanson 825 Calle Mejia #1223 Santa Fe. N.M. 87501 June 1986



Cactus gardens. (Significant)
Looking W.

The Caverns Historic District. Carlsbad vicinity, New Mexico Betsy Swanson 825 Calle Mejia #1223 Santa Fe, N.M. 87501 June 1986



Foot bridge over Bat Cave Draw, showing masonry abutments. (Significant) In background is Nature Trail (Supporting).

Looking SE.

The Caverns Historic District Carlsbad vicinity, New Mexico

Betsy Swanson 825 Calle Mejia #1223 Santa Fe, N.M. 87501



View looking NE from observation deck of Visitor Center showing buildings and parking terraces (Significant).

Betsy Swanson 825 Calle Mejia #1223 Santa Fe, N.M. 87501 December 1985



Amphitheater. (Supporting)
Looking E. into cave entrance.

The Caverns Historic District Carlsbad vicinity, New Mexico

Betsy Swanson 825 Calle Mejia #1223 Santa Fe, N.M. 87501



View looking NE from Elevator Bldg, in mid-1930s, showing all of original limestone building and parking terrace. (Significant)

Photo files, Carlsbad Caverns National Park Headquarters, Carlsbad, New Mexico.



The Caverns Historic District Carlsbad vicinity, New Mexico Looking NE at center of district with telephoto lens from observation deck of Visitor Center, showing (1) Bunk House and Mess Hall in foreground; (2)(3)(4)(6)(7)(8) Employee Residences; (11) Power House; (All Significant); (14) Utility Building (Supporting).

Parking terrace in foreground (Significant). Service road between buildings (Significant). Betsy Swanson 825 Calle Mejia #1223 Santa Fe. N.M. 87501

December 1985



Looking NE at center of district with ellephoto lens from observation deck of Visitor Center.

Betsy Swanson 825 Calle Mejia #1223 Santa Fe, N.M. 87501 December 1985



Looking NE from Visitor Center toward buildings, parking terrace and cave entrance.

Betsy Swanson
825 Calle Mejia #1223
Santa Fe, N.M. 87501
December 1985




Utility Court.
Looking E.

Caverns Historic District Carlsbad vicinity, New Mexico

Betsy Swanson 825 Calle Mejia #1223 Santa Fe, N.M. 87501

December 1985



Parking terrace, showing limestone retaining walls, and building on slope of draw. Looking N. (Sig.)

The Caverns Historic District Carlsbad vicinity, New Mexcio

Betsy Swanson 825 Calle Mejia #1223 Santa Fe, N.M. 87501 December 1985

View looking NE from Elevator Bldg, in mid-1940s, showing adobe buildings added to setting or earlier rock buildings and parking terrace. (Significant)
Photo files, Carlsbad Caverns National Park Headqters, Carlsbad, N.M.