NPS Form 10-900 (Rev. 8-86)

United States Department of the Interior National Park Service



NATIONAL REGISTER

National Register of Historic Places Registration Form

This form is for use in nominating or requesting determinations of eligibility for individual properties or districts. See instructions in *Guidelines* for Completing National Register Forms (National Register Bulletin 16). Complete each item by marking "x" in the appropriate box or by entering the requested information. If an item does not apply to the property being documented, enter "N/A" for "not applicable." For functions, styles, materials, and areas of significance, enter only the categories and subcategories listed in the instructions. For additional space use continuation sheets (Form 10-900a). Type all entries.

1. Nam	e of Property						
historic r	name	Mil]	l Rock S	chool_			
other na	mes/site number	Dist	rict No				
2. Loca	ation						
street &	number	West	side o	f county	road (53	Ave)	not for publication
city, tow	n	Bald					X vicinity
state	Iowa	code	IA	county	Jackson	code 0	97 zip code 52207
			······································				
3. Clas	sification						
-	nip of Property		Category of	of Property		Number of Res	ources within Property
priva			■ building			Contributing	Noncontributing
X publi			district	•		1	buildings
	ic-State		site		•		sites
	c-State ic-Federal		structu	**			structures
	C-Federal		==	16			
			object			1	objects
						1	Total
	f related multiple prope			a			ributing resources previously
Limes	tone Architectu	re or .	Jackson	<u>C</u> ounty,	Iowa	listed in the Na	tional Register <u>0</u>
4. Stat	e/Federal Agency (Certificat	ion				
T			ht.4* 11	litta i i i i i i i i i i i i i i i i i i			
							d, I hereby certify that this
							or registering properties in the
							set forth in 36 CFR Part 60.
In my	opinion, the property	meets	s ∟_does r	not meet the	National Regi	ster criteria. 📖 See	continuation sheet.
	Janet	<u></u>					6/10/92
	ture of certifying official						Date /
St	tate Historical	Societ	y of Iov	√a			
State	or Federal agency and b	ureau					
			<u> </u>				
In my	opinion, the property	meets	s Li does r	not meet the	National Regi	ster criteria. 📖 See	continuation sheet.
				· · · · · · · · · · · · · · · · · · ·			
Signa	ture of commenting or ot	her official					Date
							
State	or Federal agency and b	ureau					
F N-4	lamal David Comdon (2 - Aldi					
	ional Park Service (tion				
i, hereb	y, certify that this prop	erty is:		6		Intered	in the
	red in the National Re	gister.	_	Celar	\mathcal{A}_{\cdot}	Vationa	Registe /2//67
s	See continuation sheet.		(2	Velor	uf fyl	u	1/24/96
dete	rmined eligible for the	National	•		0		
	ister. See continuatio						
	rmined not eligible for						
	onal Register.						
	g.o.o					· · · · · · · · · · · · · · · · · · ·	
Tremo	oved from the National	Register					
	r, (explain:)						
	· / /20/2000//						
-		······································			Signature of th	ne Keener	Date of Action

6. Function or Use		
Historic Functions (enter categories from instructions)	Current Fund	ctions (enter categories from Instructions)
EDUCATION/School	SOCIA	L/Meeting Hall
7. Description		
Architectural Classification (enter categories from instructions)	Materials (ei	nter categories from instructions)
	foundation _	Limestone
Mid-19th Century	walls	Limestone
Vernacular		
	roof	Composition Shingles
	other	Wood Frame
		

Describe present and historic physical appearance.

This single story gable roof limestone school building from 1869 is rectangular in shape, measuring 28'2" x 36'4" with a wood frame addition of undetermined date on the front measuring 14' x 28'2". Two entrance doors are located on the east gable end (presently obscured on the exterior by the addition). This use of two doors is unusual in the rural schools of Jackson County. The north and south side elevations feature four windows each. These are presently covered by wooden shutters, but the original 6/6 double hung sash is in place. The three windows originally in the west (rear) elevation have been blocked in, apparently by 1910. A single brick chimney is located at the west end of the building. The stonework consists of cut stone blocks of varying size, ranging from 3-5" in height and from 12-15" long, laid in courses. Only the sills and lintels are of dressed stone. A small name/date stone is located in the east gable

Dis. No.8 A.D. 1869

The school is located at the south end of what was once the main street in Mill Rock, and is surrounded by large shade trees. Abandoned as a school in the first quarter of this century, the building is now under the ownership of the County Conservation Board. It has continued to be a center of communuity activity. Most recently is has been the scene of Saturday night dances, neighborhood Halloween parties for children, the Firemen's breakfast, and the County Conservation Board holds their meetings in the school several times a year. The Board is considering removal of the frame addition on the front as part of their continuing preservation efforts.

8. Statement of Significance		
Certifying official has considered the significance of this property in nationally states		
Applicable National Register Criteria A B C D		
Criteria Considerations (Exceptions)	□E □F □G	
Areas of Significance (enter categories from instructions)	Period of Significance	Significant Dates
Architecture	1869	1869
	Cultural Affiliation N.A.	
Significant Person N.A.	Architect/Builder Abner Hunt & P.A. Downer	

State significance of property, and justify criteria, criteria considerations, and areas and periods of significance noted above.

The Mill Rock School (1869) is significant under Criterion C as a good example of the use of the abundant local limestone for a variety of building types in mid-19th century Jackson County.

This is one of 217 examples of limestone architecture recorded in Jackson County, and is one of only twelve extant stone school buildings. Records show that in 1875 there were 147 school houses in the county. Of these, 102 were constructed of wood, thirteen were of brick, eleven were log, and twenty-one were stone. All of the remaining limestone schools are single story rectangles, with a gable roof, and entrance on the gable end. The size of stone varies from building to building, as does the masonry technique. It appears that the buildings were probably constructed by area stone masons rather than a single mason being responsible for all. Mill Rock is unusual because the builders have been identified: Abner Hunt and P.A. Downer. The fact that neither man is listed as a stone mason in either the 1860 or 1870 census means only that they probably made their living in another activity.

Mill Rock was the first town established in Monmouth Township (1854). The location on Bear Creek and the building of a grist mill were indications that the town would grow. However, when the Midland Railroad was built between Maquoketa and Anamosa in 1872, it ran half a mile to the north. The town of Baldwin was established, while Mill Rock declined. By the 1890s only a few houses and the stone schoolhouse remained.

Limestone buildings and structures were found in all eighteen townships of Jackson County, but the majority are located in the northeast corner, Tete des Morts and Bellevue townships. To the south and west the examples are far less numerous. Of the eight sites identified in Monmouth township, three are being nominated: Mill Rock School; Mrs. M. Sieben House; and the Henry Lubben House, Springhouse and Smokehouse.

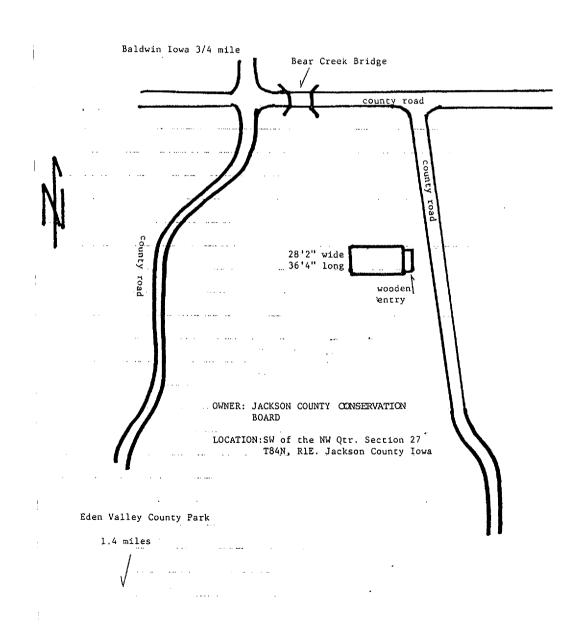
1	See	 	 	

A.T. Andreas Illustrated Historical Atlas o	f the State of Torre 1975
p 443.	i the State of lowa, 1875,
Atlas & Plat Book of Jackson County, Iowa.	1893, p 45; 1913, p 9.
Historic photographs from Jackson County His	
History of Jackson County, Iowa. 1879.	
Maquoketa Excelsior, 1 November 1897.	
Several unidentified, undated newspaper art	icles from Jackson County Historical
Society.	
•	
Description description on file (NIDO).	See continuation sheet
Previous documentation on file (NPS): preliminary determination of individual listing (36 CFR 67)	Primary location of additional data:
has been requested	State historic preservation office
previously listed in the National Register	Other State agency
previously determined eligible by the National Register	Federal agency
designated a National Historic Landmark	X Local government
recorded by Historic American Buildings	University
Survey #	Other
recorded by Historic American Engineering	Specify repository:
Record #	
10. Geographical Data	May 2
Acreage of property <u>Less than one acre.</u>	Thuis ?
ACTEROR OF OTODROV 1855 FINAL ONE ACTE.	
UTM References	
UTM References A 1 5 6 7 8 8 0 0 4 6 5 8 3 2 0 B	
UTM References A 1 5 6 7 8 8 0 0 4 6 5 8 3 2 0 B Zone Easting Northing	Zone Easting Northing
UTM References A 1 5 6 7 8 8 0 0 4 6 5 8 3 2 0 B	Zone Easting Northing
UTM References A 1 5 6 7 8 8 0 0 4 6 5 8 3 2 0 B Zone Easting Northing	
UTM References A 1 5 6 7 8 8 0 0 4 6 5 8 3 2 0 B Zone Easting Northing	Zone Easting Northing See continuation sheet
UTM References A 1 5 6 7 8 8 0 0 4 6 5 8 3 2 0 B Zone Easting Northing C	
UTM References A 1 5 6 7 8 8 0 0 4 6 5 8 3 2 0 B Zone Easting Northing	See continuation sheet
UTM References A 1 5 6 7 8 8 0 0 4 6 5 8 3 2 0 B Zone Easting Northing C	See continuation sheet Specifically a portion as Town of Mill Rock, Block
UTM References A 1 5 6 7 8 8 0 0 4 6 5 8 3 2 0 B Zone Easting Northing C	See continuation sheet Specifically a portion as Town of Mill Rock, Block tangular parcel measuring
UTM References A 1 5 6 7 8 8 0 0 4 6 5 8 3 2 0 B Zone Easting Northing C	See continuation sheet Specifically a portion as Town of Mill Rock, Block tangular parcel measuring ding in question, facing
UTM References A 1 5 6 7 8 8 0 0 4 6 5 8 3 2 0 B Zone Easting Northing C	See continuation sheet Specifically a portion as Town of Mill Rock, Block tangular parcel measuring ding in question, facing county road.
UTM References A 1 5 6 7 8 8 0 0 4 6 5 8 3 2 0 B Zone Easting Northing C	See continuation sheet Specifically a portion as Town of Mill Rock, Block tangular parcel measuring ding in question, facing
UTM References A 1.5 6 7 8 8 0 0 4 6 5 8 3 2 0 B Zone Easting Northing C Verbal Boundary Description A parcel of land in T84N R1E Sec 27 NW 4 of the area shown on historic plat maps 7, Lot 5, Original Plat. This is a rect 50' N/S x 60' E/W centering on the build Jefferson Street which is now a gravel of the second of t	See continuation sheet Specifically a portion as Town of Mill Rock, Block tangular parcel measuring ding in question, facing county road.
UTM References A 1 5 6 7 8 8 0 0 4 6 5 8 3 2 0 B Zone Easting Northing C	See continuation sheet Specifically a portion as Town of Mill Rock, Block tangular parcel measuring ding in question, facing county road.
UTM References A 1.5 6 7 8 8 0 0 4 6 5 8 3 2 0 B Zone Easting Northing C Verbal Boundary Description A parcel of land in T84N R1E Sec 27 NW 4 of the area shown on historic plat maps 7, Lot 5, Original Plat. This is a rect 50' N/S x 60' E/W centering on the build Jefferson Street which is now a gravel of the second of t	See continuation sheet Specifically a portion as Town of Mill Rock, Block tangular parcel measuring ding in question, facing county road. See continuation sheet
UTM References A 1 5 6 7 8 8 0 0 4 6 5 8 3 2 0 B Zone Easting Northing C	See continuation sheet Specifically a portion as Town of Mill Rock, Block tangular parcel measuring ding in question, facing county road. See continuation sheet
UTM References A 1 5 6 7 8 8 0 0 4 6 5 8 3 2 0 B Zone Easting Northing C	See continuation sheet Specifically a portion as Town of Mill Rock, Block tangular parcel measuring ding in question, facing county road. See continuation sheet
UTM References A 1 5 6 7 8 8 0 0 4 6 5 8 3 2 0 B Zone Easting Northing C	See continuation sheet Specifically a portion as Town of Mill Rock, Block tangular parcel measuring ding in question, facing county road. See continuation sheet ith this resource.
UTM References A 1 5 6 7 8 8 0 0 4 6 5 8 3 2 0 B Zone Easting Northing C	See continuation sheet Specifically a portion as Town of Mill Rock, Block tangular parcel measuring ding in question, facing county road. See continuation sheet
UTM References A 1 5 6 7 8 8 0 0 4 6 5 8 3 2 0 Zone Easting Northing C	See continuation sheet Specifically a portion as Town of Mill Rock, Block tangular parcel measuring ding in question, facing county road. See continuation sheet ith this resource.
UTM References A 1.5 6 7.8 8.0.0 4.6 5.8 3.2.0 B Zone Easting Northing C Northing C A parcel of land in T84N R1E Sec 27 NW 4.0 of the area shown on historic plat maps 7, Lot 5, Original Plat. This is a rect 50' N/S x 60' E/W centering on the build Jefferson Street which is now a gravel of the area historically associated with the second	See continuation sheet Specifically a portion as Town of Mill Rock, Block tangular parcel measuring ding in question, facing county road. See continuation sheet See continuation sheet
UTM References A 1.5 6 7.8 8.0 0 4.6 5.8 3.2 0 B Zone Easting Northing C Northing C A parcel of land in T84N R1E Sec 27 NW4.0 of the area shown on historic plat maps 7, Lot 5, Original Plat. This is a rect 50' N/S x 60' E/W centering on the build Jefferson Street which is now a gravel of Boundary Justification This is the area historically associated with the second secon	See continuation sheet Specifically a portion as Town of Mill Rock, Block tangular parcel measuring ding in question, facing county road. See continuation sheet See continuation sheet
UTM References A 1.5 6 7.8 8.0.0 4.6 5.8 3.2.0 B Zone Easting Northing C Northing C A parcel of land in T84N R1E Sec 27 NW 4.0 of the area shown on historic plat maps 7, Lot 5, Original Plat. This is a rect 50' N/S x 60' E/W centering on the build Jefferson Street which is now a gravel of the area historically associated with the second street with the second	See continuation sheet Specifically a portion as Town of Mill Rock, Block tangular parcel measuring ding in question, facing county road. See continuation sheet See continuation sheet (515) 682-2743

9. Major Bibliographical References

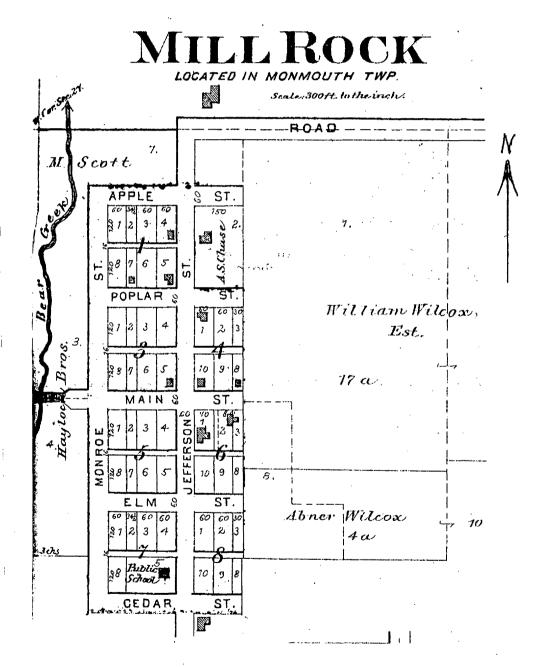
National Register of Historic Places Continuation Sheet

Section number 7 Page 2



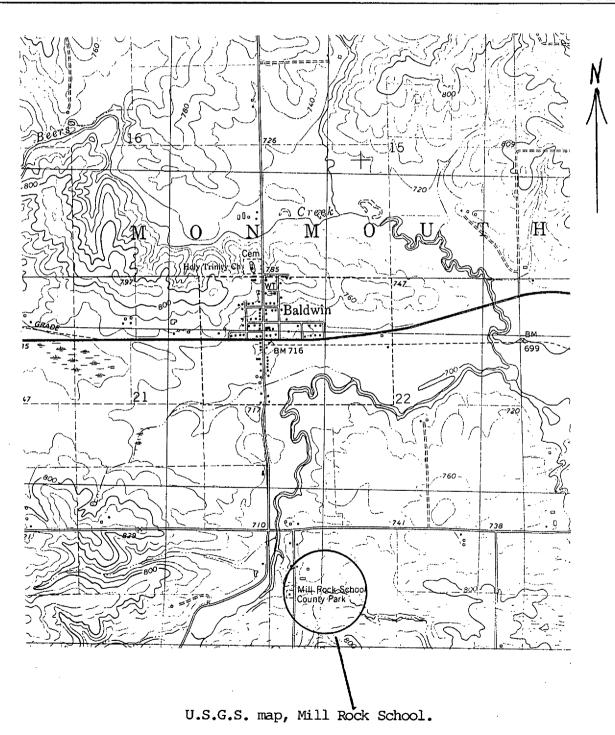
National Register of Historic Places Continuation Sheet

Section number ____7 Page ___3



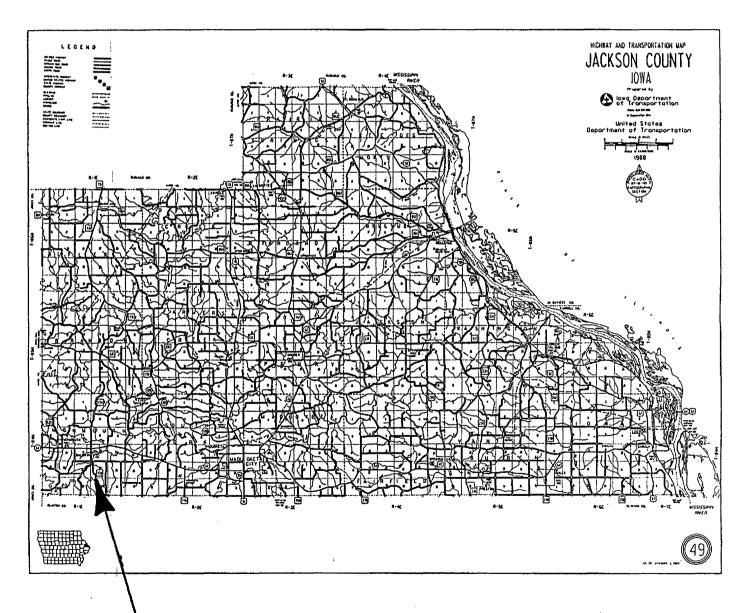
National Register of Historic Places Continuation Sheet

Section number _____7 Page __4



National Register of Historic Places Continuation Sheet

Section number _____7 Page __5



Location of Mill Rock School, Monmouth Twp.