Date

State or Federal agency/bureau

or Tribal Government

National Register of Historic Places Registration Form

This form is for use in nominating or requesting determinations for individual properties and districts. See instructions in National Register Bulletin, How to Complete the National Register of Historic Places Registration Form. If any item does not apply to the property being documented, enter "N/A" for "not applicable." For functions, architectural classification, materials, and areas of significance enter only categories and subcategories from the instructions. 1. Name of Property APR 2 3 2014 Historic name: Narrows Commercial Historic District Other names/site number: VDHR# 266-0021 REGISTER OF HISTORIC PLACES NATIONAL PARK SERVICE Name of related multiple property listing: (Enter "N/A" if property is not part of a multiple property listing 2. Location Street & number: 100-300 block Main St. 100 block Mary St., 100 block MacArthur Lane, 100 block Monroe Street, 100 block Center Street City or town: Narrows County: Giles State: VA Not For Publication: Vicinity: N/A 3. State/Federal Agency Certification As the designated authority under the National Historic Preservation Act, as amended, I hereby certify that this x nomination request for determination of eligibility meets the documentation standards for registering properties in the National Register of Historic Places and meets the procedural and professional requirements set forth in 36 CFR Part 60. In my opinion, the property \underline{x} meets does not meet the National Register Criteria. I recommend that this property be considered significant at the following level(s) of significance: national X local statewide Applicable National Register Criteria: $\mathbf{X} \mathbf{A}$ B D XCSignature of certifying official/Title: Date Virginia Department of Historic Resources State or Federal agency/bureau or Tribal Government In my opinion, the property ___ meets ___ does not meet the National Register criteria.

Signature of commenting official:

Title:

National Park Service / National Register of Historic Places Registration Form NPS Form 10-900 OMB No. 1024-0018

Narrows Commercial Historic Dis Name of Property	trict		Giles County, Virginia County and State
4. National Park Service	Certification		
I hereby certify that this pro	operty is:		
✓ entered in the National	Register		
determined eligible for	the National Register		
determined not eligible	for the National Register		
removed from the Natio	onal Register		
Signature of the Keeper	lup r	(0/4/2014 Date of Action	on
5. Classification			
Ownership of Property			
(Check as many boxes as a Private:	pply.)		
Public – Local	x		
Public – State			
Public – Federal	x		
Category of Property			
(Check only one box.)			
Building(s)	_		
District	<u></u>		
Site			
Structure			
Object			

rrows Commercial Historic Distriction of Property	ot	Giles County, Virgin County and State
Number of Resources withi	n Property	•
(Do not include previously li-	sted resources in the count)	
Contributing	Noncontributing	
25	12	buildings
0	2	sites
2	2	structures
0	0	objects
27	16	Total
6. Function or Use		
Historic Functions		
(Enter categories from instru-	ctions.)	
DOMESTIC: hotel		
COMMERCE/TRADE: busi		
COMMERCE/TRADE: prof	essional (law office)	
COMMERCE/TRADE: spec		
COMMERCE/TRADE: spec	ialty store (hardware store)	
COMMERCE/TRADE: spec	ialty store (furniture store)	
COMMERCE/TRADE: depa		
COMMERCE/TRADE: finan		
COMMERCE/TRADE: rest		
SOCIAL: meeting hall (frate	- I - I - I - I - I - I - I - I - I - I	
	nt office (municipal building)	
GOVERNMENT: post offic		
EDUCATION: school (seco	ndary school)	
EDUCATION: library		
	URE: theater (movie theater)	
	URE: outdoor recreation (park)	
HEALTH CARE: medical but		
TRANSPORTATION: rail-r		
TRANSPORTATION: rail-r		
TRANSPORTATION: rail-r	The state of the s	
INDUSTRY/PROCESSING	/EXTRACTION: waterworks (pur	np station)
Current Functions		
(Enter categories from instru	ctions.)	
DOMESTIC: hotel		
COMMERCE/TRADE: busi	ness (office building)	

Narrows Commercial Historic District

Name of Property

COMMERCE/TRADE: professional (law office)

COMMERCE/TRADE: department store (general store)

COMMERCE/TRADE: financial institution (bank)

COMMERCE/TRADE: restaurant

SOCIAL: meeting hall (fraternal organization)

GOVERNMENT: government office (municipal building)

GOVERNMENT: post office

EDUCATION: school (preschool)

EDUCATION: library

RECREATION AND CULTURE: outdoor recreation (park)

TRANSPORTATION: rail-related (railroad)

TRANSPORTATION: rail-related (railroad train depot)

TRANSPORTATION: rail-related (railroad bridge)

VACANT/NOT IN USE

Giles County, Virginia
County and State

Narrows Commercial Historic District

Name of Property

Giles County, Virginia
County and State

7. Description

Architectural Classification

(Enter categories from instructions.)

LATE 19TH AND EARLY 20TH CENTURY AMERICAN MOVEMENTS:

Commercial

LATE 19TH AND 20TH CENTURY REVIVALS: Colonial Revival

MODERN MOVEMENT: Moderne

COLLEGIATE-GOTHIC

ART DECO

Materials: (enter categories from instructions.)

Principal exterior materials of the property: <u>BRICK, CONCRETE, ASPHALT, STUCCO, METAL</u> (Aluminum), SYNTHETICS (vinyl)

Narrative Description

(Describe the historic and current physical appearance and condition of the property. Describe contributing and noncontributing resources if applicable. Begin with **a summary paragraph** that briefly describes the general characteristics of the property, such as its location, type, and style, method of construction, setting, size, and significant features. Indicate whether the property has historic integrity.)

Summary Paragraph

The Narrows Commercial Historic District is located in the Town of Narrows, Giles County, Virginia. Situated at the confluence of Wolf Creek with the New River, Narrows developed along the Cumberland Gap Turnpike, now Route 100 (Main Street) and Route 61 (Monroe Street and MacArthur Lane). The 11.96-acre district is centered on the intersection of Main and Monroe streets and MacArthur Lane. Dates of construction range generally from the 1882 construction of the Norfolk & Western Railway and its trestle bridge through the mid-twentieth century. The majority of the buildings in the district date to the 1920s, 1930s and post-World War II as waves of construction resulted from periods of flood recovery in 1916 and 1933 as well as the growth of the town in association with the establishment of the American Celanese Plant (Celco) in 1939 and its continued expansions after World War II. Resource types include the railroad with its depot and bridges, commercial buildings, a hotel, the municipal building and fire station, a former high school with home economics cottage and vocational building (now a community center, library and preschool), a post office, a pump house and a park around a former mill pond and dam. Architectural styles in the district range from the simple commercial style to the Colonial-Revival and Moderne styles. Most of the district's commercial buildings are one- and two-story masonry construction with detailing often limited to corbelled brickwork. Although many of the storefronts have been altered and there are some vacant lots in the district,

Narrows Commercial Historic District

Giles County, Virginia

County and State

there is a strong sense of identity in the commercial center with sections of contiguous buildings that reflect the growth of the town during the mid-twentieth century and its role as the commercial center for the region. There are a total of 43 resources in the district, including 37 primary resources. Of the 37 primary resources, 25 resources are considered to be contributing and 12 are considered non-contributing.

Narrative Description

Name of Property

The Narrows Commercial Historic District is bounded on the west by the Norfolk Southern Railroad (formerly Norfolk & Western Railway) tracks, with its 1927 Depot, 1940 overpass across Route 61 and the 1882 Trestle Bridge over Wolf Creek. Running alongside the New River, these resources immediately reflect the important role transportation and industry played in the development of Narrows. The ca. 1940 concrete overpass with its stylized N&W Railway emblem serves as a gateway to the town, and to the south stands the 1927 Norfolk & Western Depot. This low, long brick building with hip roof and wide overhanging eaves with brackets and projecting center bays is typical of railroad depot design of the early twentieth century. The ca. 1900 pump house on Princeton Street and Mill Pond Park, with its reconstructed dam, are the only surviving resources that relate to the tannery industry that played an important role in the early industrial development of Narrows.

Just beyond the railroad overpass, the 1940 General MacArthur Hotel serves as an imposing anchor at the entrance to the town's commercial district. This large, Colonial Revival-style hotel, which was built to accommodate management and customers of the Celco Plant, has thirty rooms and sits on a large lot overlooking MacArthur Lane (Route 61). The two-story brick building features a monumental portico and pedimented end wings. Another prominent building in the commercial district is the former Narrows Motor Company (211 Main Street), built ca. 1930 on the east side of Main Street. This two-story brick building, which has recently been renovated, features a prominent stepped parapet. Along the west side of Main Street, the 1939 Narrows First National Bank (300 Main Street), with its simple pilastered façade (later modernized) and the three-story ca. 1950 Wheeler Furniture Company (208-210 Main Street), with its unadorned brick façade, small windows, stylized lettering and simple flat metal canopy, anchor the streetscape. Other commercial buildings along Main and Monroe streets and MacArthur Lane consist of one- and two-story masonry buildings with minimal ornamentation. Corbelled brickwork details the earlier 1920s buildings while the use of concrete and stone veneers on simple, unadorned facades characterizes the post-World War II buildings. Many of the storefronts have been altered, but the upper-level facades remain relatively intact.

The former Narrows High School (110 Mary Street), built in 1931, sits back from the street at the intersection of Monroe Street and Mary Street, and forms the nucleus of an educational complex to the west of the commercial area. The Collegiate-Gothic-style high school features a crenellated central entrance tower and contrasting cast-concrete door surrounds. A stadium complex is located to the west, just outside of the district boundary to the west; a football stadium has been on the site since before World War II, but the facility has been extensively updated and modernized to serve current recreational needs. Across Mary Street to the east of the

Narrows Commercial Historic District

Name of Property

Giles County, Virginia

County and State

school are a former home economics "cottage" and vocational "shop" building, which now serve as a library and preschool (109-111 Mary Street). The home economics cottage, built in the early 1940s, is a good example of the Colonial Revival style with its side-gable roof with dormers and six-over-six, double-hung wood sash windows. The former vocational building is simple in design with a gable front, gabled entrance overhang and paired double-hung wood sash windows with six-over-six lights.

The one-story municipal building, built in 1950 on Center Street one block to the west of Main Street, and the adjacent fire station represent a new modern mid-century approach to civic facilities. Set apart from the dense commercial development, the municipal building sits on its own lot with land and parking surrounding it. The emphasis is on function and accessibility rather than street presence. The one-story brick veneer building has a projecting front vestibule and accommodates the town offices, an auditorium for council and public meetings, and originally housed the public library. The adjacent fire station is also designed to be strictly functional with easy access to both the commercial and residential sections of town. The size, location and functional design of these buildings reflect the growth of the town and the emphasis on streamlined function in the period after World War II.

Inventory

Resources are determined to be either contributing (C) or non-contributing (NC) based on their date of construction within the period of significance established for the district (ca. 1882-1963) and its association with the areas of significance for the district, which include commerce/trade, education, and transportation. In addition, all resources are evaluated for their integrity to determine if they retain a sense of location, design, setting, materials, workmanship, feeling, and association with their period of significance for the Narrows Commercial Historic District.

Center Street

266-0021-0001 131 Center Street

Other DHR Id #:

Primary Resource Information: City/Town Hall, Stories 1.00, Style: Moderne, 1951

Individual Resource Status: City/Town Hall

Contributing

Total: 1

Individual Resource Status: Fire Station

Contributing

Total: 1

Depot Street

266-0003 Depot Street

Other DHR Id #: 266-0021-0002

Primary Resource Information: Depot, Stories 1.00, Style: Other- Early 20th Century American Movement, 1927

Individual Resource Status: Depot

Contributing

Total: 1

MacArthur Lane

Narrows Commercial Historic District

Giles County, Virginia

County and State

Name of Property

117 MacArthur Lane 266-0018

Other DHR Id #: 266-0021-0036

Primary Resource Information: Hotel/Inn, Stories 2.00, Style: Colonial Revival, 1942

Individual Resource Status: Hotel/Inn Individual Resource Status: Shed

Contributing Total: 1

Non-Contributing Total: 1

118-122 MacArthur Lane

266-5004

Other DHR Id #: 266-0021-0003

Primary Resource Information: Commercial Building, Stories 2.00, Style: Commercial Style, 1940

Individual Resource Status: Commercial Building

Contributing

Total: 1

124 MacArthur Lane 266-5005 Other DHR Id #: 266-0021-0004

Primary Resource Information: Commercial Building, Stories 1.50, Style: Commercial Style, 1940

Individual Resource Status: Commercial Building

Non-Contributing Total: 1

126 MacArthur Lane 266-5006 Other DHR Id #: 266-0021-0005

Primary Resource Information: Commercial Building, Stories 2.00, Style: Commercial Style, 1940

Individual Resource Status: Commercial Building

Contributing

Total: 1

Main Street

266-0021-0006 101 Main Street

Other DHR Id #:

Primary Resource Information: Commercial Building, Stories 1.00, Style: Commercial Style, 1950

Individual Resource Status: Commercial Building

Contributing

Total: 1

103 Main Street 266-0025

Other DHR Id #: 266-0021-0007 Primary Resource Information: Commercial Building, Stories 1.00, Style: Commercial Style, 1940

Individual Resource Status: Commercial Building

Contributing

Total: 1

Total: 1

200 Main Street 266-0021-0037 Other DHR Id #:

Primary Resource Information: Park, Stories 0.00, Style: No Style, 2004

Individual Resource Status: Park

Non-Contributing Total: 1

203 Main Street

Other DHR Id #: 266-0021-0008

Primary Resource Information: Commercial Building, Stories 2.00, Style: Commercial Style, 1940

Individual Resource Status: Commercial Building

Contributing

204 Main Street 266-0009

Other DHR Id #: 266-0021-0009

Primary Resource Information: Commercial Building, Stories 2.00, Style: Other, 1935

Individual Resource Status: Commercial Building

Non-Contributing Total: 1

Individual Resource Status: Shed

Non-Contributing Total: 1

266-0010 206 Main Street

Other DHR Id #: 266-0021-0010

Primary Resource Information: Commercial Building, Stories 2.00, Style: Commercial Style, 1920

Individual Resource Status: Commercial Building

Non-Contributing Total: 1

266-0031 206-A Main Street

Other DHR Id #: 266-0021-0038

Primary Resource Information: Commercial Building, Stories 1.00, Style: Commercial Style, 1920

Narrows Commercial Historic District

Name of Property

Giles County, Virginia County and State

Individual Resource Status: Commercial Building

Non-Contributing Total: 1

207 Main Street 266-0029 Other DHR Id #: 266-0021-0011

Primary Resource Information: Commercial Building, Stories 1.00, Style: Commercial Style, 1940

Individual Resource Status: Commercial Building

Contributing Total: 1

208-210 Main Street 266-0022 Other DHR Id #: 266-0021-0012

Primary Resource Information: Commercial Building, Stories 3.00, Style: Commercial Style, 1950

Individual Resource Status: Commercial Building

Contributing Total: 1

211 Main Street 266-0016 Other DHR Id #: 266-0021-0013

Primary Resource Information: Commercial Building, Stories 2.00, Style: Commercial Style, 1930

Individual Resource Status: Commercial Building

Contributing

Total: 1

212 Main Street 266-0011 Other DHR Id #: 266-0021-0014

Primary Resource Information: Commercial Building, Stories 1.00, Style: Commercial Style, 1930

Individual Resource Status: Commercial Building

266-0012

Contributing Total: 1

Other DHR Id #: 266-0021-0015

Primary Resource Information: Commercial Building, Stories 2.00, Style: Commercial Style, 1930

Individual Resource Status: Commercial Building

Contributing Total: 1

216 Main Street 266-0013 Other DHR Id #: 266-0021-0016

Primary Resource Information: Commercial Building, Stories 2.00, Style: Commercial Style, 1949

Individual Resource Status: Commercial Building

Contributing

222-226 Main Street

214 Main Street

266-0021-0017

Other DHR Id #:

Primary Resource Information: Commercial Building, Stories 2.00, Style: Commercial Style, 1940

Primary Resource Information: Commercial Building, Stories 3.00, Style: Art Deco Style, 1939

Individual Resource Status: Commercial Building

Contributing

Total: 1

Total: 1

300 Main Street 266-0015

Other DHR Id #: 266-0021-0018

Individual Resource Status: Commercial Building

Contributing Total: 1

266-0021-0019 302 Main Street

Other DHR Id #:

Primary Resource Information: Commercial Building, Stories 2.00, Style: Commercial Style, 1950

Individual Resource Status: Commercial Building

Contributing

Total: 1

305 Main Street

266-0021-0020

Other DHR Id #:

Primary Resource Information: Post Office, Stories 1.00, Style: Commercial Style, 1963

Individual Resource Status: Commercial Building

Contributing

Total: 1

Mary Street

109 Mary Street

266-0021-0021

Other DHR Id #:

Narrows Commercial Historic District

Giles County, Virginia

County and State

Name of Property

Primary Resource Information: Library, Stories 1.50, Style: Colonial Revival, 1941

Individual Resource Status: Library

Contributing

Total: 1

110 Mary Street

266-0004

Other DHR Id #:

Primary Resource Information: School, Stories 2.00, Style: Other-Collegiate Revival, 1931

Individual Resource Status: School

Contributing

Total: 1

111 Mary Street

Other DHR Id #:

266-0021-0023

Primary Resource Information: Classroom Building, Stories 1.00, Style: No Style, 1941

Individual Resource Status: Classroom Building

Contributing

Mile Post 333.82

Mile Post 333.82

035-5048

Other DHR Id #: 266-0021-0033

Primary Resource Information: Bridge, Stories 0.00, Style: Other - Bridge, 1892

Individual Resource Status: Bridge

Contributing

Total: 1

Monroe Street

Monroe Street

266-0021-0035

Other DHR Id #:

Primary Resource Information: Dam, Stories 0.00, Style: Other, 1986

Individual Resource Status: Park

Non-Contributing Total: 1

Individual Resource Status: Dam Individual Resource Status: Gazebo

Non-Contributing Total: 1 Non-Contributing Total: 1

100 Monroe Street

266-0030

Other DHR Id #: 266-0021-0024

Primary Resource Information: Commercial Building, Stories 2.00, Style: Commercial Style, 1930

Individual Resource Status: Commercial Building

Non-Contributing Total: 1

112 Monroe Street

266-0021-0025

Other DHR Id #:

Primary Resource Information: Commercial Building, Stories 2.00, Style: Commercial Style, 1930

Individual Resource Status: Commercial Building

Non-Contributing Total: 1

114 Monroe Street

266-0024

Other DHR Id #: 266-0021-0026

Primary Resource Information: Commercial Building, Stories 0.00, Style: Commercial Style, 1950

Individual Resource Status: Commercial Building

Contributing

Total: 1

118 Monroe Street

266-0021-0027

Other DHR Id #:

Primary Resource Information: Commercial Building, Stories 1.00, Style: Commercial Style, 1950

Individual Resource Status: Commercial Building

Non-Contributing Total: 1

120 Monroe Street

266-0007

Other DHR Id #: 266-0021-0028

Primary Resource Information: Commercial Building, Stories 2.00, Style: Commercial Style, 1920

Individual Resource Status: Commercial Building

Non-Contributing Total: 1

Narrows Commercial Historic District

Name of Property

Giles County, Virginia

County and State

122 Monroe Street

266-0021-0029

Other DHR Id #:

Primary Resource Information: Commercial Building, Stories 1.00, Style: Commercial Style, 1950

Individual Resource Status: Commercial Building

Non-Contributing Total: 1

126 Monroe Street

266-0021-0030

Other DHR Id #:

Primary Resource Information: Commercial Building, Stories 1.00, Style: Commercial Style, 1925

Individual Resource Status: Commercial Building

Contributing

Total: 1

134 Monroe Street

266-0021-0031

Other DHR Id #:

Primary Resource Information: Commercial Building, Stories 1.00, Style: No Style, 1965

Individual Resource Status: Commercial Building

Non-Contributing Total: 1

Princeton Lane

Princeton Lane

266-0020

Other DHR Id #: 266-0021-0032

Primary Resource Information: Pump House, Stories 1.00, Style: No Style, 1900

Individual Resource Status: Pump House

Contributing

Total: 1

VSH 100

VSH 100

266-5002

Other DHR Id #: 266-0021-0034

Primary Resource Information: Bridge, Stories 1.00, Style: Art Deco, 1941

Individual Resource Status: Bridge

Contributing

Total: 1

Narrows Commercial Historic District Name of Property	Giles County, Virginia County and State
8. Statement of Significance	
Applicable National Register Criteria (Mark "x" in one or more boxes for the crilisting.)	teria qualifying the property for National Register
A. Property is associated with every broad patterns of our history.	ents that have made a significant contribution to the
B. Property is associated with the	lives of persons significant in our past.
construction or represents the	ive characteristics of a type, period, or method of work of a master, or possesses high artistic values, distinguishable entity whose components lack
D. Property has yielded, or is like history.	ly to yield, information important in prehistory or
Criteria Considerations (Mark "x" in all the boxes that apply.)	
A. Owned by a religious institution	on or used for religious purposes
B. Removed from its original loca	ation
C. A birthplace or grave	
D. A cemetery	
E. A reconstructed building, obje	ct, or structure
F. A commemorative property	
G. Less than 50 years old or achie	eving significance within the past 50 years

Narrows Commercial Historic District

Name of Property

Areas of Significance	
(Enter categories from in	structions.)
<u>COMMERCE</u>	
TRANSPORTATION	
EDUCATION	
ARCHITECTURE	
Period of Significance	
1882-1963	
Significant Dates	
1882	
1904	
1931	
1939	
Significant Person	4 (95 s) 0 (0) (0) (0)
(Complete only if Criteri	on B is marked above.)
N/A	
Cultural Affiliation	
N/A	
W	
Architect/Builder	
none known	

Giles County,	Virginia
County and State	

Narrows Commercial Historic District
Name of Property

Giles County, Virginia
County and State

Statement of Significance Summary Paragraph (Provide a summary paragraph that includes level of significance, applicable criteria, justification for the period of significance, and any applicable criteria considerations.)

The Narrows Commercial Historic District is eligible for National Register designation under Criteria A and C as the commercial center of the town and the surrounding region that developed due to its strategic location along the New River and major transportation routes. Originally settled in the late 18th century at the narrow gap in the mountains where the New River passed, the community of Narrows developed along the Cumberland Gap Turnpike, the route of which formed the two main streets in the district. The town grew over the years as various industries, including mills, tan yards, power plants and railroad-related industries took advantage of the natural resources and transportation routes. The arrival of the Norfolk & Western Railway in 1882, followed by the Virginian Railway in 1907-1909, established Narrows as the major industrial town in the region and the largest town in Giles County. As the town exists today, with many of its commercial buildings dating to the 1940s and later, the district reflects the tremendous growth Narrows experienced after the establishment of the nearby Celco Plant in 1939 and the plant's dominance as a global industry after World War II. The district is eligible for listing on the local level of significance in the areas of transportation, commerce, education, and architecture. The period of significance for the district ranges from 1882, with the construction of the railroad and depot, through 1963 when the United States Postal Service built a new post office in downtown Narrows. By this date, nearly all of the resources in the district had been constructed and the commercial district served as the center of commerce, industry, government services and education for the Town of Narrows and the surrounding area of Giles County. The peak of employment and operations of the Celco Plant, which supported much of the growth and commerce in Narrows, continued through the third quarter of the twentieth century before environmental regulations and foreign competition began to impact the plant's operations.

Narrative Statement of Significance (Provide at least one paragraph for each area of significance.)

The Town of Narrows lies at the confluence of Wolf Creek and the New River. It was named for the gap between the East River Mountain and Peter's Mountain where the New River "narrows." This gap also has geological significance as it shows that the New River predates the mountain range, making the New River one of the oldest rivers in North America. Although the earliest settlers in the area arrived in the late eighteenth century, there was no permanent settlement established until the early nineteenth century, when the Hale family operated a mill on Wolf Creek. Agricultural production was the primary occupation of most early settlers.

Travel into the Narrows area originally took place primarily over primitive trails or by the river. With increased settlement and the need for improved connections to external markets, antebellum period road improvements became a priority for the area. As a result, the Cumberland Gap Turnpike was chartered in 1834 and built 1838-1843. Linking with the Great Wagon Road

Narrows Commercial Historic District

Name of Property

Giles County, Virginia

County and State

in Botetourt County, this new "highway" brought large numbers of settlers seeking undeveloped lands through western Virginia to Kentucky and Tennessee; some elected to stop in Giles County, including the area of Narrows. Route 100 (Main Street) and Route 61 (MacArthur Lane and Monroe Street) heading southwest along Wolf Creek follow approximately the original path of the Cumberland Gap Turnpike through town. Because of its location on the turnpike, the village expanded its offerings in the antebellum period to include transportation-related services for travelers along the road.²

During the Civil War, Narrows was considered a highly strategic location due to its proximity to one of the most important water gaps and transportation routes through the Alleghany Mountains. From Tannery Hill in Narrows, Confederate forces were able to keep lookout in three directions and constructed breast-works to better guard against approaching Union forces. In the winter of 1863, the 36th and 60th Virginia regiments under the command of General McCausland made their winter quarters on Tannery Hill, locating a fort with three cannons on the bluff overlooking the river.

On February 14, 1873, the first post office was established in Narrows and operated by local postmaster Franklin N. Priddy out of his general store. The mail route, operating between Dublin, Virginia, and White Sulphur Springs, West Virginia, brought regular stagecoach service to the community and undoubtedly spurred additional business traffic. But major expansion of the community came only after railroad investments during the late nineteenth century brought an era of high economic expectations to the region. To better exploit the rich coal deposits of West Virginia, the Norfolk & Western Railroad built its New River line through Narrows in 1882. The Virginian Railway soon followed, building its line along the opposite side of the New River from the Norfolk & Western line in 1907-1909. Branch lines, including the Wolf Creek Railway along the northern edge of town, soon followed, extending into nearby valleys to help extract the area's timber and mineral resources. The railroads provided the most efficient form of transportation to and from Narrows, and attracted important regional industries that brought employment and commercial activity to the community. In 1880-1881, prior to the railroad's arrival, Giles County's population stood at only 5,870; by 1884-1885, population had grown to 8,794 (a 50% increase in less than five years). Resources related to the railroad in the historic district include the 1882 Norfolk & Western Railway trestle bridge over Wolf Creek, the 1927 Norfolk & Western railway depot, and the 1941 Norfolk & Western Railway bridge over Route 100.

In 1891, enterprising local developers pushed to change the town's name to "Intermont," in an attempt to make the community seem more urbane and to help lure additional industries.³ This effort did not last long as by 1895, following the economic Panic of 1893, the town decided to change its name back to Narrows. In 1895, Thomas Cover and Company established the Snowflake Tannery, which was later purchased and operated by the Union Tannery Company. Due to the local abundance of raw materials needed for the tannery process (tanbark from forests, lime from limestone quarries, water, and animal hides) the tannery quickly became one of the most important industries in Narrows. Its large processing facility, which eventually also included an extract plant and workers' housing section, dominated Tannery Hill, to the southeast of the district. The ca. 1900 brick Pump house on Princeton Street at Wolf Creek and the dam at

Narrows Commercial Historic District

Giles County, Virginia
County and State

Name of Property

the Mill Pond (reconstructed in 1986) survive as a reminder of the tannery operation. The tannery was also responsible for providing water and fire protection to the Town of Narrows. In nearby Bluff City, Leas & McVitty, Inc., established the New River Tannery the same year. For much of the early twentieth century, tanneries remained the county's leading employers.

Employment associated with the railroads and other major industries led to greater expansion of the town of Narrows in the early twentieth century. The larger population required more housing and could support additional retail and service establishments. As a result, Narrows became an important regional commercial center and experienced steady business growth. In 1880-1881, prior to the railroad's arrival, Narrows' businesses amounted to only one flour mill, one general merchant, and one physician. Four years later, Narrows had three general merchants, one gristmill, a hotel, and two sawmills. By 1894-1895, the complement of businesses had grown to include a carpenter/contractor (P.J. Fillinger), a coach and wagon builder, two dentists, four general merchants, one hotel, a gristmill, two sawmills, and two physicians.

The first charter for the Town of Narrows was approved by the Virginia Legislature on March 14, 1904. The financial prospects of the community were reinforced when the First State Bank of Narrows opened for business in 1905; prior to that time, the nearest bank was in Pearisburg, an hour's ride away by horse. By 1917, shortly after the town first was electrified, *The Virginia Gazetteer and Business Directory* described the business community as including the Narrows Electric Light & Power Company, the Narrows Bottling Company, five general stores a grocery store, a hardware store, a hotel, a milliner, two gristmills, a painter, two physicians, railroad contractors White & Wood, and an undertaker. In 1919, the bank joined the Federal Reserve System and was renamed the First National Bank of Narrows. Also in that year, Appalachian Electric Company put into operation a coal-fueled electric generating plant at Glen Lyn, located just downstream from Narrows, to supply power to an increasing number of customers. By 1926, it had taken over local franchises such as the Narrows Electric Light & Power Company, and was supplying all of the area's electric power.

In 1920, Narrows' population totaled 1,141, making it the largest town in Giles County, with double the population of the next most populous town, Pearisburg; that year the county Land Book recorded 159 buildings on 258 town lots in Narrows. While railroads remained the most important means of passenger and freight transportation to and from Narrows, in 1920 approval of a countywide bond issue for road improvements and U.S. Route 460, which continues to be the primary highway in the area, was constructed in Giles County between 1926 and 1932. This major state highway through the county led to an increased use of automobiles and encouraged additional industrial development in the region as well as the development of automobile-related businesses in Narrows. In 1926, the Virginian Railway completed an electric generating plant on the New River at Narrows to power its locomotives up steep mountain grades between Roanoke, Virginia, and Mullins, West Virginia. This plant's construction and operation brought additional employment to Narrows. Land Book records indicate that by 1930 the town's developed lands had grown to a total of 283 buildings on 427 lots. Many of the extant downtown commercial buildings date from this period. Public improvements in this period, financed with funds brought in by increased industrial development, included the 1921 Town Hall building (razed 1953), the

Narrows Commercial Historic District

Name of Property

Giles County, Virginia

County and State

1925 water system, a volunteer fire department founded in 1926, and the 1931 Narrows High School building. 9

The high school was built following broader rural educational reforms that emerged from the Country Life movement of the first decades of the 1900s. American education reformers and sociologists saw a key role for schools in improving the quality of modern rural life, and the Virginia State Board of Education responded by advancing a number of educational initiatives in rural areas. These included consolidation of rural one- and two-room schools at larger schools in the towns, expanding the curriculum of secondary schools to include vocational education and physical education programs, and providing modern school facilities with spaces for these new programs, as well as for administration, libraries, and community space for the public. 10 The Collegiate-Gothic style high school was built on a large parcel at the intersection of Monroe and Mary Streets. The new facility served an expanded curriculum with an auditorium and gymnasium, and the school complex grew in the years prior to World War II to include a home economics building, a vocational/agricultural education building and a football stadium. The complex is illustrative of the rural educational reforms and expanded secondary school curriculum of the mid-twentieth century as well as the continued role of the Town of Narrows as the community center for the surrounding region. The high school closed in 1961 when a new facility was built in North Narrows. The 1931 high school building now serves as a community center, public library, and Head Start preschool facility. The football stadium is immediately west of the district boundary. Now known as Ragsdale Field, it has been extensively updated to include new bleachers, physically accessible facilities, concession stands, restrooms, locker and storage facilities, and a remodeled football field, allowing it to continue to serve as a recreational facility and football stadium for the new Narrows High School in North Narrows.

In 1939, the Celanese Corporation of American ("Celco") established a new plant on the New River between Narrows and Pearisburg to produce acetate staple fibers. The Celco plant started production in December 1939, employing 400 men and one woman. The height of production was reached in 1948, when there were 600 staff and 4000 hourly workers. The company continued to grow as it developed a special fiber for filtered cigarettes in 1956. In the mid-1980s, the American Celanese Corporation was sold to a German firm, however, operations continued as normal in Giles County. During the last quarter of the twentieth century, the Celco plant was confronted with increased environmental regulations as well as foreign competition with cheaper labor forces. By 2004, the employment at the plant had dropped to 931 workers. ¹¹

The impact of this plant with its influx of new jobs and people into the community was tremendous. As a direct result, the Narrows First National Bank constructed new headquarters on Main Street in 1939 in spite of the ongoing Great Depression. ¹² Narrows' population during this period nearly doubled, increasing in the 1940s from 1,489 to 2,520. A large number of Narrows' downtown commercial buildings (as well as residential neighborhoods) date from this Celcoinduced period of development. With the drastic increase in population (and employment), Narrows became the largest town in Giles County. The commercial activity of the town's downtown increased as well and new buildings were constructed and existing ones modernized to sell goods (particularly furniture and automobiles) and provide services for the many people now living in Narrows and the surrounding region. In 1940, the General MacArthur Hotel was

Narrows Commercial Historic District

Giles County, Virginia
County and State

Name of Property

constructed in cooperation with Celco in order to provide lodging for its executives, clients and visitors. Important to the growth of Narrows as the largest industrial town in Giles County was the fact that the route of U.S. 460 was re-aligned from the south side of the New River and Pearisburg to the north side of the river in 1939 because of the construction of the Celco Plant. Narrows continued to be a prime site for industries due to its access to the river and Route 460 and in 1942 Appalachian Power Company constructed a high efficiency generator in nearby Glen Lyn.

Public facilities were also improved or replaced during the period of continued growth after World War II. A new Narrows Grade School was completed in 1949 and the original Town Hall was replaced in 1950 with a Moderne-style brick building that included the town offices, the Narrows Public Library, an auditorium and a kitchen. A fire station was also built in 1951 at the rear of the municipal building and equipped with a heating plant, office, workshop, hose tower, and storage bays for several fire trucks. A municipal sewage system was completed in 1952. A new post office was constructed in 1963 on Main Street, signaling the continued role of Narrows as the commercial center for the area.

After this peak in development and growth in the post World War II years from the late 1940s to the early 1960s, the Town of Narrows began to decline in population and commercial and industrial activity. The decline of local industries such as the Union Tanning Company, the consolidation of the Norfolk & Western and Virginian railways, the reduction of passenger rail service, the increasing automation of other area industries, and a dramatic increase in the number of people owning automobiles for basic transportation—and thus able to live farther from their places of employment—led to losses of population and businesses from Narrows in the last quarter of the twentieth century. The bypassing of downtown by Route 460 removed additional regular traffic from the community and contributed to further financial difficulties for the commercial district.

The district as it survives today reflects the development of the town from the early to midtwentieth century. The district contains commercial, local and federal government buildings, a social hall, a hotel, a school complex, a railroad depot and associated railroad bridges as well as a power house and mill dam associated with the early tannery industry. These resources, which date from the 1880s to early 1960s, represent a range of stylistic influences that reflect their function and the architectural tastes of the times. Notable examples include - the Norfolk & Western Railroad Depot, with its standardized depot design with Arts and Crafts influence evident in the massive hipped roof (originally slate) and wide eaves supported by decorative brackets; the Colonial Revival MacArthur Hotel with its classical portico; the Narrows High School complex with its Collegiate-Gothic design with projecting entrance tower and its Colonial-Revival style Home Economics Building; and the streamlined Municipal Building with low horizontal lines accented by horizontal bands of corbelled brickwork at the corners. The majority of the commercial buildings are simple in design with minimal detailing. The early 20th century commercial buildings, such as the Narrows Motor Company and the building at 214 Main Street often used stepped parapets and corbelled or patterned brickwork to accent their facades. Later mid-20th century commercial buildings, such as the Wheeler Furniture Company (208-210 Main Street), are simpler and more streamlined in their detailing with unadorned

Narrows Commercial Historic District

Name of Property

Giles County, Virginia

County and State

window openings, flat rooflines, and simple metal, glass or marble veneer used as accents. Although many of the storefronts have been altered and new pitched roofs have been added to some of the buildings, the majority of the buildings in the district retain their form and association with the development of the commercial district during the period of significance. Most of the buildings in the district contain at least a minimal level of integrity to be considered contributing resources to the National Register Historic District.

Narrows Commercial Historic District Name of Property Giles County, Virginia
County and State

9. Major Bibliographical References

- Chataigne, J.H. Chataigne 's Virginia Business Directory and Gazetteer, 1880-1881.

 Chataigne 's Virginia Gazetteer, 1884-1885.

 Chataigne 's Virginia Gazetteer, 1893-1894.
- The Fiftieth Anniversary Historical Committee. The First Fifty Years: A History of the Town of Narrows, 1904-1954. Pearisburg, Virginia: Giles County Chamber of Commerce, 1956.
- Friend, Robert C. Giles County, Virginia 1806-1956. Pearisburg, Virginia: Giles County Chamber of Commerce. 1956.
- Giles County Historical Society. *Giles County Virginia, History--Families, Vol. 2.* Marceline, Missouri: Walsworth Publishing Company, 1982.
- Public Schools in Augusta County, Virginia, 1870-1940. Richmond, Virginia: Virginia Historic Landmarks Commission, November 1984.
- Rouse, Parke Jr. The Great Wagon Road. Richmond, Virginia: The Dietz Press, 1995.
- Sanborn Fire Insurance Company. *Map of the Town of Narrows, Virginia*. New York, New York: Sanborn Fire Insurance Company, 1931.
- Snidow, Francis A. and F.W. McComas Jr. *University of Virginia Record Extension Series: An Economic and Social Survey of Giles County.* Charlottesville, Virginia: University Extension Division, September 28, 1924.
- Virginia Business Directory and Gazetteer. Richmond, Virginia: Hill's Directory Company, 1917.
- Walters, Donald, Leslie A. Giles and Anne S. Beckett. *Preliminary Information Form: Narrows Historic District*. Richmond, Virginia: Virginia Department of Historic Resources, December 1996.
- Warner, Jennifer. A Preliminary Reconnaissance Survey of Historic Architecture in the Town of Narrows, Virginia (DRAFT). Unpublished report prepared for the Virginia Department of Historic Resources, December 1995. Photocopy on file at DHR's Western Regional Preservation Office, Salem, Virginia.

ACKNOWLEDGEMENTS:

This NRHP Registration Form is submitted as an update to the PIF prepared in 1996 and reviewed by VDHR in December 1996 and the Historic Resources Board in April 1997. The initial research and draft PIF for this proposed historic district were prepared by Virginia Tech

Narrows Commercial Historic District	Giles County, Virginia
Name of Property graduate planning student Donald Walter Town Revitalization Consultant Randi Le RRPO Architectural Historian Leslie Gile	County and State rs, an intern working under the direction of Narrows emmon in Summer 1996. The initial PIF was revised by es; volunteer Ann Angert of the Giles County Housing or slide photography for submittal with the other PIF
Previous documentation on file (NP	PS):
1 revious documentation on the (14)	
previously listed in the National previously determined eligible by	by the National Register
designated a National Historic I	
recorded by Historic American recorded by Historic American	
recorded by Historic American	
Primary location of additional data X State Historic Preservation Offi	
Other State agency	
Federal agency	
Local government	
University Other	
	epartment of Historic Resources, Richmond, VA
Time of Toposion,	
Historic Resources Survey Number	(if assigned): DHR File No. 266-0021
10. Geographical Data	
Acreage of Property 11.93 acres	
Use either the UTM system or latitud	e/longitude coordinates
Latitude/Longitude Coordinates Datum if other than WGS84:	
(enter coordinates to 6 decimal places	<u> </u>
1. Latitude:	Longitude:

Narrows Commercial Historic I	District	Giles County, Virgin	ni
lame of Property 2. Latitude:	Longitude:	County and State	
2. Lautude.	Longitude.		
3. Latitude:	Longitude:		
4. Latitude:	Longitude:		
Or UTM References Datum (indicated on US			
x NAD 1927 or	NAD 1983		
A. Zone: 17	Easting: 516490	Northing: 4131800	
B. Zone: 17	Easting: 516950	Northing: 4131800	
C. Zone: 17	Easting:516400	Northing: 4131050	
D. Zone: 17	Easting: 516950	Northing: 4131050	
The boundary includes a Narrows Commercial His Boundary Justification The district boundary includes industrial and institution	(Explain why the boundaries cludes the historic resources to al development of the Town	n the boundary line on the attached ap. s were selected.) that are associated with the commercial,	
11. Form Prepared By name/title: Alison S. Bla		8. IV	
organization: Hill Studio	·		
street & number: 120 Ca		. 1 24011	
city or town: Roanoke	state: VA	_ zip code: <u>24011</u>	
e-mail: <u>ablanton@hillst</u> telephone: 540-342-526			
date: November 29, 201			
date. Novellibel 29, 201	<u> </u>		

Narrows Commercial Historic District

Name of Property

Giles County, Virginia
County and State

Additional Documentation

Submit the following items with the completed form:

- Maps: A USGS map or equivalent (7.5 or 15 minute series) indicating the property's location.
- **Sketch map** for historic districts and properties having large acreage or numerous resources. Key all photographs to this map.
- Additional items: (Check with the SHPO, TPO, or FPO for any additional items.)

Photographs

Submit clear and descriptive photographs. The size of each image must be 1600x1200 pixels (minimum), 3000x2000 preferred, at 300 ppi (pixels per inch) or larger. Key all photographs to the sketch map. Each photograph must be numbered and that number must correspond to the photograph number on the photo log. For simplicity, the name of the photographer, photo date, etc. may be listed once on the photograph log and doesn't need to be labeled on every photograph.

Photo Log

The following information is common to all photographs: Name of Property: Narrows Commercial Historic District

City or Vicinity: Narrows, VA

County: Giles

Photographer: Alison Blanton / Hill Studio

Date Photographed: 2010 - 2012

Description of Photograph(s):

Photo 1 of 14: Main Street at Center Street, looking NW

Photo 2 of 14: Main Street, looking NW

Photo 3 of 14: Main Street, looking NE

Photo 4 of 14: Main Street, looking SW

Photo 5 of 14: Monroe Street, looking NE

Photo 6 of 14: Monroe & Main Streets, looking SE

Photo 7 of 14: General MacArthur Hotel, Monroe Street, looking SE

Photo 8 of 14: Municipal Building and Fire Station, Center Street, looking SE

Photo 9 of 14: N&W Depot, Depot Street, looking south

Narrows Commercial Historic District

Giles County, Virginia
County and State

Name of Property

Photo 10 of 14: N&W Railroad Overpass, ca. 1941 (266-5032)

Photo 11 of 14: Narrows Pump House (Snowflake Tannery Co.), ca. 1900 (266-0020)

Photo 12 of 14: N&W Railroad Trestle Bridge over Wolf Creek, ca. 1892 (266-5048)

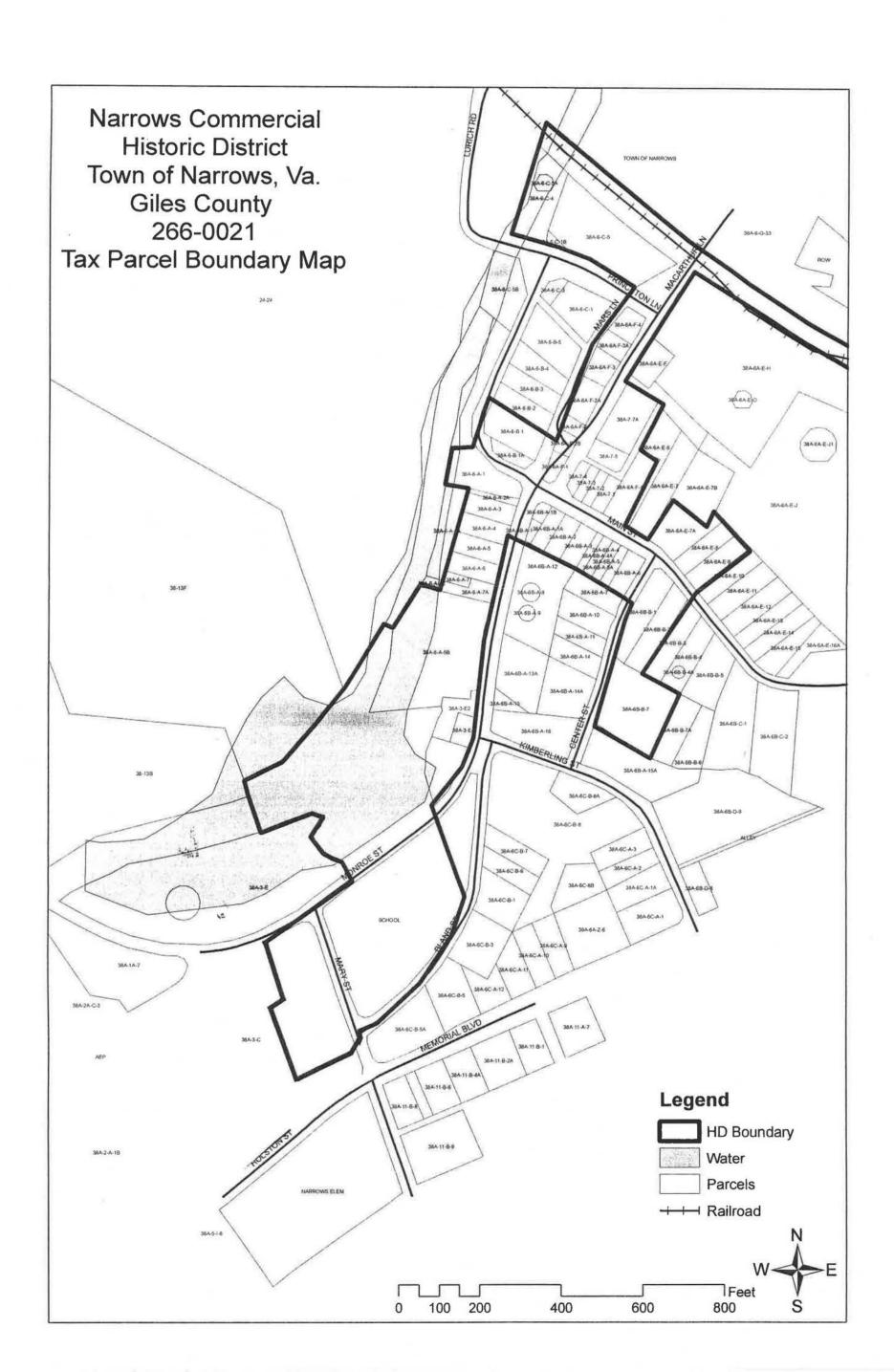
Photo 13 of 14: Narrows High School, ca. 1931

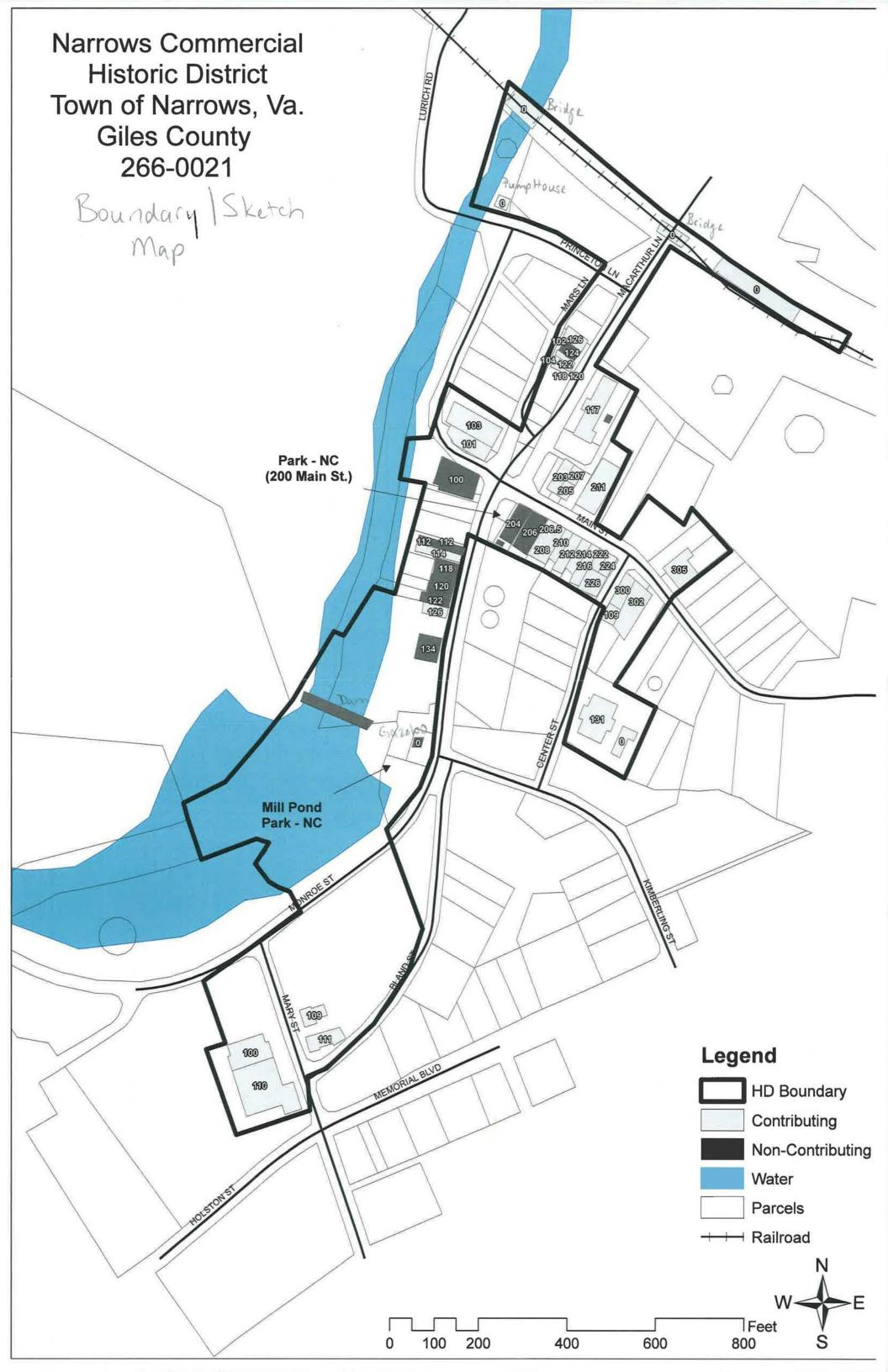
Photo 14 of 14: Narrows High School Home Economics Building/Public Library

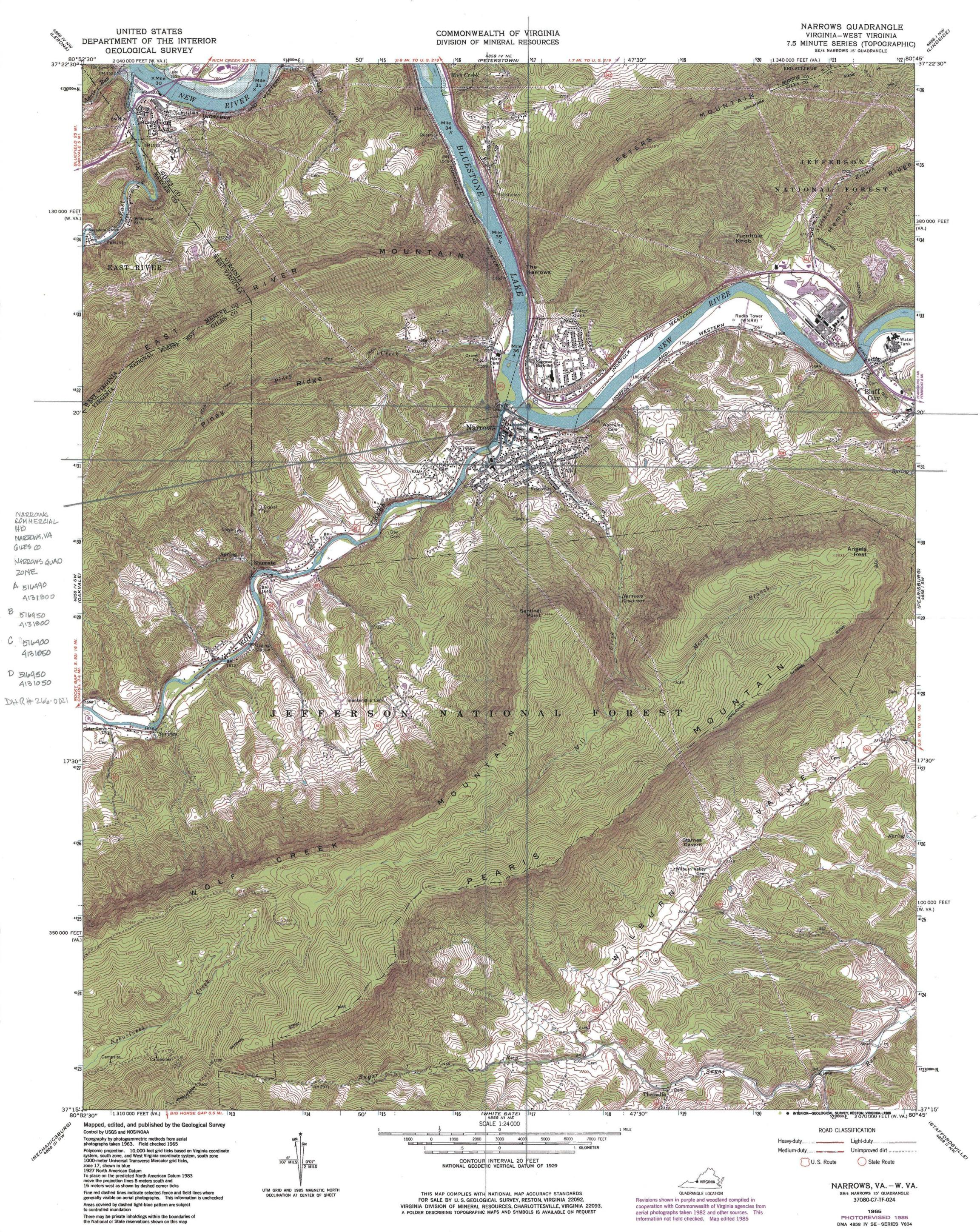
Paperwork Reduction Act Statement: This information is being collected for applications to the National Register of Historic Places to nominate properties for listing or determine eligibility for listing, to list properties, and to amend existing listings. Response to this request is required to obtain a benefit in accordance with the National Historic Preservation Act, as amended (16 U.S.C.460 et seq.).

Estimated Burden Statement: Public reporting burden for this form is estimated to average 100 hours per response including time for reviewing instructions, gathering and maintaining data, and completing and reviewing the form. Direct comments regarding this burden estimate or any aspect of this form to the Office of Planning and Performance Management. U.S. Dept. of the Interior, 1849 C. Street, NW, Washington, DC.

- ¹ The Fiftieth Anniversary History Committee, 1956:1
- ² The Fiftieth Anniversary History Committee, 1956:4
- ³ Friend, 1956: 33
- 4 Friend, 1956: 42
- ⁵ Friend, 1956: 54
- 6 ibid
- ⁷ The Fiftieth Anniversary History Committee, 1956:4
- ⁸ Friend, 1956:40
- 9 Friend, 1956: 35
- ¹⁰ Public Schools, 1984: Item 8, p. 3
- ¹¹ Friend, 1956: 44; The Fiftieth Anniversary History Committee, 1956:24 25
- 12 Friend, 1956:42
- ¹³ The Fiftieth Anniversary History Committee, 1956:23 25



































UNITED STATES DEPARTMENT OF THE INTERIOR NATIONAL PARK SERVICE

NATIONAL REGISTER OF HISTORIC PLACES EVALUATION/RETURN SHEET

REQUESTED ACTION: NOMINATION
PROPERTY Narrows Commercial Historic District NAME:
MULTIPLE NAME:
STATE & COUNTY: VIRGINIA, Giles
DATE RECEIVED: 4/23/14 DATE OF PENDING LIST: 5/20/14 DATE OF 16TH DAY: 6/04/14 DATE OF 45TH DAY: 6/09/14 DATE OF WEEKLY LIST:
REFERENCE NUMBER: 14000301
REASONS FOR REVIEW:
APPEAL: N DATA PROBLEM: N LANDSCAPE: N LESS THAN 50 YEARS: N OTHER: N PDIL: N PERIOD: N PROGRAM UNAPPROVED: N REQUEST: Y SAMPLE: N SLR DRAFT: N NATIONAL: N
COMMENT WAIVER: N
ACCEPT RETURN REJECT 6/4/2014 DATE
ABSTRACT/SUMMARY COMMENTS:
RECOM./CRITERIA Accept A&C
REVIEWER Patrick Andrus DISCIPLINE Historian
TELEPHONE DATE 6/4/2014
DOCUMENTATION see attached comments Y/N see attached SLR Y/N
If a nomination is returned to the nominating authority, the nomination is no longer under consideration by the NPS.



Norfolk Southern Corporation Real Estate 1200 Peachtree Street, NE - Suite 1200 Atlanta, Georgia 30309

Patti G. Carroll Assistant Vice President (404) 962-5636

February 12, 2013

State Historic Preservation Officer Department of Historic Resources 2801 Kensington Avenue Richmond, Virginia 23221 Attn: Marc Christian Wagner

RE: Narrows Commercial Historic District, Giles County, Virginia

Dear Mr. Wagner:

We are in receipt of your letter dated January 16, 2013 regarding the proposed historical designation of the Narrows Commercial Historic District, Giles County, Virginia. Norfolk Southern Railway Company ("NSRC") certifies that it is the sole owner of several parcels of property located within the Narrow Springs Commercial District. NSRC hereby objects to the National Register nomination for this property. The property is located adjacent to the Norfolk Southern Railway Company Rail Line which is an important corridor for NSRC. As such, NSRC must avoid any historical designation that may have the potential to increase NSRC's administrative expense in the event it uses public funds to upgrade the rail lines or other railroad property.

Please let this letter serve as NSRC's official objection to the nomination of the above referenced property to the National Register of Historic Places.

Sincerely,

Norfolk Southern Railway Company,

Dy Curroll

Sworn to and before me this

12 day of February, 2013

Notary Public

my commission expires





COMMONWEALTH of VIRGINIA

Department of Historic Resources

Douglas W. Domenech Secretary of Natural Resources 2801 Kensington Avenue, Richmond, Virginia 23221

Kathleen S. Kilpatrick

Tel: (804) 367-2323 Fax: (804) 367-2391 TDD: (804) 367-2386 www.dhr.virginia.gov

February 15, 2013

Dallan C. Wordekemper, CCIM Federal Preservation Officer, Real Estate Specialist United States Postal Service 475 L'Enfant Plaza, SW Suite 6670 Washington, DC 20260-1862

RE: Christiansburg Downtown Historic District, Montgomery County; Glade Spring Commercial Historic District, Washington County; and Narrows Commercial Historic District, Giles County, Virginia.

Dear Mr. Wordekemper:

We are pleased to inform you that the above referenced resources will be considered for nomination to the National Register of Historic Places at our March 21, 2013 Board Meeting in Charlottesville, VA.

There is reference of postal use in the Christiansburg Downtown Historic District, ; Glade Spring Commercial Historic District, and Narrows Commercial Historic District nominations.

We want to let you know about the nominations for your future planning purposes. We have notified all property owners by letter, and by newspaper legal notices. The processing of all nominations has followed the state regulations, which invites all owners and adjacent owners to a public information session. We provide comments from these meetings to the State Historic Preservation Officer.

The National Register is the Federal Government's official list of historic properties worthy of preservation. Listing in the National Register provides recognition and assists in preserving our Nation's heritage.

Enclosed is a copy of the **notice** that was distributed to all owners in each district by first class mail. Also included are maps that delineate the boundary of the districts.

Listing in the National Register provides the following benefits to Federally-owned historic properties:

- Consideration in the planning for federally assisted projects. Section 106 of the National Historic Preservation
 Act of 1966 provides that the Advisory Council on Historic Preservation be given an opportunity to comment
 on projects affecting such properties.
- Consideration of historic values in the decision to issue a surface coal mining permit where coal is located, in accordance with the Surface Mining and Control Act of 1977.

For more information about Virginia's Register Program you can visit the web site: http://www.dhr.state.va.us/registers/register.htm.

Administrative Services 10 Courthouse Ave. Petersburg, VA 23803 Tel: (804) 862-6416 Fax: (804) 862-6196 Capital Region Office 2801 Kensington Avenue Richmond, VA 23221 Tel: (804) 367-2323 Fax: (804) 367-2391

Tidewater Region Office 14415 Old Courthouse Way 2nd Floor Newport News, VA 23608 Tel: (757) 886-2807 Fax: (757) 886-2808 Western Region Office 962 Kime Lane Salem, VA 24153 Tel: (540) 387-5396 Fax: (540) 387-5446 Northern Region Office 5357 Main Street P.O. Box 519 Stephens City, VA 22655 Tel: (540) 868-7030 Fax: (540) 868-7033 You may review the pending nominations on the agency web site: http://www.dhr.virginia.gov/registers/boardPage.html.

If you wish to submit comments on the historic district proposal, please send them to Kathleen S. Kilpatrick, Director, State Historic Preservation Office. Please feel free to contact me if you have further questions. I can be reached at 804-482-6099 (email: Marc.Wagner@dhr.virginia.gov).

Sincerely yours,

Marc Christian Wagner Register Program Manager State Historic Preservation Office

Enclosures

Larry "Jay" Williams Eastern District Supervisor

Barbara Hobbs Central District Supervisor

Scott Dunn Western District Supervisor

County of Giles



Paul "Chappy" Baker At-Large Supervisor

Richard McCoy At-Large Supervisor

Board of Supervisors

315 North Main Street Pearisburg, Virginia 24134

March 8, 2013

Mr. Marc Christian Wagner
Director, Resource Information Division
Department of Historic Resources
2801 Kensington Avenue
Richmond, VA 23221

Dear Mr. Wagner:

RE: Narrows Commercial Historic District, Giles County (VDHR#226-0021)

As requested in your letter of February 11th, the Giles County Board of Supervisors has reviewed and considered the draft nomination for a Commercial Historic District in the Town of Narrows in Giles County. At their meeting on February 21st, they voted to request that two properties be excluded from this designation. The proposed area for this historic district includes properties that are owned by the Giles County Industrial Development Authority and Giles County Public Schools.

The building and property located at **211 Main Street** is owned by the Giles County IDA and currently houses the Department of Social Services, Workforce Investment, local RSVP offices, and several small businesses. This property was completely renovated in 1997 to create the facility and then again in 2003 to accommodate the Social Services offices. Any future changes need to be based on the requirements of these occupants and may not be compatible with retaining any perceived historic elements of the property.

The second property that we respectfully request be excluded from the designation is the property fronting on **Monroe Street** that makes up the Narrows High School athletic complex. This includes newly installed (in 2010) bleachers, handicap accessible facilities, concession stands, restrooms, locker and storage facilities on the property, as well as the football field itself. The county and school board see no reason to include this property in a commercial historic designation.

Fax: (540) 921-1846



COMMONWEALTH of VIRGINIA

NAT. REG

NAT. REGISTER OF HISTORIC PLACES NATIONAL PARK SERVICE

RECEIVED 2280

Department of Historic Resources

Molly Joseph Ward Secretary of Natural Resources

2801 Kensington Avenue, Richmond, Virginia 23221

Julie V. Langan Director

Tel: (804) 367-2323 Fax: (804) 367-2391 www.dhr.virginia.gov

April 22, 2014

Mr. Paul Loether
Chief, National Register of Historic Places and National Historic Landmarks Programs
National Park Service 2280
National Register of Historic Places
1201 "I" (Eye) Street, N.W.
Washington D.C. 20005

RE: Narrows Commercial Historic District, Town of Narrows, Giles County, Virginia

Dear Mr. Loether:

The enclosed nomination, referenced above, is being submitted for inclusion in the National Register of Historic Places. The nomination has been considered, and approved, by the State Review Board and the SHPO has recommended it for listing. Any letters of comment or objection have been copied at the end of the nomination material, along with any FPO notification letters.

Should you have any questions, please do not hesitate to contact me. My direct phone line is 804-482-6439.

Sincerely.

Lena Sweeten McDonald National/State Register Historian

Enclosures



Narrows Commercial HD

Andrus, Patrick <patrick andrus@nps.gov>

Wed, May 28, 2014 at 9:30 AM

To: "Mcdonald, Lena (DHR)" < Lena. McDonald@dhr.virginia.gov>

Hi Lena: The Narrows Commercial Historic District list "Federal" under ownership, but we do not have a copy of the notice letter to the Federal agency. There is a Post Office shown at 305 Main Street (Section 7, p. 9). Is this the Federal property, and if so, was notice sent to the Post Office Federal Preservation Officer? Can you send my a copy of the notice letter by email?

Thanks for your assistance.

Patrick

Patrick Andrus, Historian National Register of Historic Places National Park Service (202) 354-2218 patrick andrus@nps.gov