

NEG-# (4			
CROOK'S QUARTERS			
Ft. APACHE			
11/1975			. ya - 2
TREEFUL		The second of th	
(I on sketchmap)			
(, , , , , , , , , , , , , , , , , , ,	NPS Number _	10,14.76	
	Title:	Ofice a Quest	uz
	- Mer	yo Ev, aig	ma
•	Loc. offer	in a quarter	
	los	hing N	
		7	
			77500



NEG# T5A	
O.Q. Southriew	
Ft. APACHE	
11/1975	
TREEFUL	the same of the 101 71
(Zonsketch mgs)	MPS Number 10,14.76  Title: Ft. Opach West District
	Marajo Co, aizma
	Loc. Officen Quesiten
	Sooling North



NPS Num	aber 10.1476	
Title:	Ft. apache West D	interest
	Navajo Co., auguna	
Loc.	Office is Quarter	
<u>.</u>	looking N.	
	1	

(3 on steeld map)

O.Q. PL. APACHE 10/1975 TREEFUL

NEC # 62



PS Num	ber	10.14.70	6
Title:	The.	aprile	Kest. Destor
: 4		/	, aizans
Loc.	Coms	nonding !	officie's
_	Lus	ten le	shing N

TREEFUL (4 on shetch my)

6.0. QUARTERS (SOAL feeded) Ft. APACHE

AII T. 23 J



NEG# TIZA

O.Q.

Ft. APACHE

II/1975

TREEFUL

(6 on sketch map)

# PROPERTY OF THE NATIONAL REGISTER

MPS Number 10.14.76
Title: T.A. agaid That Sudient
Murape Co., August
Loc. Office, Auction



NEG# P12
OFFICERS ROW
FT. APACHE
10/1975
TREEFUL
(#8 on sketchmap)

### PROPERTY OF THE NATIONAL REGISTER

NPS Number 10.14.76
Title: The apack that Keeting
Marge Co, Augus
Loc. Thur, Thur
Loc. Thur, Thur



DEG HT 15A

O.Q.

Ft. A PACHE

11/1975

TREEFUL

(10 on sketch map)

### PROPERTY OF THE UATIONAL REGISTER

MPS Nymber 10.14.76

Title: The apara Co., August
Loc. Office of Markers

Co. Office of Mar



NPS Number	14.76 Poch 1	lest D	estuit	
NPS Number	nary	Ouzona		
		in the second		
PROPE	RTY OF T	HE NATIO	NAL REGIS	TER.
	MA 3. Wal-			

# 12 ON SKETCH NIAP

TREEFUL 5461 11 Ft. Apache

(INFIRMIRY FOR T.R.

A 81 T # 2301



NPS Num	ber	10.1	4.76			_
Title:	The	apr	che	Kent.	Dest	uci
				aug		
Loc.	- 1	meso		lo	hins	
	Soc	th	1		0	, 1

SLEIJI

Et. Apriche

VEG # X21A
COMISSARY
STORES, east side showing celler



NEG# P12
Comissary stores & Guardhouse
Ff. APACHE
10/1975
TREEFUL
(13 & 14 on sketch map)

# RETZIBERTY OF THE NATIONAL REGISTER

TITIE: The Goods Mint. Kintuck Maryo Cr., August Loc. Commissing (X) and Subadhum (R)



Title: Fet. aprile Heit. Destrict

Marso Co., aizona

Loc. Post office, formerly

Adjutant's Office

PROPERTY OF THE NATIONAL REGISTER.

TREEFUL

Ft. APACHE
20/1975

REG# P.13
NEG# P.13
NEG# P.13
NEG# P.13



NEG # TZOA

DOYS DORM, west facade

Ft. APACHE

11/1975

TREEFUL

16 on sketch map

# PROPERTY OF THE NATIONAL REGISTER

PS Number 10.14.76

Warde Co. 1 Migas

Warde Co. 1 Migas

Loc. Borneton

Loc. Borneton

Loc. Dormeton



itle:	Fix.	apri	he The	est.	Destu
oc	na	vsjo	Co.	any	and

TREEFUL TREEFUL (17 onshalanop)

BARRACKS, NORTH FA. BARRACKS, NORTH FA.



	10.19.16	19, 2.0
Title: 7	A apach Hea	tour Desturk
	Nevas Co., C	Kujara
Loc. Z	mashe, look	ing & W
1		

BARRACKS, east side of east wing Ft. Apache Uligis TREEFUL (17 on skotch map)

ALX # DAM

NPS Num	per 10.14.76
Title:	Tit. apoclo Kent Destar
	Navajo Co., augente
Loc	Danocha + Shop,
	looking N
_	

(17 \$ 18 on sheated map)

FF. APACKS & SHOP PARRACKS & SHOP PARRACKS & SHOP



NEG# T8A
GIRLS DORM (EAST FACADE)
Ft. A PACHE
11/1975
TREEFUL
(23 on sketch map)

# PROPERTY OF THE NATIONAL REGISTER

PS Number 10.1476

1210: The apade that Aratural

Marge Co. Myone

Oc. Dark Darmedy



NEG # 18
CAVALRY STABLES
Ft. APACHE
10/1975
TREEFUL
(24 on sketch map)

PROPERTY OF THE NATIONAL REGISTER

Wes Number 10.14.76
The Goods Hink, Durkunk
Title: The Goods Hink, Durkunk




NPS Nun	nber 10.14.76
Title:	F.f. aprile Heat. Destur
Loc.	Ravajo Co., arijona Cavaly Stable + Lelon South

(25 OW SKETCH WHP)

NEG# X 10 A CANAL RY STABLE FH. A PACHE

5461/11



Pitle: Tt. Apoch Hert. Destrot

Parisi Co., Augens

Loc. Foundation new magazin,

Soling X.W.

PROPERTY OF THE NATIONAL REGISTER

LOOKING NW Et. APACHE 10/1975

NECH GIM

LKEEELOF



NEG.# Q6
MAGAZINE (F.)
F+ APACHE
10/1975
TREEFUL
(26 on sketch map)

# RECESTER OF THE NATIONAL REGISTER

NPS Number 10.14.76

Title: Th. youle for luyers

Norge Co luyers

Loo Majoya Loolung SV




NPS Num	ber	10.14.76	
		apache Hentonie Din	tuit
	n	svojo Co., aujua	
Loc.	_	- Commissioned	
3	04	frain Questing	
	looi	king SE	

## PROPERTY OF THE NATIONAL REGISTER

(27 \$ 28 on sketch map)

TREEFUL

NEG. # G.S NCO QUARTERS PH. Apache 10/1975



NPS Number			tid
	The april.	En, aug	pole
	looking !		usl
			-
	PROPERTY (	OF THE NA	TIONAL P

EGISTER

(#29 on sletch map)

TREEFUL 5261/01

Ft. APA CHE Q.M. CORRAL nec# 6-3



MPS Numoer 10.14.76 Title: Fet. apoch Hext - Destrict Navyo Co, aujons ioc. Lusitamestica Wouldowne, looking

(#30 on skatch map)

ACX # PE

GOARTER MASTER STURES (NEW RATARUB)

FJ. A PACHE

Zrel|11



(32 on sketch map) PROPERTY OF THE MATIONAL REGISTER TITIE: JA aparla that Das

NEG# X5A

(S.E.)

GRANERY

Ft. APACHE

11/1975

TREEFUL



NPS Number 10.14.76 Title: Tt good Kert District Navajo Co., Oujma Stone Lucy



Mrs Number 10.14.76 Title: Ft. Opsile Hest Destreet - Nevejo lo, Ouzma - Fresel view, Cooking NNW



NEG # 5-5 LIME KILW (NORTH SIDE OF EAST FORK) Ft. A PACHE 11/1375 TREEFUL (D on sketch map)



NPS Number 10.14.76

Title: Ft. Apach Next. Sextent

Mavajo Co., Arizona

Loc. Pictograph, looking N

### PROPERTY OF THE NATIONAL REGISTER

(E OU SKETCH MAP)

TREEFUL

Ft. A packe

NEG # 58
PETROCLYPH (PORTH SIDE E. FORK)



MPS Number 10.14.76 11110 Fet. apach Kest. Destiet Navajo Co., aizms Los. Prehittone ruins on Ridge across River , looking N



NPS Number 10.14.76 TIEZO: Tet apache Hest Distint Margo Co, aujona Loc. Prehistour ruin, looking



NPS Number 10.14.76 Title: Ft. aprile Hest. Autot nsvajo la acigona Loc. Machinery Foundation, looking W SW



NPS Number 10.14.76 Title: Fot apach Hest Distint Mavajo Co., acisona



ONLIED STATES DEPARTMENT OF THE INTEL OR FOR NPS USE ONLY 1976 NATIONAL PARK SERVICE NATIONAL REGISTER OF HISTORIC PLACES RECEIVED PROPERTY PHOTOGRAPH FORM **ACT 1 4 1976** DATE ENTERED SEE INSTRUCTIONS IN HOW TO COMPLETE NATIONAL REGISTER FORMS TYPE ALL ENTRIES -- ENCLOSE WITH PHOTOGRAPH NAME Fort Apache District HISTORIC AND/OR COMMON LOCATION Theodore Roosevelt School Reserve Fort Apache Indian Reservation COUNTY CITY, TOWN STATE Navajo Arizona PHOTO REFERENCE Arizona State Parks **PHOTO CREDIT** March 1973 DATE OF PHOTO **NEGATIVE FILED AT** Arizona State Parks **IDENTIFICATION** DESCRIBE VIEW, DIRECTION, ETC. IF DISTRICT, GIVE BUILDING NAME & STREET HP1 PHOTO NO.

Officers Quarters No. 1 on map Looking NW



(Rev. 10-74) UNITED STATES DEPARTMENT OF THE REGION NATIONAL PARK SERVICE

### NATIONAL REGISTER OF HISTORIC PLACES PROPERTY PHOTOGRAPH FORM

MAR 2 1976 RECEIVED

DATE OF PHOTO

FOR NPS USE ONLY

OCT 14 1410 DATE ENTERED

SEE INSTRUCTIONS IN HOW TO COMPLETE NATIONAL REGISTER FORMS TYPE ALL ENTRIES -- ENCLOSE WITH PHOTOGRAPH

#### **NAME**

HISTORIC Fort Apache District

AND/OR COMMON

CITY, TOWN

**PHOTO REFERENCE** 

**LOCATION** 

PHOTO CREDIT

Theodore Roosevelt School Reserve Fort Apache Indian Reservation \_VICINITY OF

COUNTY Navajo

NEGATIVE FILED AT National Archives

STATE

**IDENTIFICATION** DESCRIBE VIEW, DIRECTION, ETC. IF DISTRICT, GIVE BUILDING NAME & STREET Commanding Officer's Quarters No. 4 on map

c. 1891

PHOTO NO. HP 2

Arizon

Looking north

Ouartermaster General



Mrs Fluly

Nelson H UTAF (nutitary attaché )

Constrained Canain attacks; Country attacks?

Quarters and Junely of R2U UTarriby - Aug. 1890


NPS Number 10.14.76 Title: Ft. aparle Hertoni Destino Navijo Es., arizona Officers' Luston looking X NW



NPS Number 10.14.76 Title: Fit. apach Test. Sisturt Navajo Co., augus - ffices Row Loc



Title: Tot apach Hit. District Navajo Co., Orizona Parade Ground & Offices Row, looking W



No. 10-301a 10-74) UNITED STATES DEPARTMENT OF THE INTERIOR FOR NPS USE ONLY NATIONAL PARK SERVICE 1976 RECEIVED NATIONAL REGISTER OF HISTORIC PLACES PROPERTY PHOTOGRAPH FORM OGT 14 1976 DATE ENTERED SEE INSTRUCTIONS IN HOW TO COMPLETE NATIONAL REGISTER FORMS TYPE ALL ENTRIES -- ENCLOSE WITH PHOTOGRAPH NAME Fort Apache District HISTORIC AND/OR COMMON Theodore Roosevelt School Reserve LOCATION Fort Apache Indian Reservation COUNTY CITY, TOWN Arizona Navajo PHOTO REFERENCE c. 1903 Arizona Historical Society **DATE OF PHOTO** PHOTO CREDIT NEGATIVE FILED AT Arizona Historical Society IDENTIFICATION HP PHOTO NO. DESCRIBE VIEW, DIRECTION, ETC. IF DISTRICT, GIVE BUILDING NAME & STREET Parade Ground

Looking WSW toward hospital



No. 10-301a 10-741 UNITED STATES DEPARTMENT OF THE INTERIOR EOR NES USE ONLY NATIONAL PARK SERVICE MAR 2 1976 NATIONAL REGISTER OF HISTORIC PLACES PROPERTY PHOTOGRAPH FORM OCT 1 4 1976 DATE ENTERED SEE INSTRUCTIONS IN HOW TO COMPLETE NATIONAL REGISTER FORMS TYPE ALL ENTRIES -- ENCLOSE WITH PHOTOGRAPH: NAME Fort Apache District HISTORIC AND/OR COMMON Theodore Roosevelt School Reserve LOCATION Fort Apache Indian Reservation CITY, TOWN COUNTY STATE Arizona Navajo PHOTO REFERENCE Arizona Historical Society c. 1920 PHOTO CREDIT DATE OF PHOTO Arizona Historical Society **NEGATIVE FILED AT** 


## **IDENTIFICATION**

PHOTO NO.

HP 7

DESCRIBE VIEW, DIRECTION, ETC. IF DISTRICT, GIVE BUILDING NAME & STREET Adjutant's Office

No. 15 on map Looking NW



FOR NPS USE ONLY NATIONAL PARK SERVICE 1976 MAR 2 RECEIVED NATIONAL REGISTER OF HISTORIC PLACES PROPERTY PHOTOGRAPH FORM OCT 1 4 1976 DATE ENTERED SEE INSTRUCTIONS IN HOW TO COMPLETE NATIONAL REGISTER FORMS TYPE ALL ENTRIES -- ENCLOSE WITH PHOTOGRAPH NAME HISTORIC Fort Apache District AND/OR COMMON Theodore Roosevelt School Reserve **LOCATION** Fort Apache Indian Reservation CITY, TOWN Arizona Navajo **PHOTO REFERENCE** University of Arizona Special PHOTO CREDIT DATE OF PHOTO. March 1887 Collections University of Az Sp. Collections **IDENTIFICATION** PHOTO NO. HP 8 DESCRIBE VIEW, DIRECTION, ETC. IF DISTRICT, GIVE BUILDING NAME & STREET Troop A 10th Cavalry

Looking NW toward

Officers Row



NPS Num	ber	10.14	76	
Title:	Tht.	apache	Hest. D	inter
	Na	vajo lo	looking	b-
_				





NPS Num	per	10.14.7	6		
Title:	Fit.	assch	Hest.	Dis	tist
	_	•	, au		
Loc.	-		looke	_	
			1		



UNITED STATES DEPARTMENT OF THE STERIOR FOR NPS USE ONLY NATIONAL PARK SERVICE MAR 2 1976 RECEIVED NATIONAL REGISTER OF HISTORIC PLACES PROPERTY PHOTOGRAPH FORM OCT 1 4 1976 DATE ENTERED SEE INSTRUCTIONS IN HOW TO COMPLETE NATIONAL REGISTER FORMS TYPE ALL ENTRIES -- ENCLOSE WITH PHOTOGRAPH NAME Fort Apache District HISTORIC AND/OR COMMON Theodore Roosevelt School Reserve LOCATION Fort Apache Indian Reservation STATE Arizona COUNTY Navajo CITY, TOWN PHOTO REFERENCE DATE OF PHOTO c. 1895 Ouartermaster General **PHOTO CREDIT NEGATIVE FILED AT** National Archives **IDENTIFICATION РНОТО NO. HP 11** DESCRIBE VIEW, DIRECTION, ETC. IF DISTRICT, GIVE BUILDING NAME & STREET Quartermaster's Corral No. 29 on mpa

Looking NW





C.1910-1920

UNITED STATES DEPARTMENT OF THE INTER NATIONAL PARK SERVICE NATIONAL REGISTER OF HISTORIC PLACES PROPERTY PHOTOGRAPH FORM **NAME** HISTORIC

RECEIVED OCT 14 1976 DATE ENTERED

1976

SEE INSTRUCTIONS IN HOW TO COMPLETE NATIONAL REGISTER FORMS TYPE ALL ENTRIES -- ENCLOSE WITH PHOTOGRAPH

Fort Apache District

AND/OR COMMON

LOCATION

Theodore Roosevelt School Reserve

Fort Apache Indian Reservationny **PHOTO REFERENCE** 

Navajo

DATE OF PHOTO

FOR NPS USE ONLY

MAR 2

STATE

c. 1910

Arizona Historical Society NEGATIVE FILED AT

Arizona Historical Society

CITY, TOWN


**PHOTO CREDIT** 

**IDENTIFICATION** 

DESCRIBE VIEW, DIRECTION, ETC. IF DISTRICT, GIVE BUILDING NAME & STREET Overview Looking NW to NE

PHOTO NO. HP 12

Arizona



FORT APACHE, ARIZ. TER. - 1879.

FOR NPS USE ONLY NATIONAL PARK SERVICE MAR 2 1976 RECEIVED NATIONAL REGISTER OF HISTORIC PLACES PROPERTY PHOTOGRAPH FORM OCT 1 4 1976 DATE ENTERED SEE INSTRUCTIONS IN HOW TO COMPLETE NATIONAL REGISTER FORMS TYPE ALL ENTRIES -- ENCLOSE WITH PHOTOGRAPH NAME HISTORIC Fort Apache District AND/OR COMMON **LOCATION** Theodore Roosevelt School Reserve Fort Apache Indian Reservation COUNTY CITY, TOWN STATE Navajo Arizon **PHOTO REFERENCE PHOTO CREDIT** Arizona Historical Society DATE OF PHOTO 1879 **NEGATIVE FILED AT** Arizona Historical Society **IDENTIFICATION** рното по НР13 DESCRIBE VIEW, DIRECTION, ETC. IF DISTRICT, GIVE BUILDING NAME & STREET

Overview

Looking north