

FORM 10-301 A

#### UNITED STATES DEPARTMENT OF THE INTERIOR NATIONAL PARK SERVICE

### NATIONAL REGISTER OF HISTORIC PLACES PROPERTY PHOTOGRAPH FORM

(Type all entries - attach to or enclose with photograph)

1. NAME		
COMMON	AND/OR HISTORIC	NUMERIC CODE (Assigned by NPS)
St. John the Baptist Church	10111911	APR 1 4 1975
2. LOCATION		Vλ
STATE	COUNTY	TOWN
Kansas	Mitchell CENTER	Beloit
STREET AND NUMBER	C7 RD 1975	
701 East Court Street	IANZ WAL	-9
3. PHOTO REFERENCE	ATIOTER	N
PHOTO CREDIT	DATE NATION TEN	NEGATIVE FILED AT
Struble, Beloit and	N. K.	Historic Sites Survey, Kansa
Lincoln Studios	Oct. 10, 1974	State Historical Society
4. IDENTIFICATION		

DESCRIBE VIEW, DIRECTION, ETC.

View of the south front of the John the Baptist Church showing the arched center entrance with the gran willars of three colors and the towers rising 90 feet above the sidewalk.

# PROPERTY OF THE NATIONAL REGISTER

#1025



FORM 10-301 A (6/72)

### UNITED STATES DEPARTMENT OF THE INTERIOR NATIONAL PARK SERVICE

### NATIONAL REGISTER OF HISTORIC PLACES PROPERTY PHOTOGRAPH FORM

(Type all entries - attach to or enclose with photograph)

1. NAME		
St. John the Baptist Church	AND/OR HISTORIC	NUMERIC CODE (Assigned by NPS)  APR 1 4 1975
Sc. John the Baptist Church	61113	917
2. LOCATION		
STATE /	COUNTY	TOWN
Kansas	Mitchell WE	Beloit
STREET AND NUMBER	E- REUL	1975
701 East Court Street	140.	al.
3. PHOTO REFERENCE	1-1 3h	ONVER
PHOTO CREDIT	DATE STATE	HISTORIC SITES SURVEY, Kansa
Struble, Beloit and	RE	Historic Sites Survey, Kansa
Lincoln Studios	Oct. 10, 1974	State Historical Society
4. IDENTIFICATION		
	The second of th	

DESCRIBE VIEW, DIRECTION, ETC.

Interior view of St. John the Baptist Church looking north from the front of the center aisle, affording a closer look at the fresco altar and the frescoes depicting the life of St. John the Baptist.

#295

PROPERTY OF THE NATIONAL REGISTER



FORM 10-301 A

#### UNITED STATES DEPARTMENT OF THE INTERIOR NATIONAL PARK SERVICE

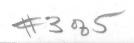
### PROPERTY PHOTOGRAPH FORM

(Type all entries - attach to or enclose with photograph)


1. NAME		
COMMON	AND/OR HISTORIC	NUMERIC CODE (Assigned by NPS)
St. John the Baptist Church	12/19/1/2	APR 1 4 1975
2. LOCATION		
STATE	COUNTY	TOWN
Kansas	Mitchell CENT	Beloit
STREET AND NUMBER	RE 1973	
	3.7	50
701 East Court Street	IAM MAL	[3]
3. PHOTO REFERENCE	ATTISTER	A
PHOTO CREDIT	DATE	NEGATIVE FILED AT
Struble, Beloit and		Historic Sites Survey, Kansas
Lincoln Studios	Oct. 10, 1974	State Historical Society
4. IDENTIFICATION		:

DESCRIBE VIEW, DIRECTION, ETC.

Interior view of St. John the Baptist Church looking north. View taken from the right side of the choir loft, showing the Vermont granite columns, the main altar of Carrara marble, one of the large stained glass windows and some of the frescoes.



PROPERTY OF THE NATIONAL REGISTER



FORM 10-301 A (6/72)

#### UNITED STATES DEPARTMENT OF THE INTERIOR NATIONAL PARK SERVICE

# NATIONAL REGISTER OF HISTORIC PLACES PROPERTY PHOTOGRAPH FORM


(Type all entries - attach to or enclose with photograph)

1. NAME		
СОММОИ	AND/OR HISTORIC	NUMERIC CODE (Assigned by NPS)
St. John the Baptist Church	119	APR 1 4 1975
2. LOCATION	(ii)	- 315
STATE	COUNTY	TOWN
Kansas	Mitchell	Beloit
STREET AND NUMBER	RECEIVE	1915
701 East Court Street	10-	
3. PHOTO REFERENCE	IAM	101/2R
PHOTO CREDIT	DATE	Photo Archives, Kansas
Unknown	c. 1907	State Historical Society
4. IDENTIFICATION		
DESCRIPE VIEW DIDECTION THE		

Copy of a postcard view which shows St. John the Baptist Church from the southwest.

#4035

PROPERTY OF THE NATIONAL REGISTER



FORM 10-301 A (6/72)

### UNITED STATES DEPARTMENT OF THE INTERIOR NATIONAL PARK SERVICE

## PROPERTY PHOTOGRAPH FORM

(Type all entries - attach to or enclose with photograph)

1. NAME		
COMMON	AND/OR HISTORIC	NUMERIC CODE (Assigned by NPS)
		APR 1
St. John the Baptist Church	191	APR 1 4 1975
2. LOCATION		
STATE	COUNTY	DOMN
Kansas	Mitchell	Beloit
STREET AND NUMBER	RECEI	1915
701 East Court Street	424	N -9
3. PHOTO REFERENCE	JA.	ONER
PHOTO CREDIT	DATE	NEGATIVE FILED AT
Struble, Beloit and	RE	Historic Sites Survey, Kansa
Lincoln Studios	Oct. 10, 1974	State Historical Society
4. IDENTIFICATION		/

DESCRIBE VIEW, DIRECTION, ETC.

View of St. John the Baptist Church from the southwest showing the flying buttresses, clerestory, towers, stained glass windows and the extension of the transept.

PROPIRTY OF THE NATIONAL REGISTER

#305