


> UNITED STATES DEPARTMENT OF THE INTERIOR NATIONAL PARK SERVICE

# NATIONAL REGISTER OF HISTORIC PLACES PROPERTY PHOTOGRAPH FORM




SEE INSTRUCTIONS IN HOW TO COMPLETE NATIONAL REGISTER FORMS TYPE ALL ENTRIES -- IENCLOSE WITH PHOTOGRAPH

1	NAME				
+	HISTORIC	William ("Lord") Mor	ton House		
	AND/OR COMMO	<sup>N</sup> Same			
2	LOCATIO	DN			
	CITY, TOWN		VICINITY OF	соилту Fayette	state Kentucky
3	РНОТО В	REFERENCE		+	
	PHOTO CREDIT	Richard S. DeCamp		DATE OF PH	December 27, 1974
	NEGATIVE FILED	Lexington-Fayette C	o. Historic	Commission, 187	Market St., Lexington, Ky.
4	IDENTIF	ICATION			
	DESCRIBE VIEW, I	DIRECTION, ETC. IF DISTRICT, GIVE B	UILDING NAME &	STREET	рното NO. 1
		View of the west (fro	ont) elevatio	n.	




> UNITED STATES DEPARTMENT OF THE INTERIOR NATIONAL PARK SERVICE

# NATIONAL REGISTER OF HISTORIC PLACES PROPERTY PHOTOGRAPH FORM




#### SEE INSTRUCTIONS IN HOW TO COMPLETE NATIONAL REGISTER FORMS TYPE ALL ENTRIES -- IENCLOSE WITH PHOTOGRAPH

.1	NAME				
	HISTORIC	William (''Lord'') Mor	rton House		
	AND/OR COMMON	Same			
2	LOCATIO	N			
	CITY, TOWN		VICINITY OF	county Fayette	state Kentucky
3	PHOTO R	EFERENCE			
	PHOTO CREDIT	Richard S. DeCamp		DATE OF PHOTO	December 27, 1974
	NEGATIVE FILED AT	Lexington-Fayette C Lexington, Kentuck		Commission, 187 M	arket Street
4	IDENTIFI	CATION			
		RECTION, ETC. IF DISTRICT, GIVE BI		т	рното но. 3



> UNITED STATES DEPARTMENT OF THE INTERIOR NATIONAL PARK SERVICE

# NATIONAL REGISTER OF HISTORIC PLACES PROPERTY PHOTOGRAPH FORM



#### SEE INSTRUCTIONS IN HOW TO COMPLETE NATIONAL REGISTER FORMS TYPE ALL ENTRIES -- IENCLOSE WITH PHOTOGRAPH


1 NAME			
HISTORIC William	("Lord") Morton House		
AND/OR COMMON Same			
2 LOCATION			
CITY, TOWN Lexingtor	VICINITY OF	county Fayette	state Kentucky
<b>3 PHOTO RE</b>	FERENCE		
PHOTO CREDIT	Richard S. DeCamp	DATE OF PHOTO	December 27, 1974
NEGATIVE FILED AT	Lexington-Fayette County Histor Lexington, Kentucky	ric Commission, 187	Market Street
4 IDENTIFIC	ATION		
	TION, ETC. IF DISTRICT, GIVE BUILDING NAME & STRE	ET	рното NO. 4

North view, from the north. The wing originally housed the kitchen.



> UNITED STATES DEPARTMENT OF THE INTERIOR NATIONAL PARK SERVICE

# NATIONAL REGISTER OF HISTORIC PLACES PROPERTY PHOTOGRAPH FORM



#### SEE INSTRUCTIONS IN HOW TO COMPLETE NATIONAL REGISTER FORMS TYPE ALL ENTRIES -- ENCLOSE WITH PHOTOGRAPH

1	NAME			
	HISTORIC William (''Lord'') Morton	House		
	and/or common Same	÷		
2	LOCATION			
	сіту, тоwn Lexington	VICINITY OF	county Fayette	state Kentucky
3	<b>PHOTO REFERENCE</b>			
	PHOTO CREDIT Richard S. DeCa	mp	DATE OF PHOTO ]	December 27, 1974
	NEGATIVE FILED AT Lexington-Fay Lexington, H	vette County Historic Kentucky	Commission, 187 M	arket Street
4	IDENTIFICATION			
	describe view, direction, etc. if distric Front (west) entrance, s of stuccoed brick surfac	showing original stone	e steps and railing,	PHOTO NO. 5 deteriorated condition een replaced, but


the paneled double-doors are probably original.

INT: 2983-75



> UNITED STATES DEPARTMENT OF THE INTERIOR NATIONAL PARK SERVICE

# NATIONAL REGISTER OF HISTORIC PLACES PROPERTY PHOTOGRAPH FORM



#### SEE INSTRUCTIONS IN HOW TO COMPLETE NATIONAL REGISTER FORMS TYPE ALL ENTRIES -- ENCLOSE WITH PHOTOGRAPH

1 NAME		
HISTORIC William ("Lord") Morton House		
and/or common Same		
LOCATION		
CITY. TOWNVICINITY Lexington	OF COUNTY Fayette	state Kentucky
PHOTO REFERENCE		
PHOTO CREDIT Richard S. DeCamp	DATE OF PHOTO D	ecember 27, 1974
NEGATIVE FILED AT Lexington-Fayette County Lexington, Kentucky	Historic Commission, 187 M	arket Street
<b>IDENTIFICATION</b>		0

DESCRIBE VIEW, DIRECTION, ETC. IF DISTRICT, GIVE BUILDING NAME & STREET


PHOTO NO. 0

Interior view of mantelpiece in south parlor (probably a mid-Victorian alteration).



> UNITED STATES DEPARTMENT OF THE INTERIOR NATIONAL PARK SERVICE

# NATIONAL REGISTER OF HISTORIC PLACES PROPERTY PHOTOGRAPH FORM



SEE INSTRUCTIONS IN HOW TO COMPLETE NATIONAL REGISTER FORMS TYPE ALL ENTRIES -- ENCLOSE WITH PHOTOGRAPH

1 NAME					
HISTORIC William ("Lord") Morton House					
AND/OR COMMON Same					
2 LOCATION					
CITY, TOWNVICINITY OF Lexington	соилтү Fayette	state Kentucky			
B PHOTO REFERENCE					
PHOTO CREDIT Richard S. DeCamp	<b>ДАТЕ ОГ РНОТО</b>	December 27, 1974			
NEGATIVE FILED AT Lexington-Fayette County Historic Lexington, Kentucky	Commission, 187 Ma	rket Street			
IDENTIFICATION					
DESCRIBE VIEW, DIRECTION, ETC. IF DISTRICT, GIVE BUILDING NAME & STREE	рното NO. 7				
One of the two original gateposts that remain	on west side of hou	se.			